







Project Goals



A family friendly wayfinding system that provides logical and safe connections between key destinations and commercial districts.

- Welcome visitors to Wilsonville
- Help them discover what's here
- Improve navigation from either side of I-5 and across the Willamette River to Charbonneau
- Prioritize wayfinding:
 - Along the safest routes for people walking and biking, and
 - For visitors navigating by car





Process



April-May	June-Aug	Sept-Nov Dec	-March
 Kick-Off Information Gathering Field Review Visual Identity and Mental Mapping Exercise 	Develop Design Concepts & Route Prioritization & Preferred Designs • Open House (6/26/2018) • Online Open House (6/29- 7/17/2018)	Refine Preferred Design & High Priority Routes • Planning Commission (10/10/2018) • City Council work session (11/05/18)	Design Intent Drawings & Final Signage Plan Planning Commission (tonight) City Council work session (3/4/2019) City Council hearing and adoption (3/18/2019)





Soft, Flowing, Connected



Kiosk

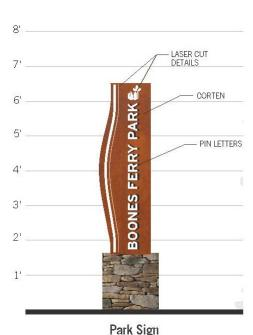








Soft, Flowing, Connected



The Park Sign is intended to identify park names, especially where available sign placement space is limited.



Large Park or City Building Sign

The Large Park Sign is intended to identify park names, especially at highly visible locations such as intersections and park entrances. This sign is intended to replace existing park signs as they are phased out.





Soft, Flowing, Connected



Welcome Sign

The Welcome Sign is intended to be located along major corridors where they cross the City boundary.


Page 5 of 14







Soft, Flowing, Connected



Vehicular Sign

The Vehicular Sign is intended to guide motorists to level 1-2 destinations. These signs are single sided, oriented toward the flow of oricoming traffic.

Page 6. of 14 Planning Commission Meeting - Feb. 13, 2019 flow of oricoming traffic.

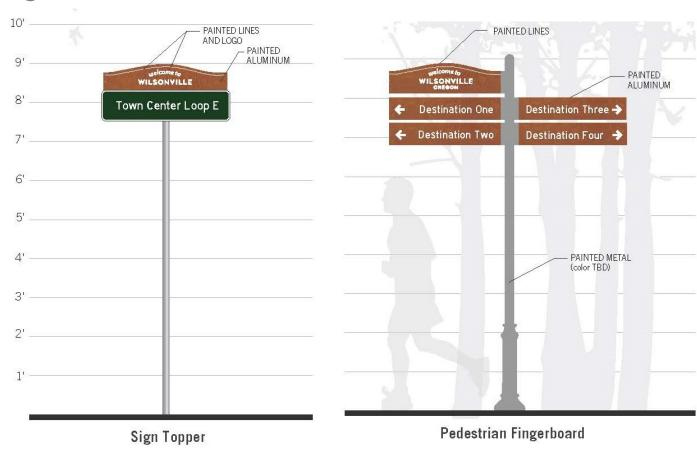


Citywide Signage & Wayfinding Plan





Soft, Flowing, Connected



The Sign Topper is intended to attach to existing street signs, focusing on locations at or near the City limits of Wilsonville.

Page 7 of 14









Soft, Flowing, Connected





Wayfinding Destinations



Destination Name	Abbreviation	Destination Level
Argyle Square	Argyle Square	1
Town Center	Town Center	1
Old Town	Old Town	1
Oregon Institute of Technology	Oregon Tech	1
Clackamas Community College	Clackamas CC	1
City Hall	City Hall	1
SMART Central at Wilsonville Station	Transit Center	1
Charbonneau	Charbonneau	1
Villebois	Villebois	1
Coffee Creek District	Coffee Crk Dist	1
Frog Pond District	Frog Pond	1
Willamette River Water Treatment Plant Park	Arrowhead Park	2
Boones Ferry Park	Boones Fry Pk	2
Graham Oaks Nature Park	Graham Oaks Pk	2
Memorial Park	Memorial Park Blanning Com	nmission Meeting Feb. 13, 2019
Town Center Park		wide Signage & Wayfinding Plan



Wayfinding Destinations

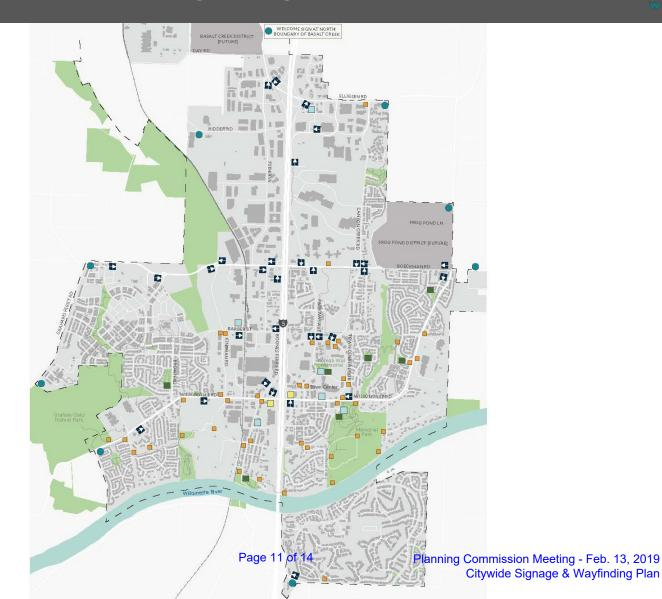


Oregon Korean War Memorial	War Memorial	3
Ice Age Tonquin Trail	Tonquin Trail	3
Wilsonville Waterfront Trail	Waterfront Trail	3
French Prairie Road Trail	French Pr Trail	3
Memorial Park City Trail	Memorial Pk Trails	3
Villebois Piazza	Piazza	3
Wilsonville Community Center	Comm Center	3
95th Avenue	95th Ave	3
Library	Library	3
Police Station	Police Station	3
Post Office	Post Office	3
Wilsonville High / Boeckman Creek Primary School	Wilsonville H.S. / Boeckman Ck P.S	3
Inza R Wood Middle / Boones Ferry Primary School	Wood M.S. / Boones Ferry P.S	3
Lowrie Primary School	Lowrie P.S.	3
Meridian Creek Middle School	Meridian Ck M.S	3



Wayfinding Sign Placement









Wayfinding Costs



	Individual Sign Cost
Kiosk	\$12,000
Pedestrian Fingerboard Sign (with decorative pole)	\$5,000
Small Park Sign	\$9,000
Large Park Sign	\$31,000
Sign Topper	\$400
Welcome Sign	\$31,000
Vehicular Sign	\$9,000
Gateway Sign	\$33,000
I-5 Gateway Sign	\$90,000

Table 8. Individual Sign Costs. Note: Costs are based on 2019 dollars and include fabrication and installation. Costs for projects in the future should be adjusted for inflation.

	CE100 10
	Phase One
1. All Kiosks (Reccomended Demonstration Project)	\$72,000
2. I-5 Gateway Signs (Renovation Project)	\$90,000
3. Wilsonville Road	\$177,000
4. Boones Ferry Road	\$70,000
5. Parkway Ave, from Elligsen Road to Town Center Loop	\$54,000
	Phase Two
6. Boeckman Road	\$130,000
7. Town Center Loop	\$40,000
8. Barber Street	\$19,000
9. Kinsman Road	\$5,000
	Phase Three
10. Grahams Ferry Road	\$62,000
11. 95th Ave	\$9,000
12. Canyon Creek Road	\$45,000
13. Elligsen Road	\$85,000
14. Tonquin Trail	20,000
15. Memorial Park and adjacent neighborhood	\$40,000
16. Frog Pond District	\$31,000
17. Ridder Road	\$31,000
18. Charbonneau	\$45,000
19. All Park Signs (7 or as needed)	\$85,000

Page 12 of 14

Planning, Commission Meeting - Feb. 13, 2019 Citywide Signage & Wayfinding Plan





Next Steps



- City Council Work Session March 4, 2019
- City Council Public Hearing March 18, 2019
- Demonstration Project Summer 2019
- Implement the Plan over time and as opportunities arise





Q&A



Chris Neamtzu

Community Development
Director
City of Wilsonville
neamtzu@ci.wilsonville.or.us

Mary Stewart

Project Manager
Alta Planning + Design

marystewart@altaplanning.com



Project website:

https://ci.wilsonville.or.us/planning/page/citywide-signage-and-wayfinding-plan

Citywide Signage & Wayfinding Plan

