## PLANNING COMMISSION JUNE 9, 2021



## AGENDA - 6/9/2021

- 1. Location and Investment Level Overview
- 2. Location and Investment Level Recommendations and Discussion
- 3. Draft Plan Preliminary Feedback

## PROJECT SCHEDULE

	FALL 2020			SPRING 2021		SUMMER 2021		FALL 2021
PRELIMINARY STREETSCAPE CONCEPTS FORUM #1 PLANNING COMMISSION		REFINED CONCEPTS  FORUM #2	PREFERRED CONCEPT  PLANNING COMMISSION AND CITY COUNCIL		PLANNING COMMISSION AND CITY COUNCIL REVIEW OF LOCATIONS & INVESTMENT LEVELS  DRAFT PLAN		FINAL PLAN AND ADOPTION  PLANNING COMMISSION AND CITY COUNCIL	

# **RECOMMENDED LOCATIONS / INVESTMENT**

Location IN.3 - Park Place Redesign (Framework) (Town Center Park to Courtside Drive) Signature Design

Location IN.4 - Park Place Extension (Framework) (Courtside Drive to Wilsonville Road) Signature Design

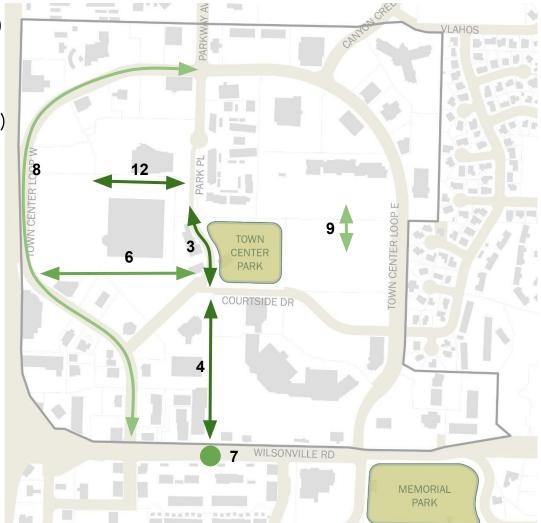
Location IN.6 - Courtside Drive Ext. (Framework) (Park Place East to Town Center Loop West) Enhanced Design

Location IN.7 - Intersection of Wilsonville Road and Park Place Enhanced Design

Location IN.8 - Town Center Loop West Standard Design

Location IN.9 - Local Road Network Standard Design (each location could vary)

Location IN.12 - Promenade (Framework) Signature Design



# DEGREES OF INVESTMENT AND CHANGE

## STANDARD DESIGN

- Uses mostly existing Public Works standards and details
- Some products unique to Town Center
- Basic curb extensions and crosswalks

## ENHANCED DESIGN

- Mostly Standards sidewalk and crosswalk design
- Enhanced treatment in furnishing zone and curb extensions (seating, stormwater, art)
- Uses custom off-the-shelf products

## SIGNATURE DESIGN

- Custom sidewalk and crosswalk
- Signature seating, light fixtures, bike racks, tree grates, and other elements used extensively
- Curb extensions used to provide pedestrian amenity space, stormwater areas, and traffic calming

# EXAMPLES OF INVESTMENT LEVEL

#### STANDARD DESIGN

#### ENHANCED DESIGN

#### SIGNATURE DESIGN



Northwest Crossing - Bend, OR



Slabtown District - Portland, OR



Cascade Ave (Hwy 20) - Sisters, OR



North Mississippi - Portland, OR



Main Street - Grand Junction, CO

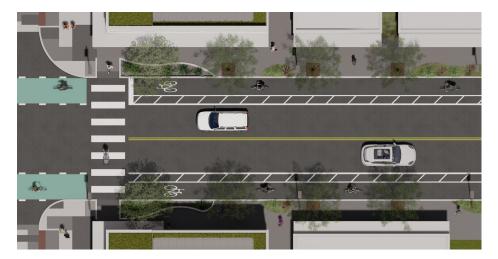


WInslow Way - Bainbridge Island, WA

# DEGREES OF INVESTMENT AND CHANGE

Examples from the draft Streetscape Design Plan

#### STANDARD DESIGN - Local Streets



- Based on City standards
- Overall safety improvements
- Minor embellishments


#### SIGNATURE DESIGN - Park Place Extension



- Numerous custom/unique features
- Higher investment level
- Built-in seating emphasizes gathering

## SIDEWALK DESIGN

**DESIGN ELEMENTS** 



Basic scoring pattern and broom finish

\*Larger image is a rendering from the draft Plan





Special surface (concrete stamp, pavers, etc.) in the furnishing zone SIGNATURE



Custom concrete color and scoring pattern creates a unique geometry

\*Larger image is a rendering from the draft Plan

## **BENCH AND SEATING**



Landscape Forms Generation 50 bench



Streetlife Rough&Ready Tree Isles Bench (configurable as a standardized design/size)



Streetlife Rough&Ready Tree Isles Bench (fully customizable shape, size, and integration with planter)

\*Larger image is a rendering from the draft Plan

## STREET TREES

Planting information is under review and will be further aligned with Urban Forestry Management Plan recommendations

#### **DESIGN ELEMENTS**

#### PRIMARY STREET TREE



Primary tree selection pending Urban Forestry Management Plan guidance

\*Image is a rendering from the draft Plan





Accent tree selection pending Urban Forestry Management Plan guidance and determination of use in Standard, Enhanced, and Signature locations

\*Image is a rendering from the draft Plan


#### STORMWATER PLANTINGS



Stormwater planting species pending Urban Forestry Management Plan guidance, and will reference City stormwater standards

\*Image is a rendering from the draft Plan

## STREET DESIGN ELEMENTS



Iron Age Design Spin model tree grate for use in Signature locations

NATURAL STONE



Natural stone placed in planters and stormwater areas, and can also be used as bollards, seating, and accent in sidewalk furnishing areas

\*Smaller image is a rendering from the draft Plan

ADA TACTILE PAD



Neenah Foundry Quick Connect cast iron tactile pad for Signature locations

ADA Solutions Cast-in-Place Tactile Panel in black for Standard/Enhanced

# **EXAMPLE: SIGNATURE STREET DESIGN**

Park Avenue Extension draft design - showing most Signature elements



#### **1. CURB EXTENSION** Seating and landscape area

•

#### 2. SIDEWALK PATTERN

- Used in "main street" areas ٠
- Traffic calming function Marks busy activity/retail cores ٠

#### 3. CUSTOM SEATING / PLANTING

- Integrated seating and planting area ٠
- Stormwater catchment curb extension ٠

#### 4. BIKE FACILITIES

- Shared-lane marking •
- Street traffic calming •

# **RECOMMENDED LOCATIONS / INVESTMENT**

Location IN.3 - Park Place Redesign (Framework) (Town Center Park to Courtside Drive) Signature Design

Location IN.4 - Park Place Extension (Framework) (Courtside Drive to Wilsonville Road) Signature Design


Location IN.6 - Courtside Drive Ext. (Framework) (Park Place East to Town Center Loop West) Enhanced Design

Location IN.7 - Intersection of Wilsonville Road and Park Place Enhanced Design

Location IN.8 - Town Center Loop West Standard Design

Location IN.9 - Local Road Network Standard Design (each location could vary)

Location IN.12 - Promenade (Framework) Signature Design



## QUESTIONS:

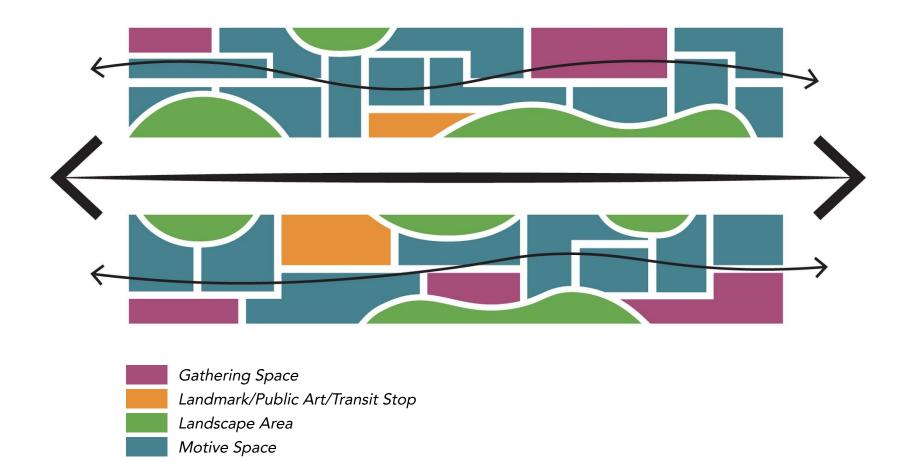
- Do you agree with the locations identified as those that should be highlighted in the final plan to give the detailed designs necessary to direct future investment?
- Of these locations, which areas warrant Standard Design? Enhanced Design? Signature Design?

## **QUESTIONS:**

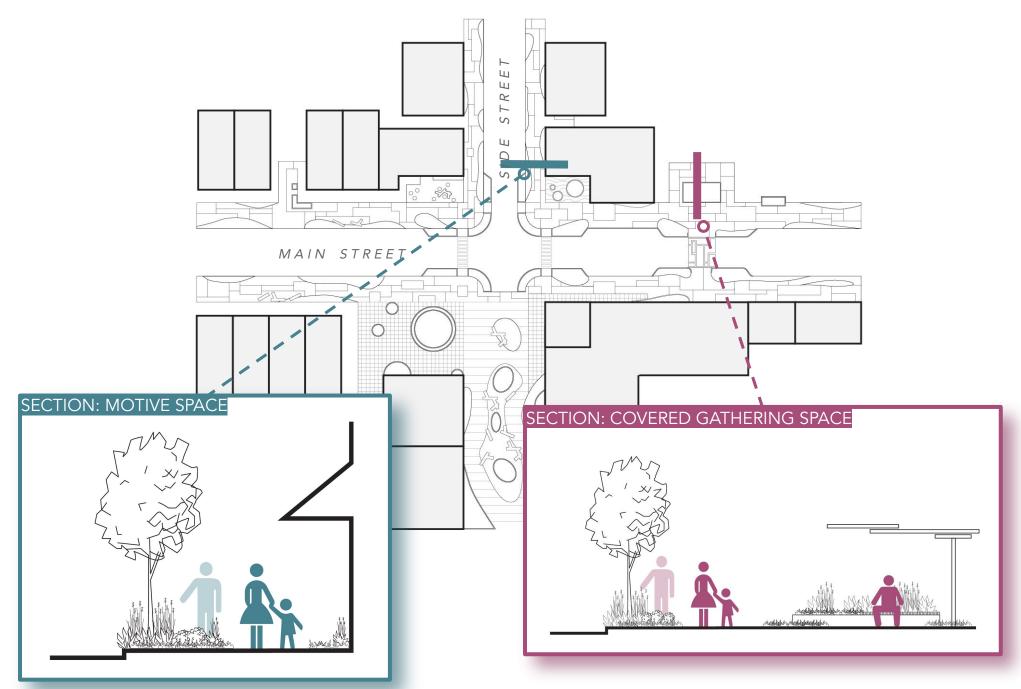
• Are there any other key elements or considerations that should be included in a refined draft Streetscape Plan?

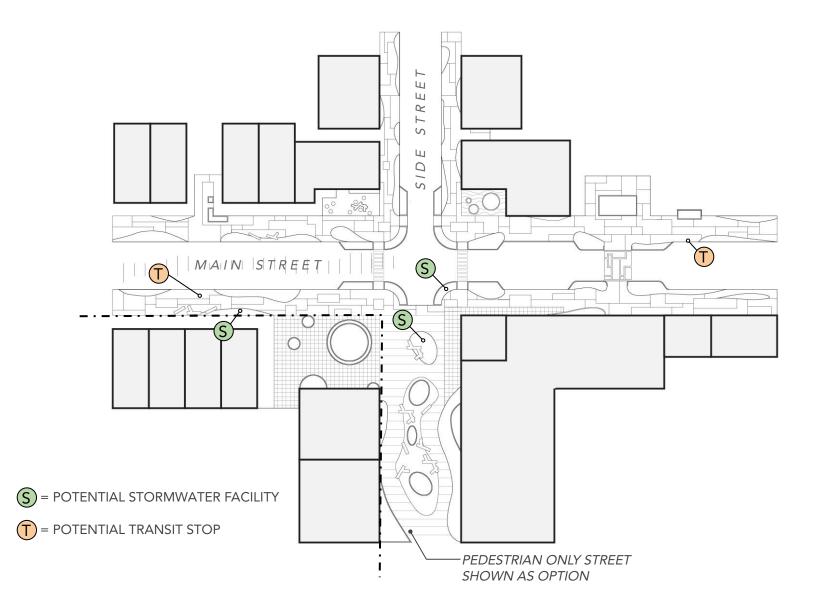
# Appendix

# Recommended Streetscape Concept March 2021

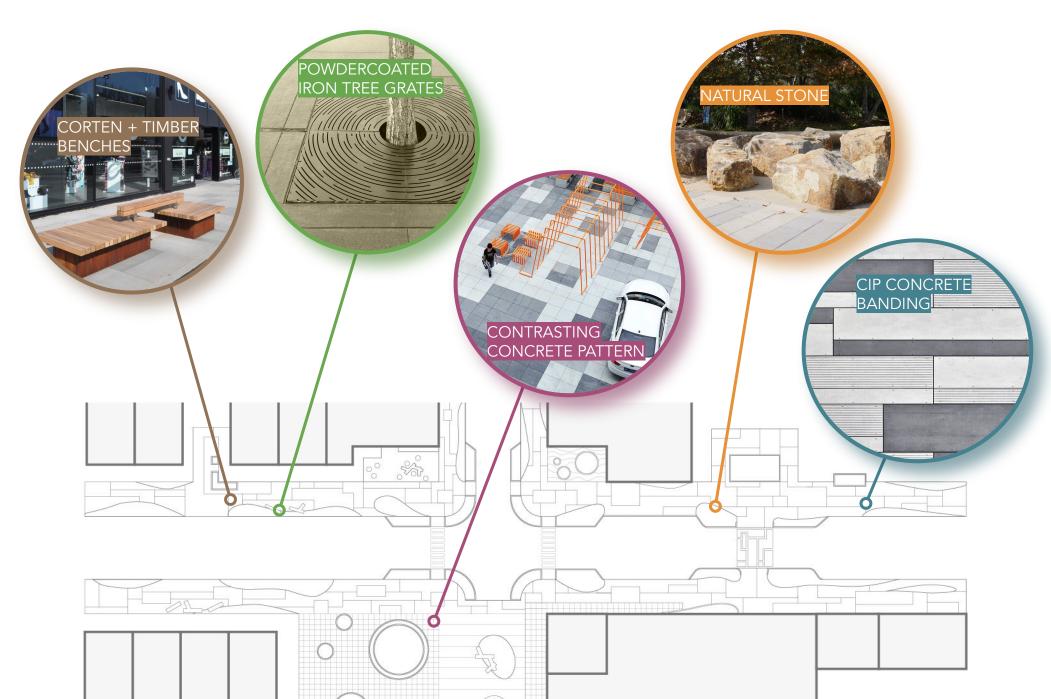


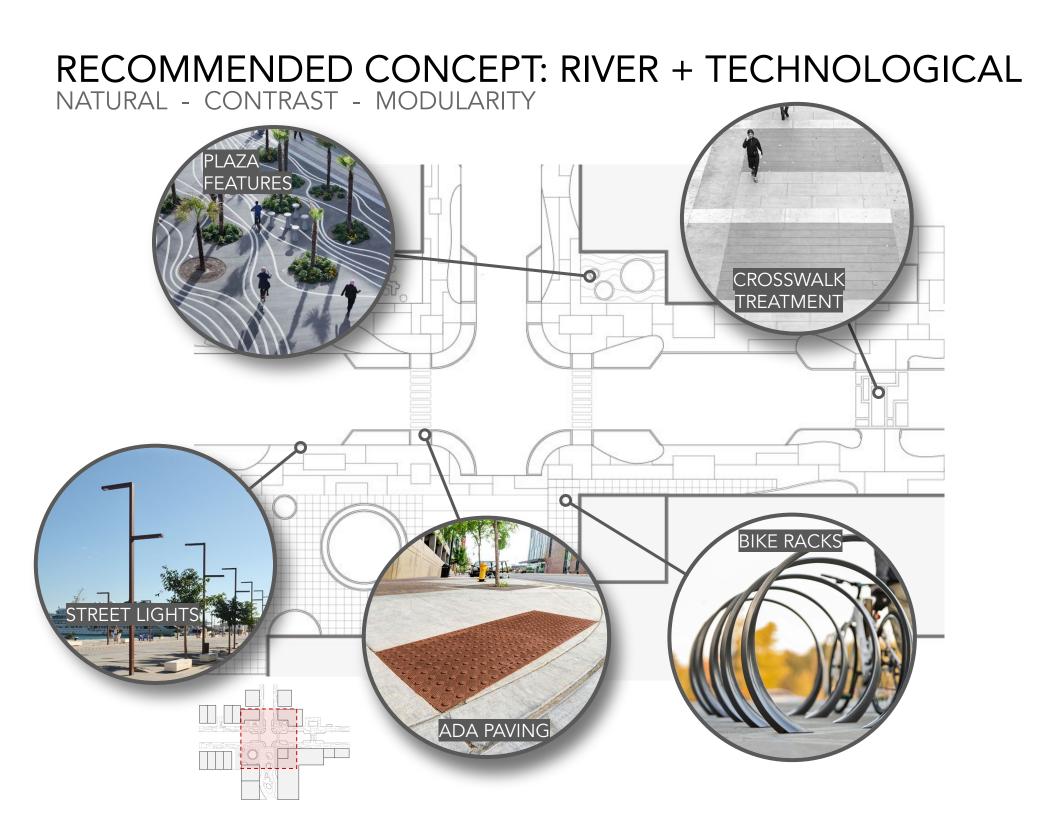
\*\*Concept diagrams are not intended to show an actual to-scale design. Instead, this is an abstract depiction of how streetscape elements can be arranged with arrows representing movement through space, and colored blocks represent street elements.











# Town Center Plan Street Design Concepts 2019

