Date:	Tuesday, 1 July 2015
То:	Chris Neamtzu
From:	Marcy McInelly, Urbsworks, Inc.
Сору:	Joseph Readdy, Keith Liden

WILSONVILLE COFFEE CREEK INDUSTRIAL DESIGN OVERLAY DISTRICT

Code Section	Page #	Amendment Summary
Administration: Section	ons 4.000 – 4.0	35
4.001Definitions	A-1 to 32	Several definitions related to the new Coffee Creek Industrial Design Overlay District (CCDOD) are proposed to be added to this section and inserted in alphabetical order.
4.030 (.01) B.	A-52	Modification to give the Planning Director authority to review subdivisions through the Class II administrative process.
4.030 (.01) B.	A-53	Modifications to give the Planning Director authority to make Class II decisions in the CCDOD regarding subdivisions (Subsection 5); site design review and Stage I and 2 Planned Development applications (new Subsections 9. and 10), which meet the CCDOD applicable standards and adjustment criteria in 4.134; and Type B tree removal permits (new Subsection 11).
Zoning: Sections 4.10	0 – 4.141	
4.110 (.02)	B-2	Add new Subsection D. Coffee Creek Industrial Design Overlay District (CCDOD).
4.116 (.05)	B-12 to 14	Although there do not appear to be any conflicts between this section and the new CCDOD, the allowed outdoor activities should be reviewed with city staff to confirm this is the case.
4.118 (.03) A. & B.	B-16 to 17	This Subsection A allows the DRB to waive an extensive list of standards. New Subsections B 4 and C 5 proposed to only allow waivers to CCDOD standards when there is "substantial evidence" to support a waiver including consistency with the Wilsonville Pattern Book for the Coffee Creek Light Industrial Area.
4.134	B-80 to 87	Replace the Day Road Design Overlay District in its entirety with the Coffee Creek Industrial Design Overlay District (CCDOD).
4.135.5 (.05)	B-93 to 94	This section is amended to allow applications within the CCDOD to be reviewed by the access and block size standards in Section 4.134.
4.135.5 (.07)	B-96 to 97	This section contains standards pertaining setbacks, etc, which could potentially conflict with the CCDOD. Amendments to subsections C and D are recommended to allow the front, rear, and side yard setback requirements of the CCDOD govern.
4.140 (.05)	B-163	Subsection C. says DRB approval is governed by Sections 4.400-4.450. A new reference is added for the Planning Director to also make Planned Development decisions according to Sections 4.400-4.450. As noted below, Sections 4.400-4.450 are modified to recognize Planning Director authority regarding applications meeting the applicable standards and adjustment criteria in Section 4.134.
4.140 (.07)	B-164 to 165	A new Subsection D is introduced to refer to the Class II process for applications in the CCDOD.
4.140 (.09)	B-166 to 166	This section refers to Stage 2 review by the DRB. This section has been amended to include Planning Director review authority for applications within the CCDOD following a Class II administrative review process. In some case new text is provided and in others the term "Development Review Board" is replaced with "approval authority." Also, Subsection (.08) is missing and perhaps the city would like to re-

Code Amendments Summary Table

urbsworks

Code Section	Page #	Amendment Summary
		number this section to be (.08).
General Development	Regulations: S	Sections 4.154 – 4.199
4.176 (.02) D.	C-60 to 62	A low berm standard is added as a new Subsection E. between the current D. Low Landscaping Standard and E. High Screen Landscaping Standard (now subsection F). The low berm standard is intended for situations where some significant buffering is desirable, but not to the level of the high berm standard. A new figure similar to Figure 25: High Berm Landscaping is provided on C-69 and C-70.
4.176 (.06) C.	C-64	Amended to allow the Planning Director, in addition to the DRB, to require larger or more mature plant materials for buildings higher than 24 feet or greater than 50,000 square feet.
4.180(.01) A.	C-77	This is amended by adding a new Subsection A 2 to allow architectural building projections in the CCDOD to be regulated by the provisions in Section 4.134.
Land Divisions: Section	ons 4.200 – 4.2	90
4.210 (.01)	D-2 to D-5	There are no amendments proposed for this section. However, if the recommendation to allow Class II Planning Director review of subdivisions in the CCDOD is supported,, this section should be reviewed with city staff to ensure consistency.
Underground Utilities	: Sections 4.30	0 - 4.320
		No amendments are proposed for this section.
Site Design Review: S	ections 4.400 -	- 4.450
4.400 (.02)	F-1 to F-2	These are used as application evaluation criteria. While they are generally consistent with the CCDOC, they would be duplicative and confusing to apply in addition to CCDOD standards. As provided in the amendment to Sections 4.420 and 4.421 below, these criteria are intended not to be applied within the CCDOD.
4.420 (.01)	F-2	Expanded the exceptions to DRB review to include Class II applications in the CCDOD.
4.421(.01)	F-2	Amended to indicate that Site Design Review applications in the CCDOD will be subject only to the standards in 4.134.
4.430	F-4 to F-5	The city needs to determine how to apply the solid waste standards in this section and 4.179.
4.440 - 4.450	F-6 to F-8	These procedural requirements should continue to apply to applications in the CCDOD.
Willamette River Gree	nway: Sections	s 4.500 – 4.515
		No amendments are proposed for this section.
Tree Preservation and	I Protection: Se	ections 4.600 – 4.640.20
4.610.40	H-10 to H-11	An amendment of Subsection 4.610.40(.01) to include Type C tree removal permits under Class II review by the Planning Director is recommended. The purpose is to allow the majority of development applications within the CCDOD to take advantage of the streamlined Class II review track.
Annexations and Urba	an Growth Bou	ndary Amendments: Section 4.700
		No amendments are proposed for this section.
Wireless Communicat	tions Facilities:	Sections 4.800 – 4.804
		No amendments are proposed for this section.
2)		

Administration

Sections 4.000 - 4.035

June 2015

WILSONVILLE CODE Planning and Land Development

CHAPTER 4 Sections 4.000 – 4.035 Administration

INDEX

SECTION NO.	TITLE	PAGE NO.
4.000.	ADMINISTRATION - PURPOSE AND TITLE.	A - 1
4.001	DEFINITIONS.	A - 1
4.002.	SCOPE, INTERPRETATION AND COMPLIANCE.	
4.003.	CONSISTENCY WITH PLAN AND LAWS.	A - 32
4.004.	DEVELOPMENT PERMIT REQUIRED.	
4.005	EXCLUSIONS FROM DEVELOPMENT PERMIT REQUIREMENT.	
4.006.	USE OF A DEVELOPMENT.	A - 34
4.007	LAWFULLY EXISTING DEVELOPMENT.	A - 34
4.008.	APPLICATION PROCEDURES - IN GENERAL.	A - 34
4.009.	WHO MAY INITIATE APPLICATIONS	A - 36
4.010.	How To Apply.	A - 37
4.011.	HOW APPLICATIONS ARE PROCESSED.	A - 38
4.012.	PUBLIC HEARING NOTICES.	A - 39
4.013.	HEARING PROCEDURES.	A - 40
4.014.	BURDEN OF PROOF.	A - 40
4.015.	FINDINGS AND CONDITIONS.	A - 40
4.016.	NOTIFICATION OF ACTION ON APPLICATIONS.	A - 41
4.017.	WITHDRAWAL OF APPLICATION	A - 41
4.018.	PARTICIPATION BY INTERESTED OFFICERS OR EMPLOYEES.	A - 41
4.019.	HEARING BODY - CONFLICTS OF INTEREST.	A - 42
4.020.	EX PARTE CONTACTS.	A - 42
4.021.	RECORD OF PROCEEDINGS	A - 43
4.022.	APPEAL AND CALL-UP PROCEDURES.	A - 43
4.023.	EXPIRATION OF DEVELOPMENT APPROVALS (SEE ALSO SECTION 4.140)	A - 46
4.024.	PROHIBITION OF RESUBMITTAL AFTER APPLICATION DENIAL.	A - 47
4.025.	ENFORCEMENT AND ADMINISTRATION.	A - 48
4.026.	ENFORCEMENT PROCEDURES AND PENALTIES.	A - 48

CHAPTER 4 – PLANNING AND LAND DEVELOPMENT Administration Index PAGE A - i Updated January 2015

4.027.	SAVING CLAUSE (SEVERABILITY).	A - 49
4.028.	FEES	A - 49
4.029.	ZONING TO BE CONSISTENT WITH COMPREHENSIVE PLAN.	A - 49
4.030.	JURISDICTION AND POWERS OF PLANNING DIRECTOR AND COMMUNITY DEVELOPMENT DIRECTOR.	A - 49
4.031.	AUTHORITY OF THE DEVELOPMENT REVIEW BOARD	A - 54
4.032.	AUTHORITY OF THE PLANNING COMMISSION.	A - 55
4.033.	AUTHORITY OF CITY COUNCIL.	A - 56
4.034.	APPLICATION REQUIREMENTS.	A - 57
4.035.	SITE DEVELOPMENT PERMITS.	A - 58

Section 4.001 <u>Definitions.</u>

The following definitions, related to the Coffee Creek Industrial Design Overlay District, are proposed to be added to this section in alphabetical order.

<u>Addressing street</u>: A major existing or planned street within the Coffee Creek Industrial Design Overlay District as defined in Section 4.134.

<u>Parcel</u>: Within the Coffee Creek Industrial Design Overlay District, areas bounded addressing streets, supporting streets and/or through connections are defined as a parcel.

<u>Regulating Plan</u>: A plan that organizes the system of existing and future streets and multi-use paths within the Coffee Creek Industrial Design Overlay District.

<u>Supporting street</u>: New local streets within the Coffee Creek Industrial Design Overlay District, which may be located within public rights-of-way or public easements.

<u>Through connections</u>: New streets, multi-use paths, or streets that combine characteristics of local streets and multi-use paths. They are located within the Coffee Creek Industrial Design Overlay District and may be located within public rights-of-way or public easements.

Section 4.030. Jurisdiction and Powers of Planning Director and Community Development Director.

- 2. Residential accessory buildings or structures with less than one hundred and twenty (120) square feet of floor area located within the Willamette River Greenway Boundary pursuant to Section 4.500 and subject to the flood plain development standards of Section 4.172. Approval of such accessory structures in the Greenway shall be based on all of the following findings of fact:
 - a. The building or structure is located so that the maximum amount of landscape area, open space and/or vegetation is provided between the river and the building;
 - b. Public access to the river is preserved or is provided in accordance with an approved and adopted plan; and
 - c. That the change of use, intensification of use, or development will be directed away from the river to the greatest possible degree while allowing a reasonable use of the property.
- 3. Written interpretations of the text or maps of this Code, the Comprehensive Plan or sub-elements of the Comprehensive Plan, subject to appeal as provided in Section 4.022. The Planning Director may review and interpret the provisions and standards of Chapter 4 (Planning) of the Wilsonville Code upon receiving the required filing fee along with a specific written request. The Director shall publish and mail notice to affected parties and shall inform the Planning Commission and City Attorney prior to making a final written decision. The Director's letter and notice of decision shall be provided to the applicant, the Planning Commission, the City Council, and City Attorney and the notice shall clearly state that the decision may be appealed in accordance with Section 4.022 (Appeal Procedures). A log of such interpretations shall be kept in the office of the Planning Department for public review.
- 4. A permit to locate an accessory use on a lot adjacent to the site of the principal use.
- 5. Subdivisions located within the Coffee Creek Industrial Design Overlay District and land partitions, other than expedited land divisions, pursuant to Section 4.210. Approval shall be based on all of the following findings of fact:
 - a. The applicant has made a complete submittal of materials for the Director to review, as required in Section 4.210;
 - b. The proposed plan meets the requirements of the Code regarding minimum lot size and yard setbacks;
 - c. The approval will not impede or adversely affect the orderly development of any adjoining property or access thereto;
 - d. The public right-of-way bordering the lots or parcels will meet City standards;
 - e. Any required public dedications of land have been approved for acceptance by the City and will be recorded with the County prior to final plat approval;

Deleted: L

Deleted: of land partitions

Section 4.030. Jurisdiction and Powers of Planning Director and Community Development Director.

- f. Adequate easements are proposed where an existing utility line crosses or encroaches upon any other parcel to be created by the partition;
- g. All public utilities and facilities are available or can be provided prior to the issuance of any development permit for any lot or parcel; and
- h. Roads extended or created as a result of the land division will meet City standards.
- 6. Decisions on the following:
 - a. Lot line adjustments, where any of the lots increase by more than fifty percent (50%) in area, subject to the provisions of Section 4.233.
 - b. Temporary use permits for periods exceeding thirty (30) days. Temporary use permits may allow specific activities associated with the primary use or business located on the property for up to 120 days provided that:
 - i. the property owners have given written permission;
 - ii. no structure, sign or any other object shall exceed 20 feet in height;
 - iii. adequate parking is provided in designated spaces;
 - iv. signs are limited to a maximum of two and shall not exceed a total combined area of 24 square feet;
 - v. electrical and building permits are obtained as required;
 - vi. undue traffic congestion will not result and, if traffic congestion is expected, a traffic control plan is submitted along with the application that identifies the traffic control procedures that will be used;
 - vii. the activity and/or use shall not unduly interfere with motorists driving on adjacent roads and streets, including I-5; and
 - viii. public notice has been provided and the comments of interested parties have been considered in the action that has been taken.

7. Solar access permits, as specified in Section 4.137.3.

[Correction of numbering order for Section 4.030(.01)(B.) by Ordinance No. 538, 2/21/02.]

- 8. Class II Sign Permits. [Added by Ord. No. 704, 6/18/12.]
- 9. Site design review, as authorized in Section 4.400 for properties located within the Coffee Creek Industrial Design Overlay District, which satisfy all applicable standards and adjustment criteria in Section 4.134.
- <u>10. Review of Stage I and Stage II Planned Development applications for</u> properties located within the Coffee Creek Industrial Design Overlay District, which satisfy all applicable standards and adjustment criteria in Section 4.134.
- <u>11. Type C tree removal permits as provided in Section 4.600 for properties</u> <u>located within the Coffee Creek Industrial Design Overlay District.</u>
- C. Other specific actions or duties delegated by Planning Commission or Development Review Board Resolution, or by order of the Council, setting forth the review procedure guided by clear and objective standards for administration.
- D. Administrative Relief: In issuing the permits in subsection "B," above, the Planning Director may grant limited relief in cases of hardship. The Director shall follow the Class II - Administrative Approval procedures to determine whether administrative relief shall be granted. If the Director receives a complete

CHAPTER 4 – PLANNING AND LAND DEVELOPMENT ADMINISTRATION PAGE A -53 Updated January 2015 Formatted: DC 1

Deleted: ¶

Zoning

Sections 4.100 - 4.141

June 2015

WILSONVILLE CODE Planning and Land Development

CHAPTER 4 SECTIONS 4.100 – 4.141 ZONING

INDEX

SECTION NO.	TITLE	PAGE NO.
4.100.	ZONING - PURPOSE	B - 1
4.101.	ZONING - INTERPRETATION.	B - 1
4.102.	ZONING - OFFICIAL ZONING MAP.	B - 1
4.110.	ZONING - ZONES.	B - 2
4.111.	ZONING - ZONE BOUNDARY LINES	B - 2
4.113.	STANDARDS APPLYING TO RESIDENTIAL DEVELOPMENTS IN ANY ZONE.	B - 3
4.115.	STANDARDS APPLYING TO MANUFACTURED HOUSING IN ALL ZONES WHERE MANUFACTURED HOUSING IS PERMITTED.	B - 12
4.116.	STANDARDS APPLYING TO COMMERCIAL DEVELOPMENTS IN ANY ZONE.	B - 12
4.117.	STANDARDS APPLYING TO INDUSTRIAL DEVELOPMENTS IN ANY ZONE.	B - 15
4.118.	STANDARDS APPLYING TO ALL PLANNED DEVELOPMENT ZONES:	B - 15
4.120.	ZONES. RA-H RESIDENTIAL AGRICULTURAL - HOLDING ZONE.	B - 19
4.122.	Residential Zone.	B - 22
4.124.	STANDARDS APPLYING TO ALL PLANNED DEVELOPMENT RESIDENTIAL ZONES	B - 24
4.124.1.	PDR-1:	B - 27
4.124.2.	PDR-2:	B - 28
4.124.3.	PDR-3:	B - 28
4.124.4.	PDR-4:	B - 29
4.124.5.	PDR-5:	B - 29
4.124.6.	PDR-6:	B - 30
4.124.7.	PDR-7:	B - 30
4.125.	V – VILLAGE ZONE	B - 31
4.131.	PDC - PLANNED DEVELOPMENT COMMERCIAL ZONE	B - 67
4.131.05.	PDC-TC (TOWN CENTER COMMERCIAL) ZONE	B - 70
4.133.00.	WILSONVILLE ROAD INTERCHANGE AREA MANAGEMENT PLAN (IAMP) Overlay Zone	B - 74
4.133.01.	PURPOSE	B - 74
4.133.02.	WHERE THESE REGULATIONS APPLY	B - 74
4.133.03.	PERMITTED LAND USES	B - 75

CHAPTER 4 - PLANNING AND LAND DEVELOPMENT ZONING INDEX

 4.133.04. ACCESS MANAGEMENT	
 4.133.06. COMPREHENSIVE PLAN AND ZONING MAP AMENDMENTS	
 4.134. DAY ROAD DESIGN OVERLAY DISTRICT	B - 77
 4.135. PDI- PLANNED DEVELOPMENT INDUSTRIAL ZONE. 4.135.5. PLANNED DEVELOPMENT INDUSTRIAL – REGIONALLY SIGNIFICANT INDUSTRIAL AREA 4.136. PF - PUBLIC FACILITY ZONE. 4.136.5. PF-C – PUBLIC FACILITY – CORRECTIONS ZONE. 4.137. SOLAR ACCESS FOR NEW RESIDENTIAL DEVELOPMENT. 4.137.2. SOLAR BALANCE POINT STANDARDS. 4.137.3. SOLAR ACCESS PERMIT STANDARDS. 4.137.5. SCREENING AND BUFFERING (SB) OVERLAY ZONE. 4.138. OLD TOWN (O) OVERLAY ZONE. 4.139.00. SIGNIFICANT RESOURCE OVERLAY ZONE (SROZ) ORDINANCE. 4.139.01. SROZ - PURPOSE	B - 79
4.135.5. PLANNED DEVELOPMENT INDUSTRIAL – REGIONALLY SIGNIFICANT INDUSTRIAL AREA 4.136. PF - PUBLIC FACILITY ZONE. 4.136.5. PF-C – PUBLIC FACILITY – CORRECTIONS ZONE. 4.137. SOLAR ACCESS FOR NEW RESIDENTIAL DEVELOPMENT. 4.137.2. SOLAR ACCESS FOR NEW RESIDENTIAL DEVELOPMENT. 4.137.3. SOLAR ACCESS PERMIT STANDARDS. 4.137.5. SCREENING AND BUFFERING (SB) OVERLAY ZONE 4.138. OLD TOWN (O) OVERLAY ZONE. 4.139.00. SIGNIFICANT RESOURCE OVERLAY ZONE (SROZ) ORDINANCE. 4.139.01. SROZ - PURPOSE 4.139.02. WHERE THESE REGULATIONS APPLY. 4.139.03. ADMINISTRATION.	B - 80
INDUSTRIAL AREA 4.136. PF - PUBLIC FACILITY ZONE. 4.136.5. PF-C – PUBLIC FACILITY – CORRECTIONS ZONE. 4.137. SOLAR ACCESS FOR NEW RESIDENTIAL DEVELOPMENT. 4.137.2. SOLAR ACCESS FOR NEW RESIDENTIAL DEVELOPMENT. 4.137.3. SOLAR ACCESS PERMIT STANDARDS. 4.137.5. SCREENING AND BUFFERING (SB) OVERLAY ZONE 4.138. OLD TOWN (O) OVERLAY ZONE. 4.139.00. SIGNIFICANT RESOURCE OVERLAY ZONE (SROZ) ORDINANCE. 4.139.01. SROZ - PURPOSE 4.139.02. WHERE THESE REGULATIONS APPLY. 4.139.03. ADMINISTRATION.	B - 88
 4.136.5. PF-C – PUBLIC FACILITY – CORRECTIONS ZONE. 4.137. SOLAR ACCESS FOR NEW RESIDENTIAL DEVELOPMENT. 4.137.2. SOLAR BALANCE POINT STANDARDS. 4.137.3. SOLAR ACCESS PERMIT STANDARDS. 4.137.5. SCREENING AND BUFFERING (SB) OVERLAY ZONE. 4.138. OLD TOWN (O) OVERLAY ZONE. 4.139.00. SIGNIFICANT RESOURCE OVERLAY ZONE (SROZ) ORDINANCE. 4.139.01. SROZ - PURPOSE	B - 92
 4.137. SOLAR ACCESS FOR NEW RESIDENTIAL DEVELOPMENT. 4.137.2. SOLAR BALANCE POINT STANDARDS. 4.137.3. SOLAR ACCESS PERMIT STANDARDS. 4.137.5. SCREENING AND BUFFERING (SB) OVERLAY ZONE. 4.138. OLD TOWN (O) OVERLAY ZONE. 4.139.00. SIGNIFICANT RESOURCE OVERLAY ZONE (SROZ) ORDINANCE. 4.139.01. SROZ - PURPOSE	B - 97
 4.137.2. SOLAR BALANCE POINT STANDARDS	B - 99
 4.137.3. SOLAR ACCESS PERMIT STANDARDS. 4.137.5. SCREENING AND BUFFERING (SB) OVERLAY ZONE 4.138. OLD TOWN (O) OVERLAY ZONE. 4.139.00. SIGNIFICANT RESOURCE OVERLAY ZONE (SROZ) ORDINANCE. 4.139.01. SROZ - PURPOSE	B - 100
 4.137.5. SCREENING AND BUFFERING (SB) OVERLAY ZONE 4.138. OLD TOWN (O) OVERLAY ZONE 4.139.00. SIGNIFICANT RESOURCE OVERLAY ZONE (SROZ) ORDINANCE 4.139.01. SROZ - PURPOSE 4.139.02. WHERE THESE REGULATIONS APPLY. 4.139.03. ADMINISTRATION. 	B - 104
4.138. OLD TOWN (O) OVERLAY ZONE. 4.139.00. SIGNIFICANT RESOURCE OVERLAY ZONE (SROZ) ORDINANCE. 4.139.01. SROZ - PURPOSE	B - 111
4.139.00. SIGNIFICANT RESOURCE OVERLAY ZONE (SROZ) ORDINANCE	B - 121
4.139.01. SROZ - PURPOSE	B - 124
4.139.02. Where These Regulations Apply. 4.139.03. Administration.	B - 130
4.139.03. Administration	B - 138
	B - 138
4.139.04. Uses and Activities Exempt from These Regulations	B - 138
	B - 143
4.139.05. SIGNIFICANT RESOURCE OVERLAY ZONE MAP VERIFICATION	B - 145
4.139.06. SIGNIFICANT RESOURCE IMPACT REPORT (SRIR) AND REVIEW CRITERIA	B - 146
4.139.07. MITIGATION STANDARDS	B - 151
4.139.08. ACTIVITIES REQUIRING A CLASS I ADMINISTRATIVE REVIEW PROCESS	B - 156
4.139.09. ACTIVITIES REQUIRING A CLASS II ADMINISTRATIVE REVIEW PROCESS	B - 157
	B - 158
4.139.10. DEVELOPMENT REVIEW BOARD (DRB) PROCESS	B - 160
4.139.10. DEVELOPMENT REVIEW BOARD (DRB) PROCESS 4.139.11. SPECIAL PROVISIONS	B - 161
	B - 169

FIGURE	TITLE	Page No.
1	FENCE STANDARDS FOR RESIDENTIAL DEVELOPMENT	B-7
V-1	EXTERIOR DISPLAYS/OUTDOOR DINING	B - 38
I-1	WILSONVILLE ROAD INTERCHANGE AREA MANAGEMENT PLAN (IAMP) Overlay District Map	B-75
D-1	DAY ROAD DESIGN OVERLAY DISTRICT AREA MAP	B-87
2	FRONT LOT LINE	B - 114
3	Northern Lot Line	B-115
4	North-South Dimension of the Lot	B-115
5	HEIGHT OF THE SHADE POINT OF THE STRUCTURE	B-116
6	SHADE POINT HEIGHT	B-116
7	SHADE REDUCTION LINE	B - 117
8	SOLAR GAIN LINE	B - 117
9	SOLAR BALANCE POINT STANDARD	B - 118
10	SOLAR LOT OPTION 1: BASIC REQUIREMENTS	B - 118
11	SOLAR LOT OPTION 2: PROTECTED SOLAR BUILDING LINE	B-119
12	SOLAR ACCESS HEIGHT LIMIT	B-119
13	Shadow Pattern	B-120
14	EXAMPLE OF SCREENING AND BUFFERING	B-122
NR-1	RIPARIAN CORRIDOR TYPE NR-1 (STREAM-RIPARIAN ECOSYSTEM)	B-131
NR-2	RIPARIAN CORRIDOR TYPE NR-2 (STREAM-RIPARIAN ECOSYSTEM)	B-132
NR-3	RIPARIAN CORRIDOR TYPE NR-3 (STREAM-RIPARIAN ECOSYSTEM)	B-133
NR-4	RIPARIAN CORRIDOR TYPE NR-4 (STREAM-RIPARIAN ECOSYSTEM)	B-133
NR-5	RIPARIAN CORRIDOR TYPE NR-5 (RIVER-FLOODPLAIN ECOSYSTEM)	B-134
NR-6	BUILDING LINE EXAMPLES	B-143
Table	Title	Page N

Table	The	I age NO.
1:	PDR ZONE BASED ON COMPREHENSIVE PLAN DENSITY	B – 26
V-1:	DEVELOPMENT STANDARDS	B – 37
V-2:	OFF STREET PARKING REQUIREMENTS	B-42
V-3:	PERMITTED MATERIALS AND CONFIGURATIONS	B – 49
V-4:	PERMITTED MATERIALS AND CONFIGURATIONS:	B – 50
2:	MAXIMUM PERMITTED SHADE POINT HEIGHT (IN FEET)	B – 105
3:	MAXIMUM PERMITTED HEIGHT OF SHADOW AT SOLAR FEATURE (FEET)	B – 108
4:	TO DETERMINE SHADE HEIGHT	B – 110
NR – 1:	METRO WATER QUALITY RESOURCE AREA SLOPE CALCULATIONS	B – 137
NR – 2:	HABITAT-FRIENDLY DEVELOPMENT PRACTICES	B – 141
NR – 3:	TREE REPLACEMENT REQUIREMENTS	B – 152
NR – 4:	NATURAL RESOURCE ENHANCEMENT MITIGATION RATIOS	B – 155
	LANNING AND LAND DEVELOPMENT	PAGE B – iii
ZONING INDEX		UPDATED JULY 2013

Section 4.110. Zoning - Zones.

(.05) The perimeter boundaries of the Official Zoning Map and the City are intended to be identical to each other at all times, except when properties have been annexed to the City and not yet zoned by the City. New developments in such areas shall require completion of the zone change process before proceeding.

Section 4.110. Zoning - Zones.

- (.01) The following Base Zones are established by this Code:
 - A. Residential Agricultural H Holding, which shall be designated "RA-H".
 - B. Residential, which shall be designated "R".
 - C. Planned Development Residential, which shall be designated "PDR," and further divided into:
 - PDR-1 PDR-2
 - PDR-2
 - PDR-4
 - PDR-5
 - PDR-6 PDR-7.
 - D. Planned Development Commercial, which shall be designated "PDC," including PDC-TC (Town Center).
 - E. Planned Development Industrial, which shall be designated "PDI."
 - F. Public Facility, which shall be designated "PF."
 - G. Public Facility Corrections, which shall be designated "PF-C."
 - H. Village, which shall be designated "V". (Added by Ord 557, adopted 9/5/03)
- (.02) The following Overlay Zones, to be used in combination with the underlying base zones, are established by this Code.
 - A. Solar-Friendly (S) overlay zone;
 - B. Screening and Buffering (SB) overlay zone;
 - C. Old Town (O) overlay zone; and

D. Coffee Creek Industrial Design Overlay District (CCDOD).

- (.03) The use of any building or premises or the construction of any development shall be in conformity with the regulations set forth in this Code for each Zoning District in which it is located, except as provided in Sections 4.189 through 4.192.
- (.04) The General Regulations listed in Sections 4.150 through 4.199 shall apply to all zones unless the text indicates otherwise.

Section 4.111. Zoning - Zone Boundary Lines.

(.01) Except where reference is made on said map to a street line, political boundary, section line, legal description, or other designated line by dimensions shown on said

Section 4.113. Standards Applying To Residential Developments In Any Zone.

1, PDR-2, PDR-3, AND PDR-4 zones, bed and breakfast facilities over these size limits are prohibited.

- 3. Services to guests.
 - a. Food services may only be provided to overnight guests of a bed and breakfast facility.
 - b. Serving alcohol to overnight guests is allowed. The proprietor may need Oregon Liquor Control Commission approval to serve alcohol at a bed and breakfast facility.
- 4. Meetings and Social Gatherings.
 - a. Commercial meetings. Activities including luncheons, banquets, parties, weddings, meetings, charitable fund raising, commercial or advertising activities, or other gatherings for direct or indirect compensation, are prohibited at a bed and breakfast facility.
 - b. Private social gatherings. The residents of bed and breakfast facilities are allowed to have only four (4) private social gatherings, parties, or meetings per year, for more than four (4) guests. The private social gatherings must be hosted by and for the enjoyment of the residents. The bed and breakfast operator must log the dates these social gatherings are held. Private social gatherings for four (4) or fewer guests are allowed without limit as part of a normal household living use at the site. All participants in the social gathering are counted as guests except for residents.
- F. Site-Related Standards.
 - 1. Development Standards. Bed and breakfast facilities must comply with the development standards of the base zone, overlay zones, and plan districts, if applicable.
 - 2. Appearance. Bed and breakfast homes or inns in residential zones must be compatible with the surrounding residential neighborhood. No alterations to the exterior of the house shall be for the purpose of establishing a more commercial building appearance shall be permitted except for routine maintenance, alterations not requiring a building permit, restoration or requirements related to safety or handicapped accessibility. There shall be no exterior indication of a business except for the one (1) permitted sign.
 - 3. No cooking facilities are permitted in the individual guest rooms.
 - 4. Food service shall only be provided to guests taking lodging in the bed and breakfast home or inn.
 - 5. In PDR-1, PDR-2, PDR-3 or PDR-4 zones, no bed and breakfast home may be located on a lot closer than five hundred (500) feet from any other lot containing a bed and breakfast home, with only one (1) such establishment permitted per block face.
 - 6. There shall be no more than one (1) sign. Such sign shall not be selfilluminated and shall not exceed six (6) square feet in area. Additional sign

CHAPTER 4 - PLANNING AND LAND DEVELOPMENT ZONING

Section 4.115. Standards Applying to Manufactured Housing in All Zones Where Manufactured Housing is Permitted.

requirements described in Sections 4.156.02 through 4.156.10 of this Code shall be met.

- 7. Each such use must obtain a Certificate of Occupancy from the Building Official before it commences.
- 8. Bed and Breakfast facilities must comply with the off-street parking standards for commercial development found in Section 4.155.
- 9. Bed and Breakfast facilities must comply with the landscaping standards for commercial development found in Section 4.176.
- (.14) The Planning Director and Development Review Board shall, in making their determination of compliance in attaching conditions, consider the effects of this action on the availability and cost of needed housing. The provisions of this section shall not be used in such a manner that additional conditions, either singularly or cumulatively, have the effect of unnecessarily increasing the cost of housing or effectively excluding a needed housing type. However, consideration of these factors shall not prevent the Board or Planning Director from imposing conditions of approval necessary to meet the minimum requirements of the Comprehensive Plan and Code.

[Section 4.113 amended by Ord. No. 704, 6/18/12]

Section 4.115. <u>Standards Applying to Manufactured Housing in All Zones Where</u> <u>Manufactured Housing is Permitted</u>.

[Section 4.115 deleted by Ordinance No. 538, 2/21/02.]

Section 4.116. <u>Standards Applying To Commercial Developments In Any Zone</u>.

Any commercial use shall be subject to the applicable provisions of this Code and to the following:

- (.01) Commercial developments shall be planned in the form of centers or complexes as provided in the City's Comprehensive Plan. As noted in the Comprehensive Plan, Wilsonville's focus on centers or complexes is intended to limit strip commercial development.
- (.02) Where the land use map of Wilsonville's Comprehensive Plan calls for "Office Commercial" development, not less than 60% of the total square footage of the ground floors of buildings within the development shall be in office use. Total floor area dedicated to retail use shall not exceed 30%. On-site parking may be limited in order to control traffic generation.
- (.03) Where the land use map of Wilsonville's Comprehensive Plan calls for "Commercial/Industrial mixed use" development, not more than 50% of the total floor area of the development shall consist of retail space.
- (.04) Where the land use map of Wilsonville's Comprehensive Plan calls for "Residential/Commercial mixed use" development, not less than 50% of the total floor area of the development shall consist of residential units.
- (.05) All businesses, service or processing, shall be conducted wholly within a completely enclosed building; except for:

Comment [KL1]: Recommend review of allowed outdoor uses and appropriateness for the CCDOD.

CHAPTER 4 - PLANNING AND LAND DEVELOPMENT ZONING

PAGE B – 12. Updated July 2013 Section 4.117. Standards Applying To Industrial Developments In Any Zone.

- B. Minimum Street Frontage: One hundred (100) feet.
- C. Front Yard Setback: Thirty (30) feet, unless located in the Old Town overlay zone, in which case the standards of the overlay zone shall apply. Structures on corner lots shall observe the minimum setback on both streets or tracts with a private drive. [amended by Ord. 682, 9/9/10]
- D. Minimum Rear Yard Setback: Thirty (30) feet.
- E. Minimum Side Yard Setback: Twenty-four (24) feet.
- (.12) Off-Street Parking is to be as specified in Section 4.155.
- (.13) Signs are subject to the standards of Sections 4.156.01 through 4.156.11. [Amended by Ord. No. 704, 6/18/12]
- (.14) Prohibited Uses.
 - A. The use of a trailer, trailer house, or mobile coach as a residence is prohibited except where approved within an RV park or approved as a temporary use during construction.
 - B. Any use that violates the performance standards of Section 4.135(.05), other than 4.135(.05)(M.)(3.) is prohibited within commercial developments.

Section 4.117. Standards Applying To Industrial Developments In Any Zone.

(.01) All industrial developments, uses, or activities are subject to performance standards. If not otherwise specified in the Planning and Development Code, industrial developments, uses, and activities shall be subject to the performance standards specified in Section 4. 135 (.05) (PDI Zone).

Section 4.118. <u>Standards applying to all Planned Development Zones</u>:

- (.01) <u>Height Guidelines</u>: In "S" overlay zones, the solar access provisions of Section 4.137 shall be used to determine maximum building heights. In cases that are subject to review by the Development Review Board, the Board may further regulate heights as follows:
 - A. Restrict or regulate the height or building design consistent with adequate provision of fire protection and fire-fighting apparatus height limitations.
 - B. To provide buffering of low density developments by requiring the placement of three or more story buildings away from the property lines abutting a low density zone.
 - C. To regulate building height or design to protect scenic vistas of Mt. Hood or the Willamette River.
- (.02) Underground Utilities shall be governed by Sections 4.300 to 4.320. All utilities above ground shall be located so as to minimize adverse impacts on the site and neighboring properties.

CHAPTER 4 - PLANNING AND LAND DEVELOPMENT ZONING

Section 4.118. Standards applying to all Planned Development Zones:

- (.03) Notwithstanding the provisions of Section 4.140 to the contrary, the Development Review Board, in order to implement the purposes and objectives of Section 4.140, and based on findings of fact supported by the record may:
 - A. Waive the following typical development standards:
 - 1. minimum lot area;
 - 2. lot width and frontage;
 - 3. height and yard requirements;
 - 4. lot coverage;
 - 5. lot depth;
 - 6. street widths;
 - 7. sidewalk requirements;
 - 8. height of buildings other than signs;
 - 9. parking space configuration and drive aisle design;
 - 10. minimum number of parking or loading spaces;
 - 11. shade tree islands in parking lots, provided that alternative shading is provided;
 - 12. fence height;
 - 13. architectural design standards;
 - 14. transit facilities; and
 - 15. On-site pedestrian access and circulation standards; and
 - 16. Solar access standards, as provided in section 4.137.

[Amended by Ord. #719, 6/17/13.]

- B. The following shall not be waived by the Board, unless there is substantial evidence in the whole record to support a finding that the intent and purpose of the standards will be met in alternative ways:
 - 1. open space requirements in residential areas;
 - 2. minimum density standards of residential zones;
 - 3. minimum landscape, buffering, and screening standards;
 - <u>4.</u> development standards in section 4.134 Coffee Creek Industrial Design
 <u>Overlay District contained within the waiver is found to be consistent with the</u> Wilsonville Pattern Book for the Coffee Creek Light Industrial Area, and the standard is not listed in 4.118 (.03) C 5;
- C. The following shall not be waived by the Board, unless there is substantial evidence in the whole record to support a finding that the intent and purpose of the standards will be met in alternative ways, and the action taken will not violate any applicable federal, state, or regional standards:
 - 1. maximum number of parking spaces;
 - 2. standards for mitigation of trees that are removed;

CHAPTER 4 - PLANNING AND LAND DEVELOPMENT ZONING

PAGE B – 16. Updated July 2013 Section 4.118. Standards applying to all Planned Development Zones:

- 3. standards for mitigation of wetlands that are filled or damaged;
- 4. trails or pathways shown in the Parks and Recreation Master Plan:
- 5. standards in section 4.134 Coffee Creek Industrial Design Overlay District pertaining to:
 - a. Sidewalk requirements;
 - <u>b.</u> Required minimum building height as provided in section 4.134(.10) <u>Table CC-1;</u>
 - c. Parking location and design along addressing streets in section 4.134(.10) <u>Table CC-1; and</u>
 - d. Parcel pedestrian access in section 4.134(.10) Table CC-1.
- D. Locate individual building, accessory buildings, off-street parking and loading facilities, open space and landscaping and screening without reference to lot lines; and
- E. Adopt other requirements or restrictions, inclusive of, but not limited to, the following:
 - 1. Percent coverage of land by buildings and structures in relationship to property boundaries to provide stepped increases in densities away from low-density development.
 - 2. Parking ratios and areas expressed in relation to use of various portions of the property and/or building floor area.
 - 3. The locations, width and improvement of vehicular and pedestrian access to various portions of the property, including portions within abutting street or private drive. [amended by Ord. 682, 9/9/10]
 - 4. Arrangement and spacing of buildings and structures to provide appropriate open spaces around buildings.
 - 5. Location and size of off-street loading areas and docks.
 - 6. Uses of buildings and structures by general classification, and by specific designation when there are unusual requirements for parking, or when the use involves noise, dust, odor, fumes, smoke, vibration, glare or radiation incompatible with present or potential development of surrounding property. Such incompatible uses may be excluded in the amendment approving the zone change or the approval of requested permits.
 - 7. Measures designed to minimize or eliminate noise, dust, odor, fumes, smoke, vibration, glare, or radiation which would have an adverse effect on the present or potential development on surrounding properties.
 - 8. Schedule of time for construction of the proposed buildings and structures and any stage of development thereof to insure consistency with the City's adopted Capital Improvements Plan and other applicable regulations.
 - 9. A waiver of the right of remonstrance by the applicant to the formation of a Local Improvement District (LID) for streets, utilities and/or other public purposes.

CHAPTER 4 - PLANNING AND LAND DEVELOPMENT ZONING

Deleted: and

Section 4.133.06. Comprehensive Plan and Zoning Map Amendments

- iv. Provide the most direct, safe and convenient routes practicable between on-site destinations, and between on-site and off-site destinations; and
- v. Otherwise comply with applicable requirements of the City of Wilsonville's Development Code.
- F. Conditions of Approval. The City may deny, approve, or approve a development proposal with appropriate conditions.
 - 1. Where the existing transportation system will be impacted by the proposed development, dedication of land for streets, transit facilities, sidewalks, bikeways, paths, or access ways may be required to ensure that the transportation system is adequate to handle the additional burden caused by the proposed use.
 - 2. Where the existing transportation system is shown to be burdened by the proposed use, improvements such as paving, curbing, installation or contribution to traffic signals, construction of sidewalks, bikeways, access ways, paths, or streets that serve the proposed use may be required.
 - 3. Where planned local street connectivity is required to improve local circulation for the betterment of interchange function, local street system improvements will be required.
- (.02) Land Use Review Coordination.
 - A. The City shall not deem the land use application complete unless it includes a Traffic Impact Analysis prepared in accordance with the requirements of this Section.
 - B. The City shall provide written notification to ODOT when the application within ten (10) calendar days of receiving a complete Class II Permit application.
 - C. ODOT shall have at least 20 calendar days, measured from the date completion notice was mailed, to provide written comments to the City. If ODOT does not provide written comments during this 20-day period, the City staff report will be issued without consideration of ODOT comments.

Section 4.133.06. Comprehensive Plan and Zoning Map Amendments

This Section applies to all Comprehensive Plan Map and Zoning Map amendments to parcels wholly or partially within the IAMP Overlay Zone.

- (.01) <u>IAMP Amendment</u>. If the proposed land use is inconsistent with the current Comprehensive Plan Map or Zoning Map land use designation the applicant will be required to undertake a legislative process to amend and update the Wilsonville Road Interchange Area Management Plan in order to demonstrate that the proposed amendment will be consistent with the planned improvements in the Overlay Zone.
- (.02) Transportation Planning Rule Requirements.
 - A. Review of Applications for Effect on Transportation Facilities. A proposed comprehensive plan amendment, zone change or land use regulation change

pertaining development within the IAMP Overlay Zone, whether initiated by the City or by a private interest, shall be reviewed to determine whether it significantly affects a transportation facility, in accordance with Oregon Administrative Rule (OAR) 660-012-0060 (the Transportation Planning Rule – "TPR"). "Significant" means the proposal would:

- 1. Change the functional classification of an existing or planned transportation facility (exclusive of correction of map errors in an adopted plan);
- 2. Change standards implementing a functional classification system; or
- 3. As measured at the end of the planning period identified in the adopted transportation system plan:
 - a. Allow land uses or levels of development that would result in types or levels of travel or access that are inconsistent with the functional classification of an existing or planned transportation facility;
 - b. Reduce the performance of an existing or planned transportation facility below the minimum acceptable performance standard identified in the TSP; or
 - c. Worsen the performance of an existing or planned transportation facility that is otherwise projected to perform below the minimum acceptable performance standard identified in the TSP or comprehensive plan.
- B. Amendments That Affect Transportation Facilities. Amendments to the comprehensive plan and land use regulations that significantly affect a transportation facility shall ensure that allowed land uses are consistent with the function, capacity, and level of service of the facility identified in the TSP. This shall be accomplished by one or a combination of the following:
 - 1. Adopting measures that demonstrate allowed land uses are consistent with the planned function, capacity, and performance standards of the transportation facility.
 - 2. Amending the TSP or comprehensive plan to provide transportation facilities, improvements or services adequate to support the proposed land uses consistent with the requirements of Section -0060 of the TPR.
 - 3. Altering land use designations, densities, or design requirements to reduce demand for vehicle travel and meet travel needs through other modes of transportation.
 - 4. Amending the TSP to modify the planned function, capacity or performance standards of the transportation facility.
- C. Traffic Impact Analysis. A Traffic Impact Analysis shall be submitted with a plan amendment or zone change application. [See Section 4.133.05(.01) Traffic Impact Analysis]. [Section 4.133.00 – 4.133.06 added by Ord. 672, 11/16/09]

Section 4.134. <u>Coffee Creek Industrial Design Overlay District (CCDOD)</u>

(.01) <u>Purpose</u>. The Day Road Design Overlay District (DOD) is an overlay district within the larger Planned Development Industrial - Regionally Significant Industrial Area (RSIA) Zone. It is the purpose of the Day Road DOD to establish standards for site

CHAPTER 4 - PLANNING AND LAND DEVELOPMENT ZONING

PAGE B – 80. Updated July 2013 Deleted: Day Road Design Overlay District

Formatted: Highlight

	design and exterior architecture of all structures located in the Day Road DOD in order to ensure high quality design of development and redevelopment at the Day Road gateway to the City of Wilsonville. These standards are intended to create an aesthetically pleasing aspect for properties abutting Day Road by ensuring:
	A. Coordinated design of building exteriors, additions and accessory structure exteriors
	B. Preservation of trees and natural features
	C. Minimization of adverse impacts on adjacent properties from development that detracts from the character and appearance of the area
	D. Integration of the design of signage into architectural and site design, and
	E. Minimization of the visibility of vehicular parking, circulation and loading areas.
	It is the intent to create improved pedestrian linkages and to provide for public transit. It is also the intent of this section to encourage architectural design in relationship to the proposed land use, site characteristics and interior building layout.
(.02)	Applicability. The Day Road DOD shall apply to all properties abutting Day Road. The provisions of this section shall apply to:
	A. All new building construction
	B. Any exterior modifications to existing, non-residential buildings
	C. All new parking lots
	D. All outdoor storage and display areas
	E. All new signage
	F. All building expansions greater than 1,250 square feet.
(.03)	Exceptions. This section does not apply to the following activities:
()	A. Maintenance of the exterior of an existing industrial/employment structure such as painting to the approved color palette, reroofing, or residing with the same or similar materials
	B. Industrial/employment building expansions less than 1,250 square feet
	C. Interior remodeling
	D. Essential public facilities
	E. Existing dwellings and accessory buildings
	F. Agricultural buildings
(.04)	Review Process.
	A. Compliance with the Day Road DOD shall be reviewed as part of Stage One Preliminary Plan, Stage Two–Final Approval and Site Design Review. Such review shall be by the Development Review Board. Building expansions less

CHAPTER 4 - PLANNING AND LAND DEVELOPMENT ZONING

PAGE B – 81. Updated July 2013

Section 4.134.	Coffee Creek	Industrial	Design	Overlay	District ((CCDOD)

than 2500 square feet and exterior building modifications less than 2500 square feet may be reviewed under Class II Administrative procedures.

- B. Waivers. Under City Code [4.118(.03)], waivers to several development standards may be approved, including waivers to height and yard requirements, and architectural design standards, provided that the proposed development is equal to or better than that proposed under the standards to be waived. For example, a height waiver might be granted on a smaller site if the façade presentation was significantly enhanced, additional landscaping or open space is provided and site modifications are necessary to preserve significant trees. Waivers to the additional front yard setback for future improvements on Day Road may not be granted. [4.134(.05)(C)(1)]
- (-05) <u>Design Review Standards</u>. The DRB shall use the standards in this section together with the standards in Sections 4.400 – 4.421 to ensure compliance with the purpose of the Day Road DOD. These standards shall apply on all Day Road frontages, and on the frontage of corner lots abutting both Day Road and either Boones Ferry Road, Kinsman Road, Garden Acres Road or Grahams Ferry Road.
 - A. Natural Features. Buildings shall be sited in compliance with WC 4.171, Protection of Natural Features and Other Resources and with WC 4.600, Tree Preservation and Protection.
 - B. Building Location and Orientation: New buildings shall have at least one principal building entrance oriented towards the Day Road frontage. All building elevations fronting on Day Road or on the frontage on corner lots as described in (.05) above, shall have at least 20% glazing.

C. Setbacks:

- Front Yard: For public health and safety reasons, the front yard setback shall be 30' plus additional setback (15' minimum) to accommodate future improvements to Day Road.
- Side and rear setbacks shall be 30'. Side and rear yard setbacks may be reduced from the 30' minimum setback requirement where the setback is adjacent to industrial development subject to meeting other requirements of this section and Building Code requirements.

D. Building Height: A minimum building height of three stories, 48' is required. on the Day Road frontage and on frontages described in (.05) above. Sites may contain a combination of taller building space abutting the identified street frontages together with 1 or 2 story lab, R&D, and/or manufacturing building space on the remainder of the site. The 1 and 2-story portions of the buildings will be designed to be compatible with the taller structure's design, building materials and colors. Increased building height is encouraged, particularly in combination with site amenities such as under-structure parking, preservation of significant trees rated good or better in the arborist's report, and/or provision of trail segments or of open space areas open to the public.

CHAPTER 4 - PLANNING AND LAND DEVELOPMENT ZONING

PAGE B – 82. Updated July 2013

 Buildings shall be planned and designed to incorporate greet techniques wherever possible. Exterior Building Design: Buildings with exterior walls gree in horizontal length shall be constructed using a combination features and a variety of building materials and landscaping Walls that can be viewed from public streets or public space designed using architectural features for at least 60% of the shall incorporate architectural features and landscaping for a wall. Possible techniques include: a. Vary the planes of the exterior walls in depth and/or dire b. Vary the height of the building, so that it appears to be of 	ater than 50 feet n of architectural near the walls. s shall be wall. Other wall
 Exterior Building Design: Buildings with exterior walls gree in horizontal length shall be constructed using a combination features and a variety of building materials and landscaping Walls that can be viewed from public streets or public space designed using architectural features for at least 60% of the shall incorporate architectural features and landscaping for a wall. Possible techniques include: a. Vary the planes of the exterior walls in depth and/or direct b. Vary the height of the building, so that it appears to be of the streets of the building and the building so that it appears to be of the building and the building and	n of architectural near the walls. <mark>s shall be</mark> wall. Other wall
in horizontal length shall be constructed using a combination features and a variety of building materials and landscaping Walls that can be viewed from public streets or public space designed using architectural features for at least 60% of the shall incorporate architectural features and landscaping for a wall. Possible techniques include: a. Vary the planes of the exterior walls in depth and/or dire b. Vary the height of the building, so that it appears to be o	n of architectural near the walls. <mark>s shall be</mark> wall. Other wall
b. Vary the height of the building, so that it appears to be o	vetion
distinct massing elements.	invided into
c. Articulate the different parts of a building's facade by us	e of color
arrangement of facade elements, or a change in material	
d. Avoid blank walls at the ground floor levels. Utilize wi wall articulation, arcades, change in materials textured block or similar finished surface, landscape, or other fea impact of an otherwise bulky building.	ndows, trellises, and/or colored
e. Define entries within the architecture of the building.	
f. Incorporate, if at all possible, some of the key architectu in the front of the building into rear and side elevations v main street or residential district.	
3. Building Color: All colors shall be harmonious and compat	ible with colors
other structures in the development and the natural surround finishes must be painted. The general overall atmosphere of natural tones. Stained wood, natural stone, briek, dark alum shall be used as background colors. The use of corporate co	lings. Concrete Color must be inum finishes, c lors is permitted
provided that such colors are not patterned so as to compete attention. The use of corporate colors shall not create an ad- building itself. Corporate colors shall not violate any other o limitations within the Code.	vertisement of th
4. Building façade articulation: Both vertical and horizontal ar	ticulation is e
required. If a building is at a corner, all facades must meet t Incorporation of several of the techniques is the preferred op purpose is not to create a standard rigid solution but rather to	<mark>he requirement.</mark> <mark>>tion. The</mark>
mass in creative ways.	^y break up the
 a. Horizontal articulation: Horizontal facades shall be artice smaller units. Appropriate methods of horizontal façade include two or more of the following elements: i. change of façade materials ii. change of color iii. façade planes that are vertical in proportion 	
iv. bays and recesses	

CHAPTER 4 - PLANNING AND LAND DEVELOPMENT ZONING

PAGE B – 83. Updated July 2013

	v. breaks in roof elevation, or other methods as approved
	Building facades shall incorporate design features such as offsets, projections, reveals, and/or similar elements to preclude large expanses of uninterrupted building surfaces. Articulation shall extend to the roof.
b	Vertical Facade Articulation: The purpose is to provide articulation, interest in design and human scale to the façade of buildings through a variety of building techniques. Multi-story buildings shall express a division between base and top. Appropriate methods of vertical façade articulation for all buildings include two or more of the following elements: i. Change of material
	ii. Change of color, texture, or pattern of similar materials
	iii. Change of structural expression (for example, pilasters with storefronts spanning between at the base and punched openings above)
	iv. Belt course
	v. The division between base and top shall occur at or near the floor level
	of programmatic division
	vi. Base design shall incorporate design features such as recessed entries, shielded lighting, and/or similar elements to preclude long expanses of undistinguished ground level use
	vii. Differentiation of a building's base shall extend to a building's corners
	but may vary in height
	ilding Materials:
8	No less than 50% of the exterior exposed walls of any new building, or any expansion over 1,250 square feet, shall be constructed of noncombustible, non degradable and low maintenance construction materials such as face brick, architectural or decorative block, natural stone, specially designed pre-cast concrete panels, concrete masonry units, concrete tilt panels, or other similar materials. Metal roofs may be allowed if compatible with the overall architectural design of the building. Where an elevation of the building is not currently, or will not likely in the future, be exposed to public view, the above standard does not apply.
8	No less than 50% of the exterior exposed walls of any new building, or any expansion over 1,250 square feet, shall be constructed of noncombustible, non degradable and low maintenance construction materials such as face brick, architectural or decorative block, natural stone, specially designed pre-cast concrete panels, concrete masonry units, concrete tilt panels, or other similar materials. Metal roofs may be allowed if compatible with the overall architectural design of the building. Where an elevation of the building is not currently, or will not likely in the
<mark>a</mark> b 6Ro	No less than 50% of the exterior exposed walls of any new building, or any expansion over 1,250 square feet, shall be constructed of noncombustible, non-degradable and low maintenance construction materials such as face brick, architectural or decorative block, natural stone, specially designed pre-cast concrete panels, concrete masonry units, concrete tilt panels, or other similar materials. Metal roofs may be allowed if compatible with the overall architectural design of the building. Where an elevation of the building is not currently, or will not likely in the future, be exposed to public view, the above standard does not apply. Accessory structures visible to the publie shall be constructed of materials similar to or the same as the principal building(s) on the site. of Design:
<mark>a</mark> b	No less than 50% of the exterior exposed walls of any new building, or any expansion over 1,250 square feet, shall be constructed of noncombustible, non-degradable and low maintenance construction materials such as face brick, architectural or decorative block, natural stone, specially designed pre-cast concrete panels, concrete masonry units, concrete tilt panels, or other similar materials. Metal roofs may be allowed if compatible with the overall architectural design of the building. Where an elevation of the building is not currently, or will not likely in the future, be exposed to public view, the above standard does not apply. Accessory structures visible to the publie shall be constructed of materials similar to or the same as the principal building(s) on the site.

CHAPTER 4 - PLANNING AND LAND DEVELOPMENT ZONING

PAGE B – 84. Updated July 2013

architectural design of the building shall incorporate design features which screen, contain and conceal all heating, ventilation, air conditioning units, trash enclosures, dumpsters, loading docks and service yards. Such screening shall blend visually with the related structure.
7. Pedestrian Walkways:
 A continuous pedestrian walkway shall be provided from the primary entrance to the sidewalk along Day Road for access to building entrances and to transit facilities. B. Walkways from parking areas to building entrances shall be at least six (6)
feet in width, and shall be separated from moving vehicles. Walkways shall be distinguished from vehicular areas through the use of special pavers, bricks, scored concrete or similar materials providing a clear demarcation between pedestrian and vehicular traffie. c. Buildings shall be connected with onsite walkways at least six (6) feet in
width.
8. Community Amenities: Community amenities such as patio seating, water features, art work or sculpture, clock towers, pedestrian plazas with park benches, connections to area trails, parks and open spaces, and similar amenities are strongly encouraged.
9. <u>Lighting and Flag Poles: All lighting shall be shielded and directed interior to</u> the site, including parking lot lighting. Lighting shall not spill over onto adjacent properties. Light poles, light fixtures and flagpoles shall conform to the City's Outdoor Lighting Standards. Flagpoles shall not exceed 40' in height.
10. Signage: Signage shall include a monument sign on the Day Road frontage identifying the industrial/business park and buildings therein. Each building may have wall signage, and such other directional and informational signage as allowed by WC 4.156.05, 4.156.08, and 4.156.09. Pole signs are prohibited. The design of signage must be integrated into the overall architectural and site design for the project. [Amended by Ord. No. 704, 6/18/12]
11. Parking: Employee parking shall be located at the rear of the building, or in courtyard parking areas between buildings. If no other option is available due to site limitations, then employee parking may be located to the side of buildings. Time and number limited visitor parking is allowed at the front of the building. Within a Stage I master plan, employee parking may be combined in a shared facility or facilities with mutual use agreements. Any parking areas visible from Day Road shall be sereened from view with broadleaf evergreen or coniferous shrubbery and/or architectural walls or berms.
(.06) Infill construction. The following general rules shall be followed when constructing a new building adjacent to existing industrial/employment buildings built under the Day Road DOD. Adjacent includes buildings north of Day Road built under the Day Road DOD.

CHAPTER 4 - PLANNING AND LAND DEVELOPMENT ZONING

PAGE B – 85. Updated July 2013

A. Proportions and Façade: The average height and width of the surrounding buildings determines a general set of proportions for an infill structure or the bays of a larger structure. The infill building shall fill the entire space and reflect the characteristic rhythm of facades along Day Road. If the site is large, the mass of the façade must be broken into a number of smaller bays to maintain a rhythm similar to the surrounding buildings.
B. Composition: The composition of the infill façade (i.e. the organization of its parts) shall be similar to surrounding buildings. Rhythms that carry throughout the block, such as window and door spacing, shall be similar to those on surrounding facades.
C. Detailing/Textures: Infill architecture shall reflect some of the detailing of surrounding buildings in window shapes, cornice lines, brick or stone work, etc. Textures of exterior surfaces shall be reflected in the design of new buildings.
D. Materials: An infill façade shall be composed of materials similar to adjacent facades. The new building(s) shall not standout from existing buildings.
E. Color: All colors shall be harmonious and compatible with colors of other structures in the development and the natural surroundings.
F. Setbacks: Setbacks for new buildings shall be an average of the setbacks of the two adjacent buildings built under the Day Road DOD, or if none exist, shall meet the setback requirements of the Day Road DOD. Rear yard setbacks may be reduced from the 30' minimum setback requirement in Section 4.135(.06)(D) where the setback is adjacent to industrial development subject to meeting Building Code requirements. Front yard setbacks must include additional setback (15' minimum) to accommodate future improvements to Day Road.
G. Building Height: A minimum building height of three stories, 48' is required on
the Day Road frontage and on frontages described in (.05) above. Sites may contain a combination of taller building space abutting the identified street frontages together with 1 or 2 story lab, R&D, and/or manufacturing building space on the remainder of the site. The 1 and 2-story portions of the buildings will be designed to be compatible with the taller structure's design, building materials and colors. Increased building height is encouraged, particularly in combination with site amenities such as under structure parking, preservation of significant trees rated good or better in the arborist's report, and/or provision of trail segments or of open space areas open to the publie.
H. Lighting and Flag Poles: All lighting shall be shielded and directed interior to the
site, including parking lot lighting. Lighting shall not spill over onto adjacent properties. Light poles, light fixtures and flagpoles shall conform to the City's Outdoor Lighting Standards. Flagpoles shall not exceed 40' in height.

NEW CODE revision of wilsonville code section 4.134

The Day Road Design Overlay District in Section 4.134 of the Wilsonville Code is proposed to be repealed and replaced with a new Section 4.134 as drafted below.

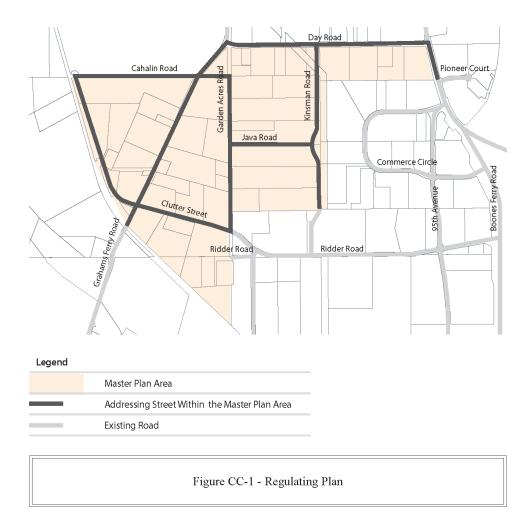
Section 4.134 Coffee Creek Industrial Design Overlay District

- (.01) <u>Purpose</u>. The Coffee Creek Industrial Design Overlay District (Coffee Creek DOD) is an overlay district within the Planned Development Industrial - Regionally Significant Industrial Area (RSIA) Zone Section 4.135.5. It is the purpose of this Coffee Creek DOD is to implement the Coffee Creek Industrial Area Master Plan (2007) by establishing standards for street design and connectivity, site design and circulation, building form, and building architecture and landscape for all development located within the master plan area. These standards are intended to result in:
 - A. An industrial district featuring cohesive and high-quality site, landscape, and building design that is well integrated with adjacent streetscapes and other public spaces.
 - B. A multi-modal transportation network accommodating pedestrians, bicyclists, transit riders, motorists, and freight in the context of a modern light industrial district.
 - C. Preservation of trees and natural features.
 - D. Minimization of adverse impacts to adjacent properties from development that detracts from the character and appearance of the area.
 - E. Minimization of the off-site visibility of vehicular parking, circulation and loading areas.
 - F. Creation of a pleasant and functional industrial district for employees and visitors.
 - G. A predictable and timely process for reviewing light industrial development applications.
- (.02) <u>Applicability</u>. The Coffee Creek DOD shall apply to all properties within the Coffee Creek Industrial Area Master Plan as shown in Figure CC-1. Regulating Plan. The provisions of this section shall apply to:
 - A. All new building construction.
 - B. Any exterior modifications to existing, non-residential buildings, subject to 4.134(.03). Exceptions.
 - C. All new paved parking lots.

- D. All new outdoor storage and display areas.
- E. All new signage.
- F. All building expansions greater than 1,250 square feet.
- G. Landscaping and other site improvements associated with A. through F. above.
- (.03) <u>Exceptions</u>. This section does not apply to the following:
 - A. Maintenance of the exterior of an existing industrial/employment structure, such as painting to the approved color palette, reroofing, or residing with the same or similar materials.
 - B. Industrial/employment building expansions less than 1,250 square feet.
 - C. Interior remodeling.
 - D. Essential public facilities.
 - E. Maintenance of existing dwellings and accessory buildings.
 - F. Maintenance agricultural buildings.
- (.04) <u>Uses that Are Typically Permitted</u>. The uses permitted shall be governed by Section 4.135.5(.03).
- (.05) <u>Prohibited Uses</u>. The uses prohibited shall be governed by Section 4.135.5(.04).
- (.06) Overview of Coffee Creek DOD Standards.
 - A. Section 4.134(.08). Regulating Plan. The Regulating Plan organizes all existing and future streets and shared-use paths within the Coffee Creek Industrial Area into a hierarchy of Addressing Streets, Supporting Streets and Through Connections.
 - B. Section 4.134(.09). Connectivity Standards. New Supporting Streets and Through Connections are required within the Coffee Creek Master Plan Area to meet Connectivity Requirements as shown on Figure CC-4. Connectivity Standards Diagram.
 - C. Section 4.134(.10). Development Standards. The Development Standards Table provides an overview of all applicable Development Standards. The development standards for any given parcel are determined by the existing or future street or shared-use path type on which the parcel fronts, as detailed in Table –CC-1. Development Standards Table.
 - D. Section 4.134(.09). Street Types. The Street Types specify the cross sections for each of the street and shared-use path types within the Regulating Plan. These cross section specifications are applicable to both existing and proposed new streets. A range of cross sections for Supporting Streets and Through Connections

is permitted and detailed in Figures CC-2 - Supporting Streets, and CC-3 - Through Connections.

- E. Section 4.134(.10). Coffee Creek FBC Development Standards. Areas bounded by new Supporting Streets and Through Connections are designated as Parcels and are required to comply with Development Standards governing site design, building orientation and frontage. The development standards for site design, building façade and landscape design are intended to work in tandem with the street types to create a cohesive and unified public realm.
- F. Pattern Book. The Wilsonville Pattern Book for Coffee Creek Industrial Area provides supplemental design guidelines, which are intended to allow additional design flexibility than the Development Standards while satisfying the purpose of the Coffee Creek DOD.
- G. Adjustments to Development Standards may be granted by the Planning Director for quantifiable provisions, as noted in Tables CC-1 though CC-4, if the Planning Director finds that the adjusted Development Standard will perform as well as the Development Standard.
- (.07) <u>Review Process</u>. Development applications shall follow the application review process described in:
 - A. Section 4.197. Zone Changes and Amendments.
 - B. Section 4.140. Planned Development Regulations.
 - C. Section 4.035(.03). Class II Administrative Review.
- (.08) <u>Coffee Creek DOD Regulating Plan</u>, Figure CC-1. Regulating Plan
 - A. Components of the Regulating Plan Map
 - 1. Addressing Streets. Existing and planned streets within the Regulating Plan Area are called Addressing Streets and include Cahalin Road, Day Road, Clutter Street, Ridder Road, Grahams Ferry Road, Garden Acres Road, and Kinsman Road, Java Road and Tonquin Road.
 - 2. Master Plan Area. Land area identified as "Master Plan Area" on Figure CC-1. Regulating Plan is subject to additional Connectivity Standards as detailed in Figure CC-4. Connectivity Standards, and Table CC-1.
 - 3. Access Zone. New streets and new shared use paths shall intersect with Addressing Streets within the Access Zone. Outside of the Access Zone, only non-vehicular shared use paths may intersect with the Addressing Street.



(.09) Coffee Creek Connectivity Standards

- A. Supporting Streets and Through Connections, Figure CC-1. Regulating Plan. Within the land area bounded by Addressing Streets, called Master Plan Area, connectivity is required to be provided through new local streets and shared use paths. The location, alignment and cross-section of required local streets and shared-use paths is flexible, as long as they comply with spacing and minimum cross section standards. New connections may be one of the following two Types:
 - 1. Supporting Streets. Supporting Streets are new local streets. They may be public rights-of-way or public easements. They shall meet the Development Standards set out in Figure CC-2. Supporting Streets.
 - 2. Through Connections. Through Connections are new streets or multi-use paths, or streets that combine characteristics of local streets and multi-use paths. They may be public rights-of-way or public easements. They shall meet the Development Standards set out in Figure CC-3. Through Connections.

- B. Minimum spacing. See Figure CC-4. Connectivity Standards Diagram and Table CC-1. Development Standards.
- C. Access Zone. The Access Zone is defined by City access management spacing standards. Parcel Access is not permitted from any Addressing Street within 150 feet of an intersection of existing or planned Addressing Streets. See Figure CC-4. Connectivity Standards.

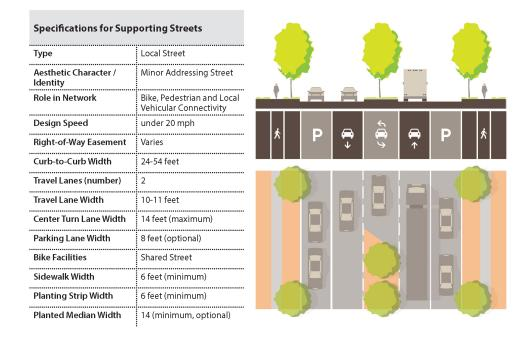


Figure CC-2 - Supporting Streets Connectivity Standards

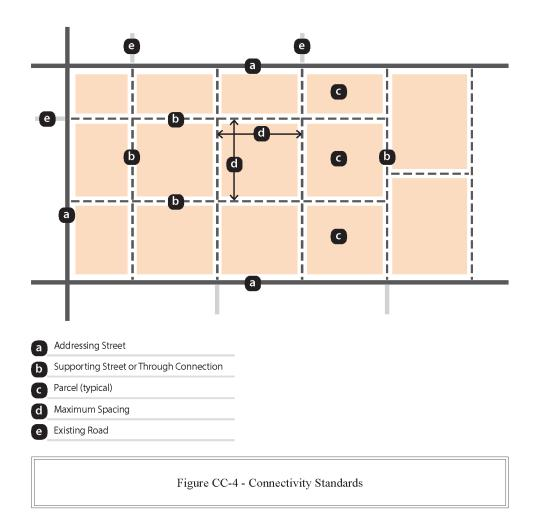
Specifications for Through Connections

Туре	Local Street	
Aesthetic Character / Identity		WHERE SHARE
Role in Network	Bike, Pedestrian, Local Vehicular Connectivity	
Design Speed	under 20 mph	
Right-of-Way Ease- ment	Varies	Ŕ.
Curb-to-Curb Width	Varies	P
	Optional	
Travel Lane Width	12 feet (maximum)	
Center Turn Lane Width	NA	
Parking Lane Width	8-30 feet (optional; head-in, diagonal or parallel parking, or a combination, permit- ted,)	
Bike Facilities	Shared Street or Shared-Use Path	
Sidewalk Width	5 feet (minimum) each side or	
	10 feet (minimum) one side or	
	10 feet (minimum) no travel lane	
Planting Strip Width	6 feet (minimum)	
Planted Median Width	NA	



ĥ

Ŕ



(.10) <u>Development Standards Table</u>.

- A. Site Design
 - 1. Applicability. Areas bounded by Addressing Streets, Supporting Streets and Through-Parcel Connections shall be designated as a Parcel and subject to the Development Standards in Table CC-1 Development Standards.

Table CC -1: Development Standards			
	Addressing Streets	Supporting Streets	Through Connections
A. Street Design and Connectivity			
General	The following Development Standards are adjustable: • Connection Spacing, 20%		

Table CC -1: Development Standards				
	Addressing Streets	Supporting Streets	Through Connections	
A. Street Design and	A. Street Design and Connectivity			
Connection Spacing	Not applicable, Addressing Streets exist or are planned	600-feet, maximum, centerline to centerline Exact location and alignment may vary by 50 feet maximum in either direction, provided that the Supporting Street or Through Connection intersects with Addressing Streets at nearest existing or planned intersection		
Connection Type	Addressing Streets are Day Road, Boones Ferry Road, Grahams Ferry Road, Cahalin Road, Garden Acres Road, Clutter Street, Ridder Road, and Java Road.	Supporting Street are those meeting Specifications, Figure CC- 2. Supporting Streets may be multimodal or used exclusively for bicycle and pedestrian access	Through Connection are those meeting Specifications, Figure CC- 3. Through Connections may be multimodal or used exclusively for bicycle and pedestrian access	
Connection Hierarchy and Primary Frontage	If one of the streets or connections bounding a parcel is an Addressing Street, the Addressing Street shall be the Primary Frontage. If none of the bounding streets or connections is an Addressing Street, a Supporting Street. shall be the Primary Frontage. See Figure CC-5.			

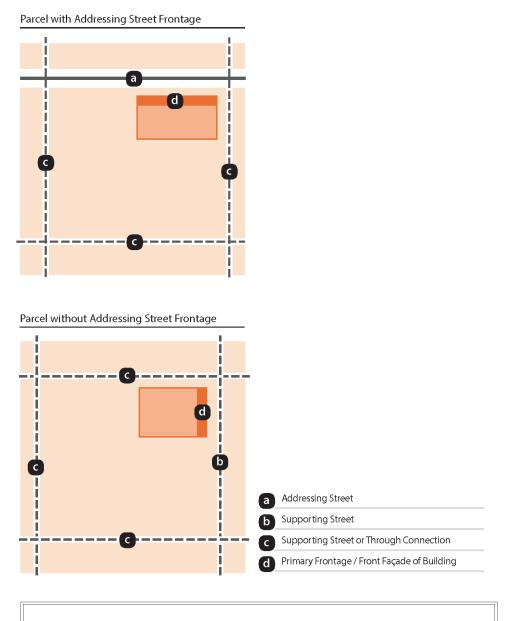


Figure CC-5 - Connection Hierarchy and Primary Frontage

Table CC - 2: Development Standards			
	Addressing Streets	Supporting Streets	Through Connections
B. District-Wide Planning and Landscaping			
General	 The following provisions apply: 4.610.10 for tree removal, relocation or replacement. 4.610.10(.01)(C.) for consideration of development alternatives to preserve wooded areas & trees. 		

-

Table CC-3: Development Standards			
	Addressing Streets	Supporting Streets	Through Connections
C. Site Design		1	
Applicability	Areas bounded by Addressing Streets, Supporting Streets, and Through Connections shall be designated as a Parcel and subject to the Development Standards for Site Design.		
1. Parcel Access			
General	 Unless noted otherwise below, the following provisions apply: 4.177(.02) for street design; 4.177(.03) to (.10) for sidewalks, bike facilities, pathways, transit improvements, access drives & intersection spacing. The following Development Standards are adjustable: Parcel Driveway Spacing: 20% Parcel Driveway Width: 10% 		
Parcel Driveway Access	Not applicable	Limited by connection spacing standards Parcel Driveway Access may be employed to meet required connectivity, if it complies with Supporting Street Standards for Connection Spacing and Connection Type, see Figure CC-6. Subject to approval by City Engineer	Limited by connection standards for motorized vehicle access. Parcel Driveway Access may be employed to meet required connectivity, if it complies with Through Connection Standards for Connection Spacing and Connection Type, see Figure CC-6. Subject to approval by City Engineer
Parcel Driveway Spacing	Not applicable	150-feet, minimum See Figure CC-6	150-feet, minimum See Figure CC-6
Parcel Driveway Width	Not applicable	24-foot, maximum or complies with Supporting Street Standards	24-foot, maximum or complies with Through Connection Standards
2. Parcel Pedestrian Access			

	Table CC-3: De	velopment Standards			
Addressing Streets Supporting Streets Through Connection					
C. Site Design		1	1		
General	Unless noted otherwise below, • 4.154(.01) for separated street ROW & open spa • 4.167(.01) for points of	d & direct pedestrian connection			
Parcel Pedestrian Access Spacing	No restriction				
Parcel Pedestrian Access Width	8 feet wide minimum				
Parcel Pedestrian Access to Transit	Provide separated & direct ped entrances, street ROW & open		unsit stops and parking,		
3. Parcel Frontage					
Parcel Frontage, Defined	perpendicular Supporting Str	ned by the linear distance betweets and Through-Parcel Conne segment of a street, Parcel Frond.	ections. Where Parcel		
Parcel Frontage Occupied by a BuildingA minimum of 50% of the Parcel Frontage shall be occupied by a building. The maximum Parcel Frontage occupied by a building shall be limited only by required side yard setbacks.No minimum					
4. Parking Locatio	on and Design	1			
General Unless noted otherwise below, the following provisions apply: • Section 4.155 (03) Minimum and Maximum Off-Street Parking Requiremen • Section 4.155 (04) Bicycle Parking • Section 4.155 (06) Carpool and Vanpool Parking Requirements • Section 4.156 (06) Carpool and Vanpool Parking Requirements • Section 4.176 for Parking Perimeter Screening and Landscaping - permits th parking landscaping and screening standards as multiple options The following Development Standards are adjustable: • Parking Location and Extent: up to 20 spaces permitted on an Addressing St		eet Parking Requirements: quirements andscaping - permits the iple options			
and Extent bay of parking, 16 spaces, between right-of-way of between right-of-		Parking is permitted between right-of-way of Through Connection and building.			
right-of-way of an Addressing right-of-way of a Supp		15-feet minimum from the right-of-way of a Supporting Street.			

Table CC-3: Development Standards				
	Supporting Streets	Through Connections		
C. Site Design				
Parking Lot Sidewalks	Where off-street parking areas are designed for motor vehicles to overhang beyond curbs, sidewalks adjacent to the curbs shall be increased to a minimum of seven (7) feet in depth.	Where off-street parking area vehicles to overhang beyond to the curbs shall be increased feet in depth.	curbs, planted areas adjacent	
Parking Perimeter Screening and Landscaping	Supporting Streets by means of following: a. General Landscape Standard b. Low Berm Standard, 4.176(of a perpendicular Supportin	 Screen parking area from view from Addressing Streets and Supporting Streets by means of one or more of the following: a. General Landscape Standard, 4.176(.02)(C.) b. Low Berm Standard, 4.176(.02)(E), except within 50 feet of a perpendicular Supporting Street or Through Connection as measured from the centerline. 		

	Table CC-3: De	evelopment Standards	
	Addressing Streets	Supporting Streets	Through Connections
C. Site Design	1		
Off-Street Loading Berth	One loading berth is permitted on the front façade of a building facing an Addressing Street. The maximum dimensions for a loading are sixteen (16) feet wide and eighteen (18) feet tall. A clear space thirty-five (35) feet, minimum is required in front of the loading berth. The floor level of the loading berth shall match the main floor level of the primary building. No elevated loading docks or recessed truck wells are permitted. Access to a Loading Berth facing an Addressing Street may cross over, but shall not interrupt or alter, a required pedestrian path or sidewalk. All transitions necessary to accommodate changes in grade between access aisles and the loading berth shall be integrated into adjacent site or landscape areas. Architectural design of a loading berth on an Addressing Street shall be visually integrated with the scale, materials, colors, and other design elements of the building.	No limitation. Shall meet mi Subsection 4.155 (.05).	nimum standards in
Carpool and Vanpool Parking	No limitation		
5. Grading and Ret	taining Walls		
General	The following Development Standards are adjustable: • Retaining Wall Design: 20%		
Maximum height	Where site topography requires adjustments to natural grades, landscape retaining walls shall be 48-inches tall maximum. Where the grade differential is greater than 30-inches, retaining walls may be stepped.		
Required Materials	Materials for retaining walls shall be unpainted cast-in-place, exposed-aggregate, or board- formed concrete; brick masonry; stone masonry; or industrial-grade, weathering steel plate.		

Table CC-3: Development Standards			
	Addressing Streets	Supporting Streets	Through Connections
C. Site Design	1	1	1
Retaining Wall Design	Retaining walls longer than 50 linear feet shall introduce a 5-foot, minimum horizontal offset to reduce their apparent mass.		
6. Planting			
General	Unless noted otherwise below, • 4.176.02 Landscaping	the following provisions apply and Screening Standards	:
Landscaping Standards Permitted	General Landscape Standard, 4.176(.02)(C.) Low Berm Standard, 4.176(. 02)(G.), except within 50 feet of a perpendicular Supporting Street or Through Connection as measured from the centerline	.02)(C.)Landscape Standard, 4.176(.02)(D.)Berm Standard, 4.176(.Screen loading areas with High Wall Standard, 4.176(.02).), except within 50 feet(F.), and High Screen Landscaping Standard, 4.176(.02)erpendicular Supporting or Through Connection asured from the(E.)	
7. Location and Sci	reening of Utilities and Service	S	
General	 Unless noted otherwise below, the following provisions apply: Section 4.179. Mixed Solid Waste and Recyclables Storage in New Multi-Unit Residential and Non-Residential Buildings 		
Location and Visibility	Site and building service, utility equipment, and outdoor storage of garbage, recycling, or landscape maintenance tools and equipment is not permitted	Site and building service, utility equipment, and outdoor storage of garbage, recycling, or landscape maintenance tools and equipment is not permitted within the setback	No limitation
Required Screening	Not permitted	High Screen Landscaping Sta High Wall Standard, 4.176(.0	andard, 4.176(.02)(F.) and/ or 2)(G.)

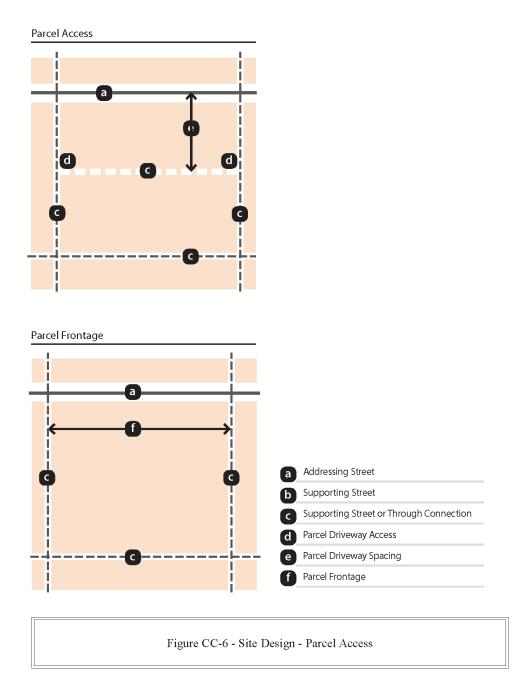
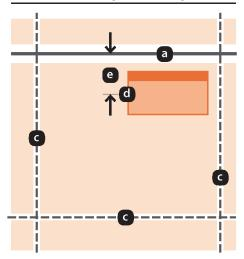


	Table CC-4: Development Standards						
	Addressing Streets Supporting Streets Through Connections						
D. Building Design	1						
1. Building Orientat	ion						
Front Façade	 Buildings shall have one designated front façade and two designated side façades. If one of the streets or connections bounding a parcel is an Addressing Street, the front façade of the building shall face the Addressing Street. If two of the streets or connections bounding a parcel are Addressing Streets, the front façade of the building may face either Addressing Street, except when one of the Addressing Streets is Day Road. If none of the bounding streets or connections is an Addressing Street, the front façade of the building streets or connections is an Addressing Street, the front façade of the building streets or connections is an Addressing Street, the front façade of the building streets or connections is an Addressing Street, the front façade of the building shall face a Supporting Street. 						
2. Primary Building	Entrance						
General	The following Development Standards are adjustable: Required Canopy: 10% Transparency: 20% 						
Accessible Entrance	The Primary Building Entrance shall be visible from, and accessible to, an Addressing Street (or a Supporting Street if there is no Addressing Street frontage). A continuous pedestrian pathway shall connect from the sidewalk of an Addressing Street to the Primary Building Entrance with a safe, direct and convenient path of travel that is free from hazards and provides a reasonably smooth and consistent surface consistent with the requirements of Americans with Disabilities Act (ADA)						
Location	150-feet, maximum from right-of-way of an Addressing Street, see Figure CC-7.150-feet, maximum from right-of-way of a Supporting Street, if there is no Addressing Street Frontage, see Figure CC-7.						
Visibility	Direct line of sight from an	Addressing Street to the Pr	rimary Building Entrance.				
Accessibility	Safe, direct, and convenient p	ath from adjacent public sidew	valk.				
Required Canopy	Protect the Primary Building Entrance with a canopy with a minimum vertical clearance of 15-feet and an all-weather protection zone that is 8-feet deep, minimum and 12-feet wide, minimum.						
Transparency	Walls and doors of the Primary Building Entrance shall be a minimum of 65% transparent.						
Lighting	The interior and exterior of the Primary Building Entrance shall be illuminated to extend the visual connection between the sidewalk and the building interior from day to night. Pathway lighting connecting the Primary Building Entrance to the adjacent sidewalk on an Addressing Street shall be scaled to the needs of the pedestrian. Comply with Outdoor Lighting, 4.199						
3. Overall Building	Massing						

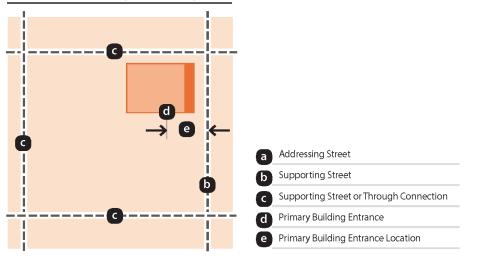
Table CC-4: Development Standards			
	Addressing Streets	Supporting Streets	Through Connections
D. Building Design	1		
General	The following Development S • Required Minimum • Ground Floor Height • Base, Body, and Top • Base Design: 10% • Top Design: 10%	Height: 10% t: 10%	
Front Setback	30-feet, minimum, except as provided below	30 feet maximum	30 feet maximum
Allowance of Primary Building Entrance	 Where the Primary Building Entrance is located on an Addressing Street it may extend into the required front yard setback by 15- feet maximum provided that: a. It has a two-story massing with a minimum height of 24- feet; b. The Parcel Frontage on the Addressing Street is limited to 100-feet; c. The building extension is 60% transparent, minimum; d. The entrance is protected with a weather-protecting canopy with a minimum vertical clearance of 15- feet; and e. The standards for site design and accessibility are met. 	Not applicable	Not applicable
Required Minimum Height	30-feet minimum.		
Ground Floor Height	The Ground Floor height shall measure 15-feet, minimum from finished floor to finished ceiling (or 17.5-feet from finished floor to any exposed structural member).		

	Table CC-4: De	velopment Standards			
Addressing Streets Supporting Streets Through Connections					
D. Building Design			1		
Base, Body, and Top Dimensions					
Base Design	 The design of the building Base shall: a. Use a material with a distinctive appearance, easily distinguished from the building Body expressed by a change in material, a change in texture, a change in color or finish; b. Create a change in surface position where the Base projects beyond the Body of the building by 1 -1/2 -inches, minimum; and/ or c. Low Berm Landscape Standard, 4.176(.02)(E). 		ture, a change in color or		
Top Design	Body expressed by a chan finish; and/ orb. Create a change in surface	o shall: nctive appearance, easily disti- ge in material, a change in text	ture, a change in color or ets beyond, or recesses		
Required Screening of Roof-mounted Equipment	Screen roof-mounted equipment with architectural enclosures using the materials and design of the building Body and/ or the building Top. No roof-mounted equipment shall be visible from an Addressing Street or Supporting Street.				

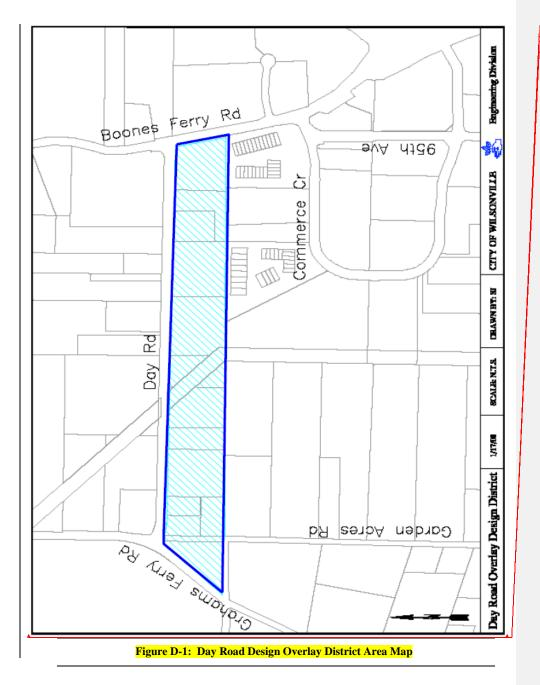


Parcel with Addressing Street Frontage

Parcel without Addressing Street Frontage







Section 4.134. Coffee Creek Industrial Design Overlay District (CCDOD)

CHAPTER 4 - PLANNING AND LAND DEVELOPMENT ZONING

PAGE B – 87. Updated July 2013 Formatted: Highlight Formatted: Highlight

maintained from the planned rights-of-way shown on any adopted City street plan.

- D. Rear and Side Yard Setback: Thirty (30) feet. Structures on corner or through lots shall observe the minimum rear and side yard setbacks on both streets. Setbacks shall also be maintained from the planned rights-of-way shown on any adopted City street plan.
- E. No setback is required when side or rear yards abut on a railroad siding.
- F. Corner Vision: Corner lots shall have no sight obstruction to exceed the vision clearance standards of Section 4.177.
- G. Off-Street Parking and Loading: As provided in Section 4.155.
- H. Signs: As provided in Sections 4.156.01 through 4.156.11. [Amended by Ord. No. 704, 6/18/12]

[Section 4.135 amended by Ordinance No. 574, 11/1/04.]

Section 4.135.5: Planned Development Industrial – Regionally Significant Industrial Area

- (.01) <u>Purpose</u>. The purpose of the PDI-RSIA Zone is to provide opportunities for regionally significant industrial operations along with a limited and appropriate range of related and compatible uses; to provide the flexibility to accommodate the changing nature of industrial employment centers, to protect industrially zoned lands for industrial uses, primarily in those areas near significant transportation facilities for the movement of freight and to facilitate the redevelopment of under-utilized industrial sites.
- (.02) The PDI-RSIA Zone shall be governed by Section 4.140, Planned Development Regulations, and as otherwise set forth in this Code.
- (.03) <u>Uses that are typically permitted</u>:
 - A. Wholesale houses, storage units, and warehouses.
 - B. Laboratories, storage buildings, warehouses, and cold storage plants.
 - C. Assembly of electrical equipment, including the manufacture of small parts.
 - D. The light manufacturing, simple compounding or processing packaging, assembling and/or treatment of products, cosmetics, drugs, and food products, unless such use is inconsistent with air pollution, excess noise, or water pollution standards.
 - E. Office Complexes-Technology (as defined in Section 4.001).
 - F. Experimental, film or testing laboratories.
 - G. Storage and distribution of grain, livestock feed, provided dust and smell is effectively controlled.
 - H. Motor vehicle service facilities complementary or incidental to permitted uses.

CHAPTER 4 - PLANNING AND LAND DEVELOPMENT ZONING

PAGE B – 92. Updated July 2013

- I. Any use allowed in a PDC Zone or any other light industrial uses provided that any such use is compatible with industrial use and is planned and developed in a manner consistent with the purposes and objectives of Sections 4.130 to 4.140 and is subject to the following criteria:
 - 1. Service Commercial (defined as professional services that cater to daily customers such as financial, insurance, real estate, legal, medical or dental offices) shall not exceed 3000 square feet of floor space in a single building or 20,000 square feet of combined floor area within a multiple building development.
 - 2. Office Use (as defined in Section 4.001) shall not exceed 20% of total floor area within a project site.
 - 3. Retail uses not to exceed 3000 square feet of indoor and outdoor sales, service, or inventory storage area for a single building or 20,000 square feet of indoor and outdoor sales, service or inventory storage area for multiple buildings.
 - 4. Combined uses under I.1 and 3. above shall not exceed a total of 3000 square feet of floor area in a single building or 20,000 square feet of combined floor area within a multi-building development.
- J. Residential uses shall not exceed 10% of total floor area.
- K. Accessory uses, buildings and structures customarily incidental to any of the aforesaid principal permitted uses.
- L. Temporary buildings or structures for uses incidental to construction work, which buildings or structures shall be removed upon completion or abandonment of the construction work.
- M. Expansion of a building, structure or use approved prior to October 25, 2004 of up to 20% additional floor area and/or 10% additional land area.
- N. Other similar uses which in the judgment of the Planning Director are consistent with the purpose of the PDI-RSIA Zone.

(.04) Prohibited uses.

- A. Retail operations exceeding 3,000 square feet of area for sales, service area or storage area for retail inventory in a single building, or 20,000 square feet of sales, service or storage area for multiple buildings, except training facilities whose primary purpose is to provide training to meet industrial needs.
- B. Any use or activity that violates the performance standards specified in Subsection 4.135.5(.06), below.
- (.05) Block and Access Standards. The PDI-RSIA Zone shall be subject to:
 - A. The same block and access standards as the PDC Zone [Section 4.131(.02) and (.03)] for properties located outside of the Coffee Creek Industrial Design Overlay District; or

CHAPTER 4 - PLANNING AND LAND DEVELOPMENT ZONING

PAGE B – 93. Updated July 2013

B. The access and block size standards in Section 4.134 for those properties located within the Coffee Creek Industrial Design Overlay District.

- (.06) <u>Performance Standards</u>. The following performance standards apply to all industrial properties and sites within the PDI-RSIA Zone, and are intended to minimize the potential adverse impacts of industrial activities on the general public and on other land uses or activities. They are not intended to prevent conflicts between different uses or activities that may occur on the same property or site.
 - A. All uses and operations except storage, off-street parking, loading and unloading shall be confined, contained and conducted wholly within completely enclosed buildings, unless outdoor activities have been approved as part of Stage II, Site Design or Administrative Review.
 - B. Vibration: Every use shall be so operated that the ground vibration inherently and recurrently generated from equipment other than vehicles is not perceptible without instruments at any boundary line of the property or site on which the use is located.
 - C. Emission of odorous gases or other odorous matter in quantities detectable at any time and at any point on any boundary line of the property or site on which the use is located are prohibited.
 - D. Any open storage shall comply with the provisions of Section 4.176 and this Section.
 - E. No building customarily used for night operation, such as a bakery, bottling and distribution plant or other similar use, shall have any opening, other than stationary windows or required fire exits, within one hundred (100) feet of any residential district and any space used for loading or unloading commercial vehicles in connection with such an operation shall not be within one hundred (100) feet of any residential district.
 - F. Heat and Glare.
 - 1. Operations producing heat or glare shall be conducted entirely within an enclosed building.
 - 2. Exterior lighting on private property shall be screened, baffled, or otherwise directed away from adjacent residential properties. This is not intended to apply to street lighting.
 - G. Dangerous Substances: Any use which involves the presence, storage or handling of any explosive, nuclear waste product or any other substance in a manner which would cause a health or safety hazard on any adjacent land use or site shall be prohibited.
 - H. Liquid and Solid Wastes:
 - 1. Any storage of wastes which would attract rodents or insects or otherwise create a health hazard shall be prohibited.

PAGE B – 94. Updated July 2013 Formatted: DC(A.), Indent: Left: 0", First line: 0", Space Before: 0 pt, Tab stops: Not at 3.39"

Deleted: the same block and access standards as the PDC Zone [Section 4.131(.02) and (.03)]

- 2. Waste products which are stored outside shall be concealed from view from any property line by a sight-obscuring fence or planting as required by Section 4.176.
- 3. No connection with any public sewer shall be made or maintained in violation of applicable City or State standards.
- 4. No wastes conveyed shall be allowed to or permitted, caused to enter, or allowed to flow into any public sewer in violation of applicable City or State standards.
- 5. All drainage permitted to discharge into a street gutter, caused to enter or allowed to flow into any pond, lake, stream or other natural water course shall be limited to surface waters or waters having similar characteristics as determined by the City, County, and State Department of Environmental Quality.
- 6. All operations shall be conducted in conformance with the city's standards and ordinances applying to sanitary and storm sewer discharges.
- I. Noise: Noise generated by the use, with the exception of traffic uses from automobiles, trucks and trains, shall not violate any applicable standards adopted by the Oregon Department of Environmental Quality and W.C. 6.204 governing noise control in the same or similar locations. [Amended by Ord. 631, 7/16/07]
- J. Electrical Disturbances. Except for electrical facilities wherein the City is preempted by other governmental entities, electrical disturbances generated by uses within the PDI-RSIA Zone which interfere with the normal operation of equipment or instruments within the PDI-RSIA Zone are prohibited. Electrical disturbances which routinely cause interference with normal activity in abutting residential uses are also prohibited.
- K. Discharge Standards: There shall be no emission of smoke, fallout, fly ash, dust, vapors, gases or other forms of air pollution that may cause a nuisance or injury to human, plant or animal life or to property. Plans for construction and operation shall be subject to the recommendations and regulations of the State Department of Environmental Quality. All measurements of air pollution shall be by the procedures and with equipment approved by the State Department of Environmental Quality or equivalent and acceptable methods of measurement approved by the City. Persons responsible for a suspected source of air pollution upon request of the City shall provide quantitative and qualitative information regarding the discharge that will adequately and accurately describe operation conditions.
- L. Open burning is prohibited.
- M. Storage.
 - 1. Outdoor storage must be maintained in an orderly manner at all times.
 - 2. Outdoor storage areas shall be gravel surfaced or better and shall be sufficient for the materials being handled and stored. If a gravel surface is not sufficient to meet the performance standards for the use, the area shall be suitably paved.

CHAPTER 4 - PLANNING AND LAND DEVELOPMENT ZONING

PAGE B – 95. Updated July 2013

- 3. Any open storage that would otherwise be visible at the property line shall be concealed from view at the abutting property line by a sight obscuring fence or planting not less than 6' in height.
- N. Landscaping.
- 1. Unused property, or property designated for expansion or other future use shall be landscaped and maintained as approved by the Development Review Board. Landscaping for unused property disturbed during construction shall include such materials as plantings of ornamental shrubs, lawns, native plants, and mowed, seeded fieldgrass.
- 2. Contiguous unused areas of undisturbed fieldgrass may be maintained in their existing state. Large stands of invasive weeds such as Himalayan blackberry, English ivy, cherry laurel, reed canary grass or other identified invasive species shall be removed and/or mowed at least annually to reduce fire hazard. These unused areas, located with a phased development project or a future expansion cannot be included in the area calculated to meet the landscape requirements for the initial phase(s) of the development.
- 3. Unused property shall not be left with disturbed soils that are subject to siltation and erosion. Any disturbed soil shall be seeded for complete erosion cover germination and shall be subject to applicable erosion control standards.

(.07) Other Standards.

- A. Lot Size:
 - 1. Parcels less than 50 acres in size at the time of adoption of this amended Section: Land divisions may occur in conformance with an approved Master Plan consistent with the requirements of this section. No lot size limit, save and except as shall be consistent with the other provisions of this code.
 - 2. Parcels 50 acres or greater in size existing on October 25, 2004 may be divided into any number of parcels or lots pursuant to an approved Master Plan provided that at least one lot or parcel of at least 50 acres in size remains. Provided further however, at least forty percent (40%) of the lot or parcel so created has been developed or planned for industrial uses and associated accessory uses and no portion has been developed or planned for the uses listed in Section 4.135.5(03)(I.)(1.) through (3).
 - 3. Uses not subject to the foregoing lot size provisions:
 - a. Public facilities and services
 - b. Separation of a lot or parcel in order to protect a natural resource, to provide a public amenity, or to implement a remediation plan for a site identified by DEQ pursuant to ORS 465.225.
 - c. Separation of a lot or parcel containing a nonconforming use from the remainder of the site in order to improve the utility of the remainder site for the intended industrial uses
 - d. Separation for the purposes of financing when the new lot or parcel is consistent with the approved Master Plan.

PAGE B – 96. Updated July 2013 Deleted: - - - - - - Page Break - - - - -

Section 4.136. PF - Public Facility Zone.

- e. Division of lots or parcels consistent with a Master Plan approved by the City prior to July 1, 2004.
- B. Maximum Lot Coverage. No limit save and except as shall be consistent with the other provisions of this code.
- C. Front Yard Setback. Thirty (30) feet. Except as otherwise provided for properties within the Coffee Creek Industrial Design Overlay District, structures on corner or through lots shall observe the minimum front yard setback on both streets. Setbacks shall also be maintained from the planned rights-of-way shown on any adopted City street plan.
- D. Rear and Side Yard Setback. Thirty (30) feet. Except as otherwise provided for properties within the Coffee Creek Industrial Design Overlay District, structures on corner or through lots shall observe the minimum rear and side yard setback on both streets. Setbacks shall also be maintained from the planned rights-of-way shown on any adopted City street plan.
- E. No setback is required when rear or side yards abut a railroad siding.
- F. Corner Vision. Corner lots shall have no lot obstruction to exceed the vision clearance standards of Section 4.177.
- G. Off-street Parking and Loading. As required in Section 4.155.
- H. Signs. As required in Sections 4.156.01 through 4.156.11. [Amended by Ord. No. 704, 6/18/12]

[Section 4.135.5 added by Ordinance No. 574, 11/1/04.]

Section 4.136. <u>PF - Public Facility Zone</u>.

- (.01) <u>Purpose</u>: The PF zone is intended to be applied to existing public lands and facilities; including quasi-public lands and facilities which serve and benefit the community and its citizens. Typical uses permitted in the PF Zone are schools, churches, public buildings, hospitals, parks and public utilities. Not all of the uses permitted in this zone are expected to be publicly owned.
- (.02) <u>Uses Permitted Outright</u>:
 - A. Municipal or Governmental Service Building
 - B. Churches
 - C. Hospital
 - D. Marina, public
 - E. Recreational and community buildings and grounds, playgrounds, swimming pools, tennis courts and similar recreational uses
 - F. Parking facilities
 - G. Public utilities and buildings
 - H. Library

CHAPTER 4 - PLANNING AND LAND DEVELOPMENT ZONING

PAGE B – 97. Updated July 2013 Deleted: S

Deleted: S

the provisions found in Section 4.113 of the Planning and Land Development Ordinance.

(.03) <u>Alteration of constructed drainageways</u>. Alteration of constructed drainageways may be allowed provided that such alterations do not adversely impact stream flows, flood storage capacity and in stream water quality and provide more efficient use of the land as well as provide improved habitat value through mitigation, enhancement and/or restoration. Such alterations must be evaluated through an SRIR and approved by the City Engineer and Development Review Board.

Section 4.140. <u>Planned Development Regulations</u>.

- (.01) <u>Purpose</u>.
 - A. The provisions of Section 4.140 shall be known as the Planned Development Regulations. The purposes of these regulations are to encourage the development of tracts of land sufficiently large to allow for comprehensive master planning, and to provide flexibility in the application of certain regulations in a manner consistent with the intent of the Comprehensive Plan and general provisions of the zoning regulations and to encourage a harmonious variety of uses through mixed use design within specific developments thereby promoting the economy of shared public services and facilities and a variety of complimentary activities consistent with the land use designation on the Comprehensive Plan and the creation of an attractive, healthful, efficient and stable environment for living, shopping or working.
 - B. It is the further purpose of the following Section:
 - 1. To take advantage of advances in technology, architectural design, and functional land use design:
 - 2. To recognize the problems of population density, distribution and circulation and to allow a deviation from rigid established patterns of land uses, but controlled by defined policies and objectives detailed in the comprehensive plan;
 - 3. To produce a comprehensive development equal to or better than that resulting from traditional lot land use development.
 - 4. To permit flexibility of design in the placement and uses of buildings and open spaces, circulation facilities and off-street parking areas, and to more efficiently utilize potentials of sites characterized by special features of geography, topography, size or shape or characterized by problems of flood hazard, severe soil limitations, or other hazards;
 - 5. To permit flexibility in the height of buildings while maintaining a ratio of site area to dwelling units that is consistent with the densities established by the Comprehensive Plan and the intent of the Plan to provide open space, outdoor living area and buffering of low-density development.

- 6. To allow development only where necessary and adequate services and facilities are available or provisions have been made to provide these services and facilities.
- 7. To permit mixed uses where it can clearly be demonstrated to be of benefit to the users and can be shown to be consistent with the intent of the Comprehensive Plan.
- 8. To allow flexibility and innovation in adapting to changes in the economic and technological climate.

(.02) Lot Qualification.

- A. Planned Development may be established on lots which are suitable for and of a size to be planned and developed in a manner consistent with the purposes and objectives of Section 4.140.
- B. Any site designated for development in the Comprehensive Plan may be developed as a Planned Development, provided that it is zoned "PD." All sites which are greater than two (2) acres in size, and designated in the Comprehensive Plan for commercial, residential, or industrial use shall be developed as Planned Developments, unless approved for other uses permitted by the Development Code. Smaller sites may also be developed through the City's PD procedures, provided that the location, size, lot configuration, topography, open space and natural vegetation of the site warrant such development.

(.03) Ownership.

- A. The tract or tracts of land included in a proposed Planned Development must be in one (1) ownership or control or the subject of a joint application by the owners of all the property included. The holder of a written option to purchase, with written authorization by the owner to make applications, shall be deemed the owner of such land for the purposes of Section 4.140.
- B. Unless otherwise provided as a condition for approval of a Planned Development permit, the permittee may divide and transfer units or parcels of any development. The transferee shall use and maintain each such unit or parcel in strict conformance with the approval permit and development plan.

(.04) <u>Professional Design</u>.

- A. The applicant for all proposed Planned Developments shall certify that the professional services of the appropriate professionals have been utilized in the planning process for development.
- B. Appropriate professionals shall include, but not be limited to the following to provide the elements of the planning process set out in Section 4.139:
 - 1. An architect licensed by the State of Oregon;
 - 2. A landscape architect registered by the State of Oregon;
 - 3. An urban planner holding full membership in the American Institute of Certified Planners, or a professional planner with prior experience

representing clients before the Development Review Board, Planning Commission, or City Council; or

- 4. A registered engineer or a land surveyor licensed by the State of Oregon.
- C. One of the professional consultants chosen by the applicant from either 1, 2, or 3, above, shall be designated to be responsible for conferring with the planning staff with respect to the concept and details of the plan.
- D. The selection of the professional coordinator of the design team will not limit the owner or the developer in consulting with the planning staff.
- (.05) <u>Planned Development Permit Process</u>.
 - A. All parcels of land exceeding two (2) acres in size that are to be used for residential, commercial or industrial development, shall, prior to the issuance of any building permit:
 - 1. Be zoned for planned development;
 - 2. Obtain a planned development permit; and
 - 3. Obtain <u>Planning Director</u>, Development Review Board, or, on appeal, City Council approval.
 - B. Zone change and amendment to the zoning map are governed by the applicable provisions of the Zoning Sections, inclusive of Section 4.197
 - C. Development Review Board <u>and Planning Director</u> approval is governed by Sections 4.400 to 4.450
 - D. All planned developments require a planned development permit. The planned development permit review and approval process consists of the following multiple stages, the last two or three of which can be combined at the request of the applicant:
 - 1. Pre-application conference with Planning Department;
 - Preliminary (Stage I) review by the Development Review Board<u>or the</u> <u>Planning Director for properties within the Coffee Creek Industrial Design</u> <u>Overlay District</u>. When a zone change is necessary, application for such change shall be made simultaneously with an application for preliminary approval to the Board; and
 - 3. Final (Stage II) review by the Development Review Board<u>or the Planning</u> Director for properties within the Coffee Creek Industrial Design Overlay District.
 - 4. In the case of a zone change and zone boundary amendment, City Council approval is required to authorize a Stage I preliminary plan <u>except for</u> properties within the Coffee Creek Industrial Design Overlay District, which may receive separate zone change or zone boundary amendment approvals.
- (.06) Staff Report:
 - A. The planning staff shall prepare a report of its findings and conclusions as to whether the use contemplated is consistent with the land use designated on the

PAGE B – 163. Updated July 2013

Comprehensive Plan. If there is a disagreement as to whether the use contemplated is consistent, the applicant, by request, or the staff, may take the preliminary information provided to the Development Review Board for a use interpretation.

B. The applicant may proceed to apply for Stage I - Preliminary Approval - upon determination by either staff or the Development Review Board that the use contemplated is consistent with the Comprehensive Plan.

(.07) Preliminary Approval (Stage One):

- A. Applications for preliminary approval for planned developments shall:
 - 1. Be made by the owner of all affected property or the owner's authorized agent; and
 - 2. Be filed on a form prescribed by the City Planning Department and filed with said Department.
 - 3. Set forth the professional coordinator and professional design team as provided in subsection (.04), above.
 - 4. State whether the development will include mixed land uses, and if so, what uses and in what proportions and locations.
- B. The application shall include conceptual and quantitatively accurate representations of the entire development sufficient to judge the scope, size, and impact of the development on the community; and, in addition to the requirements set forth in Section 4.035, shall be accompanied by the following information:
 - 1. A boundary survey or a certified boundary description by a registered engineer or licensed surveyor.
 - 2. Topographic information as set forth in Section 4.035
 - 3. A tabulation of the land area to be devoted to various uses, and a calculation of the average residential density per net acre.
 - 4. A stage development schedule demonstrating that the developer intends receive Stage II approval within two (2) years of receiving Stage I approval, and to commence construction within two (2) years after the approval of the final development plan, and will proceed diligently to completion; unless a phased development schedule has been approved; in which case adherence to that schedule shall be considered to constitute diligent pursuit of project completion.
 - 5. A commitment by the applicant to provide in the Final Approval (Stage II) a performance bond or other acceptable security for the capital improvements required by the project.
 - 6. If it is proposed that the final development plan will be executed in stages, a schedule thereof shall be provided.
 - 7. Statement of anticipated waivers from any of the applicable site development standards.

- C. An application for a Stage I approval shall be considered by the Development Review Board as follows:
 - 1. A public hearing as provided in Section 4.013.
 - 2. After such hearing, the Board shall determine whether the proposal conforms to the permit criteria set forth in this Code, and may approve or disapprove the application and the accompanying preliminary development plan or require such changes therein or impose such conditions of approval as are in its judgment, necessary to ensure conformity to said criteria and regulations. In so doing, the Board may, in its discretion, authorize submission of the final development plan in stages, corresponding to different units or elements of the development. It shall do so only upon evidence assuring completion of the entire development in accordance with the preliminary development plan and stage development schedule.
 - 3. A final decision on a complete application and preliminary plan shall be rendered within one hundred and twenty (120) days after the application is deemed complete unless a continuance is agreed upon by the applicant and the appropriate City decision-making body.
 - 4. The determination of the Development Review Board shall become final at the end of the appeal period for the decision, unless appealed to the City Council in accordance with Section 4.022 of this Code.
- D. As provided in Section 4.134, an application for a Stage I approval within the Coffee Creek Industrial Design Overlay District may be considered by the Planning Director as follows:
 - 1. A Class II Administrative Review as provided in Section 4.035(.03).
 - 2. After considering available information, the Planning Director shall determine whether the proposal conforms to the permit criteria set forth in this Code and may approve or disapprove the application and the accompanying preliminary development plan or require such changes therein or impose such conditions of approval as are in his or her judgment, necessary to ensure conformity to said criteria and regulations. In so doing, the Planning Director may, in his or her discretion, authorize submission of the final development plan in stages, corresponding to different units or elements of the development. The Planning Director shall do so only upon evidence assuring completion of the entire development in accordance with the preliminary development plan and stage development schedule.
 - 3. A final decision on a complete application and preliminary plan shall be rendered within one hundred and twenty (120) days after the application is deemed complete unless a continuance is agreed upon by the applicant and the appropriate City decision-making body.
 - 4. The determination of the Planning Director shall become final at the end of the appeal period for the decision, unless appealed to the Development Review Board in accordance with Section 4.022 of this Code.

CHAPTER 4 - PLANNING AND LAND DEVELOPMENT ZONING

PAGE B – 165. Updated July 2013

(.09) Final Approval (Stage Two):

[Note: Outline Number is incorrect.]

- A. Unless an extension has been granted by the <u>Approval Authority</u>, within two (2) years after the approval or modified approval of a preliminary development plan (Stage I), the applicant shall file with the City Planning Department a final plan for the entire development or when submission in stages has been authorized pursuant to Section 4.035 for the first unit of the development, a public hearing shall be held on each such application as provided in Section 4.013.
- B. After such hearing, the Development Review Board shall determine whether the proposal conforms to the permit criteria set forth in this Code, and shall approve, conditionally approve, or disapprove the application.
- C. The final plan shall conform in all major respects with the approved preliminary development plan, and shall include all information included in the preliminary plan plus the following:
 - 1. The location of water, sewerage and drainage facilities;
 - 2. Preliminary building and landscaping plans and elevations, sufficient to indicate the general character of the development;
 - 3. The general type and location of signs;
 - 4. Topographic information as set forth in Section 4.035;
 - 5. A map indicating the types and locations of all proposed uses; and
 - 6. A grading plan.
- D. The final plan shall be sufficiently detailed to indicate fully the ultimate operation and appearance of the development or phase of development. However, Site Design Review is a separate and more detailed review of proposed design features, subject to the standards of Section 4.400.
- E. Copies of legal documents required by the Development Review Board for dedication or reservation of public facilities, or for the creation of a non-profit homeowner's association, shall also be submitted.
- F. Within thirty (30) days after the filing of the final development plan, the Planning staff shall forward such development plan and the original application to the Tualatin Valley Fire and Rescue District, if applicable, and other agencies involved for review of public improvements, including streets, sewers and drainage. The Development Review Board shall not act on a final development plan until it has first received a report from the agencies or until more than thirty (30) days have elapsed since the plan and application were sent to the agencies, whichever is the shorter period.
- G. Upon receipt of the final development plan, the Development Review Board shall conduct a public hearing and examine such plan and determine:
 - 1. Whether it conforms to all applicable criteria and standards; and
 - 2. Whether it conforms in all substantial respects to the preliminary approval; or

CHAPTER 4 - PLANNING AND LAND DEVELOPMENT ZONING

PAGE B – 166. Updated July 2013

Deleted: Development Review Board

General Development Regulations

Sections 4.154 - 4.199

June 2015

WILSONVILLE CODE Planning and Land Development

CHAPTER 4 SECTIONS 4.154 – 4.199 GENERAL DEVELOPMENT REGULATIONS

INDEX

SECTION NO.	TITLE	PAGE NO.
4.154	ON-SITE PEDESTRIAN ACCESS AND CIRCULATION S	C - 1
4.155	GENERAL REGULATIONS – PARKING, LOADING AND BICYCLE PARKING	C-2
	SIGN CODE REGULATIONS	
4.156.01	SIGN REGULATIONS PURPOSE AND OBJECTIVES	C-14
4.156.02	SIGN REVIEW PROCESS AND GENERAL REQUIREMENTS	C-15
4.156.03	SIGN MEASUREMENT	C-20
4.156.04	NON-CONFORMING SIGNS	C-23
4.156.05	SIGNS EXEMPT FROM SIGN PERMIT REQUIREMENTS	C-23
4.156.06	PROHIBITED SIGNS	C - 26
4.156.07	SIGN REGULATIONS IN RESIDENTIAL ZONES	C-27
4.156.08	SIGN REGULATIONS IN THE PDC, PDI, AND PF ZONES	C-28
4.156.09	TEMPORARY SIGNS IN ALL ZONES	C-35
4.156.10	SIGNS ON CITY AND ODOT RIGHT-OF-WAY	C-36
4.156.11	SIGN ENFORCEMENT	C - 38
4.162	GENERAL REGULATIONS – LIVESTOCK AND FARM ANIMALS	C-40
4.163	GENERAL REGULATIONS – TEMPORARY STRUCTURES AND USES	C - 40
4.164	GENERAL REGULATIONS – USES NOT LISTED	C - 41
4.166	GENERAL REGULATIONS – UNSAFE BUILDINGS	C-42
4.167	GENERAL REGULATIONS – ACCESS, INGRESS, AND EGRESS.	C-42
4.169	GENERAL REGULATIONS – DOUBLE-FRONTAGE LOTS	C-42
4.171	GENERAL REGULATIONS – PROTECTION OF NATURAL FEATURES AND OTHER RESOURCES	C-42
4.172	FLOOD PLAIN REGULATIONS	C-48
4.175	PUBLIC SAFETY AND CRIME PREVENTION.	C-58
4.176	Landscaping, Screening and Buffering	C-59
4.177	STREET IMPROVEMENT STANDARDS	C-73
4.178	SIDEWALK AND PATHWAY STANDARDS [DELETED BY ORD. #719, 6/17/13, SEE SECTION 4.177]	C-78
4.179	MIXED SOLID WASTE AND RECYCLABLES STORAGE IN NEW MULTI-UNIT RESIDENTIAL AND NON-RESIDENTIAL BUILDINGS.	C-78
4.180	EXCEPTIONS AND MODIFICATIONS – PROJECTIONS INTO REQUIRED YARDS	C-80

CHAPTER 4 – PLANNING AND LAND DEVELOPMENT GENERAL DEVELOPMENT REGULATIONS INDEX PAGE C – i

UPDATED JULY 2013

4.181	EXCEPTIONS & MODIFICATIONS- HEIGHT LIMITS	C-80
4.182	EXCEPTIONS AND MODIFICATIONS – SETBACK MODIFICATIONS	C-80
4.184	CONDITIONAL USE PERMITS – AUTHORIZATION	C-80
4.189	NON-CONFORMING USES	C-84
4.190	NON-CONFORMING STRUCTURES	C-85
4.191	NON-CONFORMING SITE CONDITIONS	C-86
4.192	NON-CONFORMING LOTS	C-86
4.196	VARIANCES	C-87
4.197	ZONE CHANGES AND AMENDMENTS TO THIS CODE – PROCEDURES	C-88
4.198	COMPREHENSIVE PLAN CHANGES – ADOPTION BY THE CITY COUNCIL	C-92
4.199	OUTDOOR LIGHTING	C-92
4.199.10	OUTDOOR LIGHTING IN GENERAL	C-92
4.199.20	APPLICABILITY	C-93
4.199.30	LIGHTING OVERLAY ZONES	C-94
4.199.40	LIGHTING SYSTEMS STANDARDS FOR APPROVAL	C-95
4.199.50	SUBMITTAL REQUIREMENTS	C - 98
4.199.60	MAJOR ADDITIONS OR MODIFICATIONS	C – 99

FIGURE	TITLE	PAGE NO.
S-1	MEASUREMENT OF CABINET OR SIMILAR SIGNS	C-21
S-2	MEASUREMENT OF INDIVIDUAL ELEMENT SIGNS	C-21
S-3	HOW TO MEASURE HEIGHT OF A FREESTANDING OR GROUND MOUNTED SIGN	C-22
S-4	INTERSTATE 5 AND CONTIGUOUS PARALLEL STREET FRONTAGES	C-30
21	GENERAL LANDSCAPING	C-69
22	LOW SCREEN LANDSCAPING	C-69
23	HIGH SCREEN LANDSCAPING	C - 70
24	HIGH WALL LANDSCAPING	C - 70
25	HIGH BERM LANDSCAPING	C - 70
26	PARTIALLY SIGHT-OBSCURING FENCE	C-71
27	TOTALLY SIGHT-OBSCURING FENCE	C-71
28	TREE CLEARANCES	C-72
29	TREE CLEARANCES	C-72
30	LIGHTING OVERLAY ZONE MAP	C-101

Table	TITLE	PAGE NO.
5	PARKING STANDARDS	C - 8
S-1	EXEMPT LAWN AND RIGID SIGN ALLOWANCES	C-39
7	MAXIMUM WATTAGE AND REQUIRED SHIELDING	C-99
8	MAXIMUM LIGHTING MOUNTING HEIGHT IN FEET	C - 100
9	PERFORMANCE METHOD	C - 100
10	Curfew	C-100

CHAPTER 4 – PLANNING AND LAND DEVELOPMENT GENERAL DEVELOPMENT REGULATIONS INDEX PAGE C – ii Updated July 2013

(.04) Exterior lighting shall be designed and oriented to discourage crime.

Section 4.176. Landscaping, Screening, and Buffering.

Note: the reader is encouraged to see Section 4.179, applying to screening and buffering of storage areas for solid waste and recyclables.

- (.01) Purpose. This Section consists of landscaping and screening standards and regulations for use throughout the City. The regulations address materials, placement, layout, and timing of installation. The City recognizes the ecological and economic value of landscaping and requires the use of landscaping and other screening or buffering to:
 - A. Promote the re-establishment of vegetation for aesthetic, health, erosion control, flood control and wildlife habitat reasons;
 - B. Restore native plant communities and conserve irrigation water through establishment, or re-establishment, of native, drought-tolerant plants;
 - C. Mitigate for loss of native vegetation;
 - D. Establish and enhance a pleasant visual character which recognizes aesthetics and safety issues;
 - E. Promote compatibility between land uses by reducing the visual, noise, and lighting impacts of specific development on users of the site and abutting sites or uses;
 - F. Unify development and enhance and define public and private spaces;
 - G. Promote the retention and use of existing topsoil and vegetation. Amended soils benefit stormwater retention and promote infiltration;
 - H. Aid in energy conservation by providing shade from the sun and shelter from the wind; and
 - I. Screen from public view the storage of materials that would otherwise be considered unsightly.
 - J. Support crime prevention, create proper sight distance clearance, and establish other safety factors by effective landscaping and screening.
 - K. Provide landscaping materials that minimize the need for excessive use of fertilizers, herbicides and pesticides, irrigation, pruning, and mowing to conserve and protect natural resources, wildlife habitats, and watersheds.
- (.02) Landscaping and Screening Standards.
 - A. Subsections "C" through "I," below, state the different landscaping and screening standards to be applied throughout the City. The locations where the landscaping and screening are required and the depth of the landscaping and screening is stated in various places in the Code.
 - B. All landscaping and screening required by this Code must comply with all of the provisions of this Section, unless specifically waived or granted a Variance as otherwise provided in the Code. The landscaping standards are minimum requirements; higher standards can be substituted as long as fence and vegetation-

height limitations are met. Where the standards set a minimum based on square footage or linear footage, they shall be interpreted as applying to each complete or partial increment of area or length (e.g., a landscaped area of between 800 and 1600 square feet shall have two trees if the standard calls for one tree per 800 square feet.

- C. General Landscaping Standard.
 - 1. Intent. The General Landscaping Standard is a landscape treatment for areas that are generally open. It is intended to be applied in situations where distance is used as the principal means of separating uses or developments and landscaping is required to enhance the intervening space. Landscaping may include a mixture of ground cover, evergreen and deciduous shrubs, and coniferous and deciduous trees.
 - 2. Required materials. Shrubs and trees, other than street trees, may be grouped. Ground cover plants must fully cover the remainder of the landscaped area (see Figure 21: General Landscaping). The General Landscaping Standard has two different requirements for trees and shrubs:
 - a. Where the landscaped area is less than 30 feet deep, one tree is required for every 30 linear feet.
 - b. Where the landscaped area is 30 feet deep or greater, one tree is required for every 800 square feet and two high shrubs or three low shrubs are required for every 400 square feet.
- D. Low Screen Landscaping Standard.
 - 1. Intent. The Low Screen Landscaping Standard is a landscape treatment that uses a combination of distance and low screening to separate uses or developments. It is intended to be applied in situations where low screening is adequate to soften the impact of one use or development on another, or where visibility between areas is more important than a total visual screen. The Low Screen Landscaping Standard is usually applied along street lot lines or in the area separating parking lots from street rights-of-way.
 - 2. Required materials. The Low Screen Landscaping Standard requires sufficient low shrubs to form a continuous screen three (3) feet high and 95% opaque, year-round. In addition, one tree is required for every 30 linear feet of landscaped area, or as otherwise required to provide a tree canopy over the landscaped area. Ground cover plants must fully cover the remainder of the landscaped area. A three (3) foot high masonry wall or a berm may be substituted for the shrubs, but the trees and ground cover plants are still required. When applied along street lot lines, the screen or wall is to be placed along the interior side of the landscaped area. (See Figure 22: Low Screen Landscaping).

E. Low Berm Landscaping Standard (amend 1 & 2 as needed).

1. Intent. The Low Berm Standard is intended to be applied in situations where moderate screening to reduce both visual and noise impacts is needed to

 $CHAPTER \ 4-PLANNING \ AND \ LAND \ DEVELOPMENT \\ GENERAL \ DEVELOPMENT \ REGULATIONS$

PAGE C - 60 Updated July 2013

protect abutting uses or developments from one-another, and where it is desirable and practical to provide separation by both distance and sightobscuring materials. This screening is most important where either, or both, of the abutting uses or developments can be expected to be particularly sensitive to noise or visual impacts.

- 2. Required materials. The Low Berm Standard requires a berm at least four (4) feet high along the interior side of the landscaped area (see Figure 25: High Berm Landscaping). If the berm is less than six (6) feet high, low shrubs meeting the Low Screen Landscaping Standard, above, are to be planted along the top of the berm, assuring that the screen is at least six (6) feet in height. In addition, one tree is required for every 30 linear feet of berm, or as otherwise required to provide a tree canopy over the landscaped area. Ground cover plants must fully cover the remainder of the landscaped area.
- F. High Screen Landscaping Standard.
 - 1. Intent. The High Screen Landscaping Standard is a landscape treatment that relies primarily on screening to separate uses or developments. It is intended to be applied in situations where visual separation is required.
 - 2. Required materials. The High Screen Landscaping Standard requires sufficient high shrubs to form a continuous screen at least six (6) feet high and 95% opaque, year-round. In addition, one tree is required for every 30 linear feet of landscaped area, or as otherwise required to provide a tree canopy over the landscaped area. Ground cover plants must fully cover the remainder of the landscaped area. A six (6) foot high masonry wall or a berm may be substituted for the shrubs, but the trees and ground cover plants are still required. When applied along street lot lines, the screen or wall is to be placed along the interior side of the landscaped area. (See Figure 23: High Screen Landscaping).
- G. High Wall Standard.
 - 1. Intent. The High Wall Standard is intended to be applied in situations where extensive screening to reduce both visual and noise impacts is needed to protect abutting uses or developments from one-another. This screening is most important where either, or both, of the abutting uses or developments can be expected to be particularly sensitive to noise or visual impacts, or where there is little space for physical separation.
 - 2. Required materials. The High Wall Standard requires a masonry wall at least six (6) feet high along the interior side of the landscaped area (see Figure 24: High Wall Landscaping). In addition, one tree is required for every 30 linear feet of wall, or as otherwise required to provide a tree canopy over the landscaped area. Ground cover plants must fully cover the remainder of the landscaped area.
- H. High Berm Standard.

 $CHAPTER \ 4-PLANNING \ AND \ LAND \ DEVELOPMENT \\ GENERAL \ DEVELOPMENT \ REGULATIONS$

Deleted: F

Deleted: G

PAGE C-61

UPDATED JULY 2013

- 1. Intent. The High Berm Standard is intended to be applied in situations where extensive screening to reduce both visual and noise impacts is needed to protect abutting uses or developments from one-another, and where it is desirable and practical to provide separation by both distance and sight-obscuring materials. This screening is most important where either, or both, of the abutting uses or developments can be expected to be particularly sensitive to noise or visual impacts.
- 2. Required materials. The High Berm Standard requires a berm at least four (4) feet high along the interior side of the landscaped area (see Figure 25: High Berm Landscaping). If the berm is less than six (6) feet high, low shrubs meeting the Low Screen Landscaping Standard, above, are to be planted along the top of the berm, assuring that the screen is at least six (6) feet in height In addition, one tree is required for every 30 linear feet of berm, or as otherwise required to provide a tree canopy over the landscaped area. Ground cover plants must fully cover the remainder of the landscaped area.

J. Partially Sight-Obscuring Fence Standard.

- 1. Intent. The Partially Sight-Obscuring Fence Standard is intended to provide a tall, but not totally blocked, visual separation. The standard is applied where a low level of screening is adequate to soften the impact of one use or development on another, and where some visibility between abutting areas is preferred over a total visual screen. It can be applied in conjunction with landscape plantings or applied in areas where landscape plantings are not necessary and where nonresidential uses are involved.
- 2. Required materials. Partially Sight-Obscuring Fence Standard are to be at least six (6) feet high and at least 50% sight-obscuring. Fences may be made of wood (other than plywood or particle-board), metal, bricks, masonry or other permanent materials (see Figure 26: Partially Sight-Obscuring Fence).
- J. Fully Sight-Obscuring Fence Standard.
 - 1. Intent. The Fully Sight-Obscuring Fence Standard is intended to provide a totally blocked visual separation. The standard is applied where full visual screening is needed to reduce the impact of one use or development on another. It can be applied in conjunction with landscape plantings or applied in areas where landscape plantings are not necessary.
 - 2. Required materials. Fully sight-obscuring fences are to be at least six (6) feet high and 100% sight-obscuring. Fences may be made of wood (other than plywood or particle-board), metal, bricks, masonry or other permanent materials (see Figure 27: Totally Sight-Obscuring Fence).
- (.03) Landscape Area. Not less than fifteen percent (15%) of the total lot area, shall be landscaped with vegetative plant materials. The ten percent (10%) parking area landscaping required by section 4.155.03(B)(1) is included in the fifteen percent (15%) total lot landscaping requirement. Landscaping shall be located in at least three separate and distinct areas of the lot, one of which must be in the contiguous frontage area. Planting areas shall be encouraged adjacent to structures. Landscaping-shall be used to define, soften or screen the appearance of buildings and off-street parking

Deleted: H

Deleted: I

areas. Materials to be installed shall achieve a balance between various plant forms, textures, and heights. The installation of native plant materials shall be used whenever practicable. (For recommendations refer to the Native Plant List maintained by the City of Wilsonville). [Amended by Ord. # 674 11/16/09]

- (.04) Buffering and Screening. Additional to the standards of this subsection, the requirements of the Section 4.137.5 (Screening and Buffering Overlay Zone) shall also be applied, where applicable.
 - A. All intensive or higher density developments shall be screened and buffered from less intense or lower density developments.
 - B. Activity areas on commercial and industrial sites shall be buffered and screened from adjacent residential areas. Multi-family developments shall be screened and buffered from single-family areas.
 - C. All exterior, roof and ground mounted, mechanical and utility equipment shall be screened from ground level off-site view from adjacent streets or properties.
 - D. All outdoor storage areas shall be screened from public view, unless visible storage has been approved for the site by the Development Review Board or Planning Director acting on a development permit.
 - E. In all cases other than for industrial uses in industrial zones, landscaping shall be designed to screen loading areas and docks, and truck parking.
 - F. In any zone any fence over six (6) feet high measured from soil surface at the outside of fenceline shall require Development Review Board approval.
- (.05) Sight-Obscuring Fence or Planting. The use for which a sight-obscuring fence or planting is required shall not begin operation until the fence or planting is erected or in place and approved by the City. A temporary occupancy permit may be issued upon a posting of a bond or other security equal to one hundred ten percent (110%) of the cost of such fence or planting and its installation. (See Sections 4.400 to 4.470 for additional requirements.)
- (.06) Plant Materials.
 - A. Shrubs and Ground Cover. All required ground cover plants and shrubs must be of sufficient size and number to meet these standards within three (3) years of planting. Non-horticultural plastic sheeting or other impermeable surface shall not be placed under mulch. Native topsoil shall be preserved and reused to the extent feasible. Surface mulch or bark dust are to be fully raked into soil of appropriate depth, sufficient to control erosion, and are confined to areas around plantings. Areas exhibiting only surface mulch, compost or barkdust are not to be used as substitutes for plant areas. [Amended by Ord. # 674 11/16/09]
 - 1. Shrubs. All shrubs shall be well branched and typical of their type as described in current AAN Standards and shall be equal to or better than 2-gallon containers and 10" to 12" spread.
 - 2. Ground cover. Shall be equal to or better than the following depending on the type of plant materials used: gallon containers spaced at 4 feet on center

 $CHAPTER \ 4-PLANNING \ AND \ LAND \ DEVELOPMENT \\ GENERAL \ DEVELOPMENT \ REGULATIONS$

minimum, 4" pot spaced 2 feet on center minimum, 2-1/4" pots spaced at 18 inch on center minimum. No bare root planting shall be permitted. Ground cover shall be sufficient to cover at least 80% of the bare soil in required landscape areas within three (3) years of planting. Where wildflower seeds are designated for use as a ground cover, the City may require annual re-seeding as necessary.

- 3. Turf or lawn in non-residential developments. Shall not be used to cover more than ten percent (10%) of the landscaped area, unless specifically approved based on a finding that, due to site conditions and availability of water, a larger percentage of turf or lawn area is appropriate. Use of lawn fertilizer shall be discouraged. Irrigation drainage runoff from lawns shall be retained within lawn areas.
- 4. Plant materials under trees or large shrubs. Appropriate plant materials shall be installed beneath the canopies of trees and large shrubs to avoid the appearance of bare ground in those locations.
- 5. Integrate compost-amended topsoil in all areas to be landscaped, including lawns, to help detain runoff, reduce irrigation and fertilizer needs, and create a sustainable, low-maintenance landscape. [Added by Ord. # 674 11/16/09]
- B. Trees. All trees shall be well-branched and typical of their type as described in current American Association of Nurserymen (AAN) Standards and shall be balled and burlapped. The trees shall be grouped as follows:
 - 1. Primary trees which define, outline or enclose major spaces, such as Oak, Maple, Linden, and Seedless Ash, shall be a minimum of 2" caliper.
 - 2. Secondary trees which define, outline or enclose interior areas, such as Columnar Red Maple, Flowering Pear, Flame Ash, and Honeylocust, shall be a minimum of 1-3/4" to 2" caliper.
 - Accent trees which, are used to add color, variation and accent to architectural features, such as Flowering- Pear and Kousa Dogwood, shall be 1-3/4" minimum caliper.
 - 4. Large conifer trees such as Douglas-Fir or Deodar Cedar shall be installed at a minimum height of eight (8) feet.
 - 5. Medium-sized conifers such as Shore Pine, Western Red Cedar or Mountain Hemlock shall be installed at a minimum height of five to six (5 to 6) feet.
- C. Where a proposed development includes buildings larger than twenty-four (24) feet in height or greater than 50,000 square feet in footprint area, the <u>Planning</u> <u>Director or the</u> Development Review Board may require larger or more mature plant materials:
 - 1. At maturity, proposed trees shall be at least one-half the height of the building to which they are closest, and building walls longer than 50 feet shall require tree groups located no more than fifty (50) feet on center, to break up the length and height of the façade.
 - 2. Either fully branched deciduous or evergreen trees may be specified depending upon the desired results. Where solar access is to be preserved, only solar-

friendly deciduous trees are to be used. Where year-round sight obscuring is the highest priority, evergreen trees are to be used.

- 3. The following standards are to be applied:
 - a. Deciduous trees:
 - i. Minimum height of ten (10) feet; and
 - ii. Minimum trunk diameter (caliper) of 2 inches (measured at four and one-half [4 1/2] feet above grade).
 - b. Evergreen trees: Minimum height of twelve (12) feet.
- D. Street Trees. In order to provide a diversity of species, the Development Review Board may require a mix of street trees throughout a development. Unless the Board waives the requirement for reasons supported by a finding in the record, different types of street trees shall be required for adjoining blocks in a development.
 - 1. All trees shall be standard base grafted, well branched and typical of their type as described in current AAN Standards and shall be balled and burlapped (b&b). Street trees shall be planted at sizes in accordance with the following standards:
 - a. Arterial streets 3" minimum caliper
 - b. Collector streets 2" minimum caliper.
 - Local streets or residential private access drives 1-3/4" minimum caliper. [Amended by Ord. 682, 9/9/10]
 - d. Accent or median tree -1-3/4" minimum caliper.
 - 2. The following trees and varieties thereof are considered satisfactory street trees in most circumstances; however, other varieties and species are encouraged and will be considered:
 - a. Trees over 50 feet mature height: Quercus garryana (Native Oregon White Oak), Quercus rubra borealis (Red Oak), Acer Macrophylum (Native Big Leaf Maple), Acer nigrum (Green Column Black Maple), Fraxinus americanus (White Ash), Fraxinus pennsylvannica 'Marshall' (Marshall Seedless Green Ash), Quercus coccinea (Scarlet Oak), Quercus pulustris (Pin-Oak), Tilia americana (American Linden).
 - b. Trees under 50 feet mature height: Acer rubrum (Red Sunset Maple), Cornus nuttallii (NativePacific Dogwood), Gleditsia triacanthos (Honey Locust), Pyrus calleryana 'Bradford' (Bradford Pear), Tilia cordata (Little Leaf Linden), Fraxinus oxycarpa (Flame Ash).
 - c. Other street tree species. Other species may be specified for use in certain situations. For instance, evergreen species may be specified where year-round color is desirable and no adverse effect on solar access is anticipated. Water-loving species may be specified in low locations where wet soil conditions are anticipated.

[Section 4.176(.06)(D.) amended by Ordinance No. 538, 2/21/02.]

E. Types of Plant Species.

- 1. Existing landscaping or native vegetation may be used to meet these standards, if protected and maintained during the construction phase of the development and if the plant species do not include any that have been listed by the City as prohibited. The existing native and non-native vegetation to be incorporated into the landscaping shall be identified.
- 2. Selection of plant materials. Landscape materials shall be selected and sited to produce hardy and drought-tolerant landscaping. Selection shall be based on soil characteristics, maintenance requirements, exposure to sun and wind, slope and contours of the site, and compatibility with other vegetation that will remain on the site. Suggested species lists for street trees, shrubs and groundcovers shall be provided by the City of Wilsonville.
- 3. Prohibited plant materials. The City may establish a list of plants that are prohibited in landscaped areas. Plants may be prohibited because they are potentially damaging to sidewalks, roads, underground utilities, drainage improvements, or foundations, or because they are known to be invasive to native vegetation.

[Section 4.176(.06)(E.) amended by Ordinance No. 538, 2/21/02.]

- F. Tree Credit.
 - Existing trees that are in good health as certified by an arborist and are not disturbed during construction may count for landscaping tree credit as follows (measured at four and one-half feet above grade and rounded to the nearest inch):

Existing trunk diameter	Number of Tree Credits
18 to 24 inches in diameter	3 tree credits
25 to 31 inches in diameter	4 tree credits
32 inches or greater [Amended by Ord. # 674 11/16/09]	5 tree credits

- 1. It shall be the responsibility of the owner to use reasonable care to maintain preserved trees. Trees preserved under this section may only be removed if an application for removal permit under Section 4.610.10(01)(H) has been approved. Required mitigation for removal shall be replacement with the number of trees credited to the preserved and removed tree.
- 2. Within five years of occupancy and upon notice from the City, the property owner shall replace any preserved tree that cannot be maintained due to disease or damage, or hazard or nuisance as defined in Chapter 6 of this code. The notice shall be based on complete information provided by an arborist Replacement with the number of trees credited shall occur within one (1) growing season of notice.
- G. Exceeding Standards. Landscape materials that exceed the minimum standards of this Section are encouraged, provided that height and vision clearance requirements are met. [Amended by Ordinance No. 538, 2/21/02.]

- H. Compliance with Standards. The burden of proof is on the applicant to show that proposed landscaping materials will comply with the purposes and standards of this Section.[Amended by Ordinance No. 538, 2/21/02.]
- (.07) Installation and Maintenance.
 - A. Installation. Plant materials shall be installed to current industry standards and shall be properly staked to assure survival. Support devices (guy wires, etc.) shall not be allowed to interfere with normal pedestrian or vehicular movement.
 - B. Maintenance. Maintenance of landscaped areas is the on-going responsibility of the property owner. Any landscaping installed to meet the requirements of this Code, or any condition of approval established by a City decision-making body acting on an application, shall be continuously maintained in a healthy, vital and acceptable manner. Plants that die are to be replaced in kind, within one growing season, unless appropriate substitute species are approved by the City. Failure to maintain landscaping as required in this Section shall constitute a violation of this Code for which appropriate legal remedies, including the revocation of any applicable land development permits, may result.
 - C. Irrigation. The intent of this standard is to assure that plants will survive the critical establishment period when they are most vulnerable due to a lack of watering and also to assure that water is not wasted through unnecessary or inefficient irrigation. Approved irrigation system plans shall specify one of the following:
 - 1. A permanent, built-in, irrigation system with an automatic controller. Either a spray or drip irrigation system, or a combination of the two, may be specified.
 - 2. A permanent or temporary system designed by a landscape architect licensed to practice in the State of Oregon, sufficient to assure that the plants will become established and drought-tolerant.
 - 3. Other irrigation system specified by a licensed professional in the field of landscape architecture or irrigation system design.
 - 4. A temporary permit issued for a period of one year, after which an inspection shall be conducted to assure that the plants have become established. Any plants that have died, or that appear to the Planning Director to not be thriving, shall be appropriately replaced within one growing season. An inspection fee and a maintenance bond or other security sufficient to cover all costs of replacing the plant materials shall be provided, to the satisfaction of the Community Development Director. Additionally, the applicant shall provide the City with a written license or easement to enter the property and cause any failing plant materials to be replaced.
 - D. Protection. All required landscape areas, including all trees and shrubs, shall be protected from potential damage by conflicting uses or activities including vehicle parking and the storage of materials.
- (.08) Landscaping on Corner Lots. All landscaping on corner lots shall meet the vision clearance standards of Section 4.177. If high screening would ordinarily be required

by this Code, low screening shall be substituted within vision clearance areas. Taller screening may be required outside of the vision clearance area to mitigate for the reduced height within it.

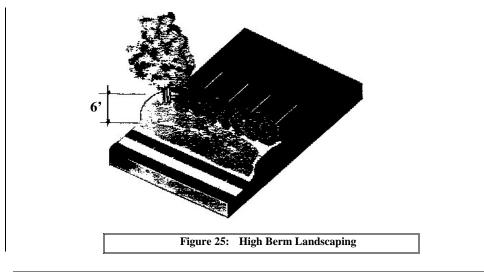
- (.09) Landscape Plans. Landscape plans shall be submitted showing all existing and proposed landscape areas. Plans must be drawn to scale and show the type, installation size, number and placement of materials. Plans shall include a plant material list. Plants are to be identified by both their scientific and common names. The condition of any existing plants and the proposed method of irrigation are also to be indicated. Landscape plans shall divide all landscape areas into the following categories based on projected water consumption for irrigation:
 - A. High water usage areas (+/- two (2) inches per week): small convoluted lawns, lawns under existing trees, annual and perennial flower beds, and temperamental shrubs;
 - B. Moderate water usage areas (+/- one (1) inch per week): large lawn areas, average water-using shrubs, and trees;
 - C. Low water usage areas (Less than one (1) inch per week, or gallons per hour): seeded fieldgrass, swales, native plantings, drought-tolerant shrubs, and ornamental grasses or drip irrigated areas.
 - D. Interim or unique water usage areas: areas with temporary seeding, aquatic plants, erosion control areas, areas with temporary irrigation systems, and areas with special water–saving features or water harvesting irrigation capabilities.

These categories shall be noted in general on the plan and on the plant material list.

- (.10) Completion of Landscaping. The installation of plant materials may be deferred for a period of time specified by the Board or Planning Director acting on an application, in order to avoid hot summer or cold winter periods, or in response to water shortages. In these cases, a temporary permit shall be issued, following the same procedures specified in subsection (.07)(C)(3), above, regarding temporary irrigation systems. No final Certificate of Occupancy shall be granted until an adequate bond or other security is posted for the completion of the landscaping, and the City is given written authorization to enter the property and install the required landscaping, in the event that the required landscaping has not been installed. The form of such written authorization shall be submitted to the City Attorney for review.
- (.11) Street Trees Not Typically Part of Site Landscaping. Street trees are not subject to the requirements of this Section and are not counted toward the required standards of this Section. Except, however, that the Development Review Board may, by granting a waiver or variance, allow for special landscaping within the right-of-way to compensate for a lack of appropriate on-site locations for landscaping. See subsection (.06), above, regarding street trees.
- (.12) Mitigation and Restoration Plantings. A mitigation plan is to be approved by the City's Development Review Board before the destruction, damage, or removal of any existing native plants. Plantings intended to mitigate the loss of native vegetation are subject to the following standards. Where these standards conflict with other

requirements of this Code, the standards of this Section shall take precedence. The desired effect of this section is to preserve existing native vegetation.

- A. Plant Sources. Plant materials are to be native and are subject to approval by the City. They are to be non-clonal in origin; seed source is to be as local as possible, and plants must be nursery propagated or taken from a pre-approved transplantation area. All of these requirements are to be addressed in any proposed mitigation plan.
- B. Plant Materials. The mitigation plan shall specify the types and installation sizes of plant materials to be used for restoration. Practices such as the use of pesticides, fungicides, and fertilizers shall not be employed in mitigation areas unless specifically authorized and approved.
- C. Installation. Install native plants in-suitable soil conditions. Plant materials are to be supported only when necessary because of extreme winds at the site. Where support is necessary, all stakes, guy wires or other measures are to be removed as soon as the plants can support themselves. Protect from animal and fowl predation and foraging until establishment.
- D. Irrigation. Permanent irrigation systems are generally not appropriate in restoration situations, and manual or temporary watering of new plantings is often necessary. The mitigation plan shall specify the method and frequency of manual watering, including any that may be necessary after the first growing season.
- E. Monitoring and Reporting. Monitoring of native landscape areas is the on-going responsibility of the property owner. Plants that die are to be replaced in kind and quantity within one year. Written proof of the survival of all plants shall be required to be submitted to the City's Planning Department one year after the planting is completed.



[Section 4.176 amended by Ordinance No. 536, 1/7/02]

 $CHAPTER \ 4-PLANNING \ AND \ LAND \ DEVELOPMENT \\ GENERAL \ DEVELOPMENT \ REGULATIONS$



Section 4.177. Street Improvement Standards.

Figures 21-24 and 26-29 deleted to make Sections 4.154 – 4.199.6 emailable.

Section 4.177. <u>Street Improvement Standards</u>.

This section contains the City's requirements and standards for pedestrian, bicycle, and transit facility improvements to public streets, or within public easements. The purpose of this section is to ensure that development, including redevelopment, provides transportation facilities that are safe, convenient, and adequate in rough proportion to their impacts.

- (.01) Development and related public facility improvements shall comply with the standards in this section, the Wilsonville Public Works Standards, and the Transportation System Plan, in rough proportion to the potential impacts of the development. Such improvements shall be constructed at the time of development or as provided by Section 4.140, except as modified or waived by the City Engineer for reasons of safety or traffic operations..
- (.02) Street Design Standards.
 - A. All street improvements and intersections shall provide for the continuation of streets through specific developments to adjoining properties or subdivisions.
 - 1. Development shall be required to provide existing or future connections to adjacent sites through the use of access easements where applicable. Such easements shall be required in addition to required public street dedications as required in Section 4.236(.04).
 - B. The City Engineer shall make the final determination regarding right-of-way and street element widths using the ranges provided in Chapter 3 of the Transportation System Plan and the additional street design standards in the Public Works Standards.
 - C. Rights-of-way.
 - 1. Prior to issuance of a Certificate of Occupancy Building permits or as a part of the recordation of a final plat, the City shall require dedication of rights-of-way in accordance with the Transportation System Plan. All dedications shall be recorded with the County Assessor's Office.
 - 2. The City shall also require a waiver of remonstrance against formation of a local improvement district, and all non-remonstrances shall be recorded in the County Recorder's Office as well as the City's Lien Docket, prior to issuance of a Certificate of Occupancy Building Permit or as a part of the recordation of a final plat.
 - 3. In order to allow for potential future widening, a special setback requirement shall be maintained adjacent to all arterial streets. The minimum setback shall be 55 feet from the centerline or 25 feet from the right-of-way designated on the Master Plan, whichever is greater.

Comment [KL1]: A revised version of Figure 25 to show the new low berm standard will be provided.

Section 4.179. Mixed Solid Waste and Recyclables Storage in New Multi-Unit Residential and Non-Residential Buildings.

- (.01) All site plans for multi-unit residential and non-residential buildings submitted to the Wilsonville Development Review Board for approval shall include adequate storage space for mixed solid waste and source separated recyclables. [Amended by Ordinance No. 538, 2/21/02.]
- (.02) The floor area of an interior or exterior storage area shall be excluded from the calculation of building floor area for purposes of determining minimum storage requirements.
- (.03) The storage area requirement shall be based on the predominant use(s) of the building. If a building has more than one of the uses listed herein and that use occupies 20 percent or less of the floor area of the building, the floor area occupied by that use shall be counted toward the floor area of the predominant use(s). If a building has more than one of the uses listed herein and that use occupies more than 20 percent of the floor area of the building, then the storage area requirement for the whole building shall be the sum of the requirement for the area of each use.
- (.04) Storage areas for multiple uses on a single site may be combined and shared.
- (.05) The specific requirements are based on an assumed storage height of four feet for solid waste/recyclables. Vertical storage higher than four feet but no higher than seven feet may be used to accommodate the same volume of storage in a reduced floor space. Where vertical or stacked storage is proposed, the site plan shall include drawings to illustrate the layout of the storage area and dimensions for the containers.
- (.06) The specific requirements for storage area are as follows:
 - A. Multi-unit residential buildings containing five-ten units shall provide a minimum storage area of 50 square feet. Buildings containing more than ten residential units shall provide an additional five square feet per unit for each unit above ten.
 - B. Non-residential buildings shall provide a minimum storage area of ten square feet, plus:
 - 1. Office: Four square feet per 1,000 square feet gross floor area (GFA);
 - 2. <u>Retail</u>: Ten square feet per 1,000 square feet GFA;
 - 3. <u>Wholesale / Warehouse / Manufacturing</u>: Six square feet per 1,000 square feet GFA; and
 - 4. Other: Four square feet per 1,000 square feet GFA.
- (.07) The applicant shall work with the City's franchised garbage hauler to ensure that site plans provide adequate access for the hauler's equipment and that storage area is adequate for the anticipated volumes, level of service and any other special circumstances which may result in the storage area exceeding its capacity. The hauler shall notify the City by letter of their review of site plans and make recommendations for changes in those plans pursuant to the other provisions of this section.
- (.08) Existing multi-unit residential and non-residential developments wishing to retrofit their structures to include storage areas for mixed solid waste and recycling may have their site plans reviewed and approved through the Class I Administrative Review

Section 4.180. Exceptions and Modifications - Projections into Required Yards.

process, according to the provisions of Section 4.035. Site plans for retrofitting existing developments must conform to all requirements of this Section, "Mixed Solid Waste and Recyclables Storage In New Multi-Unit Residential and Non-Residential Buildings," and 4.430, "Location, Design and Access Standards for Mixed Solid Waste and Recycling Areas," of the Wilsonville City Code. [Added by Ordinance #426 -April 4, 1994]

Section 4.180. Exceptions and Modifications - Projections into Required Yards.

- (.01) Certain non-structural architectural features are permitted to project into required yards or courts, without requiring the approval of a Variance or Reduced Setback Agreement, as follows:
 - A. Into any required yard:
 - 1. Architectural features may project into the required yard not more than two (2) inches for each foot of required setback.
 - Architectural features on buildings within the Coffee Creek Industrial Design Overlay District shall be subject to the applicable requirements in Section 4.134.
 - 3. Open, unenclosed fire escapes may project a distance not exceeding forty-eight (48) inches.
 - B. Into any required yard, adjoining a street or tract with a private drive: [Amended by Ord. 682, 9/9/10]
 - 1. Architectural features may project a distance not exceeding forty (40) inches.
 - 2. An uncovered porch, terrace, or patio extending no more than two and one-half (2 1/2) feet above the finished elevation may extend within three (3) feet of an interior side lot line, or within ten (10) feet of a front lot line or of an exterior side lot line.

Section 4.181. <u>Exceptions & Modifications - Height Limits</u>.

Except as stipulated in Sections 4.800 through 4.804, height limitations specified elsewhere in this Code shall not apply to barns, silos or other farm buildings or structures on farms; to church spires; belfries; cupolas; and domes; monuments; water towers; windmills; chimneys; smokestacks; fire and hose towers; flag poles; above-ground electric transmission, distribution, communication and signal lines, towers and poles; and properly screened mechanical and elevator structures.

Section 4.182. <u>Exceptions and Modifications - Setback Modifications</u>.

In any residential zone where the average depth of at least two (2) existing front yards on adjoining lots or within one hundred fifty (150) feet of the lot in question and within the same block front is less or greater than the minimum or maximum front yard depth prescribed elsewhere in this Code, the required depth of the front yard on such lot shall be modified. In such case, the front yard depth shall not be less than the average depth, nor more than the greater depth, of existing front yards on at least two (2) adjoining lots within one hundred and fifty (150) feet. In the case of a corner lot, the depth of the front yard may be reduced to that of the lot immediately adjoining, provided, however, that the depth of a front yard on any corner lot shall be at least ten (10) feet.

PAGE C - 77 Updated July 2013 Deleted: 2

Site Design Review

Sections 4.400 - 4.450

June 2015

WILSONVILLE CODE Planning and Land Development

CHAPTER 4 – SECTIONS 4.400 – 4.450 SITE DESIGN REVIEW

INDEX

SECTION	TITLE	PAGE NO.
4.400	Purpose	F - 1
4.420	JURISDICTION AND POWERS OF THE BOARD	F - 2
4.421	CRITERIA AND APPLICATION OF DESIGN STANDARDS	F - 3
	LOCATION, DESIGN AND ACCESS STANDARDS FOR	
4.430	MIXED SOLID WASTE AND RECYCLING AREAS	F - 4
4.440	Procedure	F - 6
4.441	EFFECTIVE DATE OF DECISIONS	F - 7
4.442	TIME LIMIT ON APPROVAL	F - 7
4.443	PRELIMINARY CONSIDERATION	F - 7
4.450	INSTALLATION OF LANDSCAPING	F - 7

CHAPTER 4 – PLANNING AND LAND DEVELOPMENT SITE DESIGN REVIEW INDEX PAGE F – i July 2013

SITE DESIGN REVIEW.

Section 4.400. Purpose.

- (.01) Excessive uniformity, inappropriateness or poor design of the exterior appearance of structures and signs and the lack of proper attention to site development and landscaping in the business, commercial, industrial and certain residential areas of the City hinders the harmonious development of the City, impairs the desirability of residence, investment or occupation in the City, limits the opportunity to attain the optimum use in value and improvements, adversely affects the stability and value of property, produces degeneration of property in such areas and with attendant deterioration of conditions affecting the peace, health and welfare, and destroys a proper relationship between the taxable value of property and the cost of municipal services therefor.
- (.02) The City Council declares that the purposes and objectives of site development requirements and the site design review procedure are to:
 - A. Assure that Site Development Plans are designed in a manner that insures proper functioning of the site and maintains a high quality visual environment.
 - B. Encourage originality, flexibility and innovation in site planning and development, including the architecture, landscaping and graphic design of said development;
 - C. Discourage monotonous, drab, unsightly, dreary and inharmonious developments;
 - D. Conserve the City's natural beauty and visual character and charm by assuring that structures, signs and other improvements are properly related to their sites, and to surrounding sites and structures, with due regard to the aesthetic qualities of the natural terrain and landscaping, and that proper attention is given to exterior appearances of structures, signs and other improvements;
 - E. Protect and enhance the City's appeal and thus support and stimulate business and industry and promote the desirability of investment and occupancy in business, commercial and industrial purposes;
 - F. Stabilize and improve property values and prevent blighted areas and, thus, increase tax revenues;
 - G. Insure that adequate public facilities are available to serve development as it occurs and that proper attention is given to site planning and development so as to not adversely impact the orderly, efficient and economic provision of public facilities and services.
 - H. Achieve the beneficial influence of pleasant environments for living and working on behavioral patterns and, thus, decrease the cost of governmental services and reduce opportunities for crime through careful consideration of physical design and site layout under defensible space guidelines that clearly define all areas as either public, semi-private, or private, provide clear identity of structures and

CHAPTER 4 – PLANNING AND LAND DEVELOPMENT SITE DESIGN REVIEW PAGE F - 1 JULY 2013 **Comment [KL1]:** These are used as application evaluation criteria. They appear consistent with the CCDOC, but using the purpose statements as criteria along with the CCDOD in Section 4.134 and the pattern book will be potentially confusing and duplicative. Section 4.420. Jurisdiction and Powers of the Board.

opportunities for easy surveillance of the site that maximize resident control of behavior -- particularly crime;

- I. Foster civic pride and community spirit so as to improve the quality and quantity of citizen participation in local government and in community growth, change and improvements;
- J. Sustain the comfort, health, tranquility and contentment of residents and attract new residents by reason of the City's favorable environment and, thus, to promote and protect the peace, health and welfare of the City.

Section 4.420. <u>Jurisdiction and Powers of the Board</u>.

- (.01) <u>Application of Section</u>. Except for single-family or two-family dwellings in any residential zoning district, in the Village zone, row houses or apartments, and Class II applications in the Coffee Creek Industrial Design Overlay District, no Building Permit shall be issued for a new building or major exterior remodeling of an existing building, and no Sign Permit, except as permitted in Sections 4.156.02 and 4.156.05, shall be issued for the erection or construction of a sign relating to such new building or major remodeling, until the plans, drawings, sketches and other documents required for a Sign Permit application have been reviewed and approved by the Board. [Amended by Ord. No. 538, 2/21/02.] [Amended by Ord. No. 557, 9/5/03.] [Amended by Ord. No. 704, 6/18/12]
- (.02) <u>Development in Accord with Plans</u>. Construction, site development and landscaping shall be carried out in substantial accord with the plans, drawings, sketches and other documents approved by the Board, unless altered with Board approval. Nothing in this subsection shall be construed to prevent ordinary repair, maintenance and replacement of any part of the building or landscaping which does not involve a substantial change from the purpose of Section 4.400. If the Board objects to such proposed changes, they shall be subject to the procedures and requirements of the site design review process applicable to new proposals.
- (.03) <u>Variances</u>. The Board may authorize variances from the site development requirements, based upon the procedures, standards and criteria listed in Section 4.196. Variances shall be considered in conjunction with the site design review process.

Section 4.421. Criteria and Application of Design Standards.

(.01) The following standards shall be utilized by the Board in reviewing the plans, drawings, sketches and other documents required for Site Design Review except for applications located within the Coffee Creek Industrial Design Overlay District, which are subject to the standards in Section 4.134. These standards are intended to provide a frame of reference for the applicant in the development of site and building plans as well as a method of review for the Board. These standards shall not be regarded as inflexible requirements. They are not intended to discourage creativity, invention and innovation. The specifications of one or more particular architectural



Section 4.421. Criteria and Application of Design Standards.

styles is not included in these standards. (Even in the Boones Ferry Overlay Zone, a range of architectural styles will be encouraged.)

- A. Preservation of Landscape. The landscape shall be preserved in its natural state, insofar as practicable, by minimizing tree and soils removal, and any grade changes shall be in keeping with the general appearance of neighboring developed areas.
- B. Relation of Proposed Buildings to Environment. Proposed structures shall be located and designed to assure harmony with the natural environment, including protection of steep slopes, vegetation and other naturally sensitive areas for wildlife habitat and shall provide proper buffering from less intensive uses in accordance with Sections 4.171 and 4.139 and 4.139.5. The achievement of such relationship may include the enclosure of space in conjunction with other existing buildings or other proposed buildings and the creation of focal points with respect to avenues of approach, street access or relationships to natural features such as vegetation or topography.
- C. Drives, Parking and Circulation. With respect to vehicular and pedestrian circulation, including walkways, interior drives and parking, special attention shall be given to location and number of access points, general interior circulation, separation of pedestrian and vehicular traffic, and arrangement of parking areas that are safe and convenient and, insofar as practicable, do not detract from the design of proposed buildings and structures and the neighboring properties.
- D. Surface Water Drainage. Special attention shall be given to proper site surface drainage so that removal of surface waters will not adversely affect neighboring properties of the public storm drainage system.
- E. Utility Service. Any utility installations above ground shall be located so as to have a harmonious relation to neighboring properties and site. The proposed method of sanitary and storm sewage disposal from all buildings shall be indicated.
- F. Advertising Features. In addition to the requirements of the City's sign regulations, the following criteria should be included: the size, location, design, color, texture, lighting and materials of all exterior signs and outdoor advertising structures or features shall not detract from the design of proposed buildings and structures and the surrounding properties.
- G. Special Features. Exposed storage areas, exposed machinery installations, surface areas, truck loading areas, utility buildings and structures and similar accessory areas and structures shall be subject to such setbacks, screen plantings or other screening methods as shall be required to prevent their being incongruous with the existing or contemplated environment and its surrounding properties. Standards for screening and buffering are contained in Section 4.176.
- (.02) The standards of review outlined in Sections (a) through (g) above shall also apply to all accessory buildings, structures, exterior signs and other site features, however related to the major buildings or structures.

Section 4.430. Location, Design and Access Standards for mixed Solid Waste and Recycling Areas

- (.03) The Board shall also be guided by the purpose of Section 4.400, and such objectives shall serve as additional criteria and standards.
- (.04) <u>Conditional application</u>. The Planning Director, Planning Commission, Development Review Board or City Council may, as a Condition of Approval for a zone change, subdivision, land partition, variance, conditional use, or other land use action, require conformance to the site development standards set forth in this Section.
- (.05) The Board may attach certain development or use conditions in granting an approval that are determined necessary to insure the proper and efficient functioning of the development, consistent with the intent of the Comprehensive Plan, allowed densities and the requirements of this Code. In making this determination of compliance and attaching conditions, the Board shall, however, consider the effects of this action on the availability and cost of needed housing. The provisions of this section shall not be used in such a manner that additional conditions either singularly or accumulatively have the effect of unnecessarily increasing the cost of housing or effectively excluding a needed housing type.
- (.06) The Board or Planning Director may require that certain paints or colors of materials be used in approving applications. Such requirements shall only be applied when site development or other land use applications are being reviewed by the City.
 - A. Where the conditions of approval for a development permit specify that certain paints or colors of materials be used, the use of those paints or colors shall be binding upon the applicant. No Certificate of Occupancy shall be granted until compliance with such conditions has been verified.
 - B. Subsequent changes to the color of a structure shall not be subject to City review unless the conditions of approval under which the original colors were set included a condition requiring a subsequent review before the colors could be changed.

Section 4.430. Location, Design and Access Standards for mixed Solid Waste and Recycling Areas

(.01) The following locations, design and access standards for mixed solid waste and recycling storage areas shall be applicable to the requirements of Section 4.179 of the Wilsonville City Code.

(.02) Location Standards:

- A. To encourage its use, the storage area for source separated recyclables shall be colocated with the storage area for residual mixed solid waste.
- B. Indoor and outdoor storage areas shall comply with Uniform Building and Fire Code requirements.
- C. Storage area space requirements can be satisfied with a single location or multiple locations and can combine with both interior and exterior locations.

Comment [KL2]: These standards and 4.179 would apply within the CCDOD.

Section 4.430. Location, Design and Access Standards for mixed Solid Waste and Recycling Areas

- D. Exterior storage areas can be located within interior side yard or rear yard areas. Minimum setback shall be three (3) feet. Exterior storage areas shall not be located within a required front yard setback, including double frontage lots.
- E. Exterior storage areas shall be located in central and visible locations on a site to enhance security for users.
- F. Exterior storage areas can be located in a parking area if the proposed use provides at least the minimum number of parking spaces required for the use after deducting the area used for storage. Storage areas shall be appropriately screened according to the provisions of Section 4.430 (.03), below.
- G. The storage area shall be accessible for collection vehicles and located so that the storage area will not obstruct pedestrian or vehicle traffic movement on the site or on public streets adjacent to the site.
- (.03) <u>Design Standards</u>.
 - A. The dimensions of the storage area shall accommodate containers consistent with current methods of local collection.
 - B. Storage containers shall meet Uniform Fire Code standards and be made of or covered with waterproof materials or situated in a covered area.
 - C. Exterior storage areas shall be enclosed by a sight obscuring fence, wall or hedge at least six (6) feet in height. Gate openings for haulers shall be a minimum of ten (10) feet wide and shall be capable of being secured in a closed or open position. In no case shall exterior storage areas be located in conflict with the vision clearance requirements of Section 4.177.
 - D. Storage area(s) and containers shall be clearly labeled to indicate the type of materials accepted.
- (.04) Access Standards.
 - A. Access to storage areas can be limited for security reasons. However, the storage area shall be accessible to users at convenient times of the day and to collect service personnel on the day and approximate time they are scheduled to provide collection service.
 - B. Storage areas shall be designed to be easily accessible to collection trucks and equipment, considering paving, grade and vehicle access. A minimum of ten (10) feet horizontal clearance and eight feet of vertical clearance is required if the storage area is covered.
 - C. Storage areas shall be accessible to collection vehicles without requiring backing out of a driveway onto a public street. If only a single access point is available to the storage area, adequate turning radius shall be provided to allow collection vehicles to safely exit the site in a forward motion. (Added by Ordinance #426, April 4, 1994.)

Section 4.440. Procedure.

Section 4.440. <u>Procedure.</u>

- (.01) <u>Submission of Documents</u>. A prospective applicant for a building or other permit who is subject to site design review shall submit to the Planning Department, in addition to the requirements of Section 4.035, the following:
 - A. A site plan, drawn to scale, showing the proposed layout of all structures and other improvements including, where appropriate, driveways, pedestrian walks, landscaped areas, fences, walls, off-street parking and loading areas, and railroad tracks. The site plan shall indicate the location of entrances and exits and direction of traffic flow into and out of off-street parking and loading areas, the location of each parking space and each loading berth and areas of turning and maneuvering vehicles. The site plan shall indicate how utility service and drainage are to be provided.
 - B. A Landscape Plan, drawn to scale, showing the location and design of landscaped areas, the variety and sizes of trees and plant materials to be planted on the site, the location and design of landscaped areas, the varieties, by scientific and common name, and sizes of trees and plant materials to be retained or planted on the site, other pertinent landscape features, and irrigation systems required to maintain trees and plant materials. An inventory, drawn at the same scale as the Site Plan, of existing trees of 4" caliper or more is required. However, when large areas of trees are proposed to be retained undisturbed, only a survey identifying the location and size of all perimeter trees in the mass in necessary.
 - C. Architectural drawings or sketches, drawn to scale, including floor plans, in sufficient detail to permit computation of yard requirements and showing all elevations of the proposed structures and other improvements as they will appear on completion of construction. Floor plans shall also be provided in sufficient detail to permit computation of yard requirements based on the relationship of indoor versus outdoor living area, and to evaluate the floor plan's effect on the exterior design of the building through the placement and configuration of windows and doors.
 - D. A Color Board displaying specifications as to type, color, and texture of exterior surfaces of proposed structures. Also, a phased development schedule if the development is constructed in stages.
 - E. A sign Plan, drawn to scale, showing the location, size, design, material, color and methods of illumination of all exterior signs.
 - F. The required application fee.
- (.02) As soon as possible after the preparation of a staff report, a public hearing shall be scheduled before the Development Review Board. In accordance with the procedures set forth in Section 4.010(2) and 4.012, the Development Review Board shall review and approve, approve with conditions, or deny the proposed architectural, site development, landscaping or sign plans of the applicant. If the Board finds that additional information or time are necessary to render a decision, the matter may be

Comment [KL3]: Sections 4.400 – 4.450 should continue to apply in the CCDOD.

Section 4.441. Effective Date of Decisions.

continued to a date certain. The applicant shall be immediately notified in writing of any such continuation or delay together with the scheduled date of review.

Section 4.441. <u>Effective Date of Decisions</u>.

A decision of the Board shall become effective fourteen (14) calendar days after the date of the decision, unless the decision is appealed to, or called up by, the Council. If the decision of the Board is appealed to, or called up by, the City Council, the decision of the Council shall become effective immediately.

Section 4.442. <u>Time Limit on Approval.</u>

Site design review approval shall be void after two (2) years unless a building permit has been issued and substantial development pursuant thereto has taken place; or an extension is granted by motion of the Board.

Section 4.443. <u>Preliminary Consideration</u>.

An applicant may request preliminary consideration by the Board of general plans prior to seeking a building permit. When seeking preliminary consideration, the applicant shall submit a site plan showing the proposed structures, improvements and parking, together with a general description of the plans. The Board shall approve or reject all or part of the applicant's general plan within the normal time requirements of a formal application. Preliminary approval shall be deemed to be approval of the final plan to the extent that the final design contains the characteristics of the preliminary design.

Section 4.450. Installation of Landscaping.

- (.01) All landscaping required by this section and approved by the Board shall be installed prior to issuance of occupancy permits, unless security equal to one hundred and ten percent (110%) of the cost of the landscaping as determined by the Planning Director is filed with the City assuring such installation within six (6) months of occupancy. "Security" is cash, certified check, time certificates of deposit, assignment of a savings account or such other assurance of completion as shall meet with the approval of the City Attorney. In such cases the developer shall also provide written authorization, to the satisfaction of the City Attorney, for the City or its designees to enter the property and complete the landscaping as approved. If the installation of the landscaping is not completed within the six-month period, or within an extension of time authorized by the Board, the security may be used by the City to complete the installation. Upon completion of the installation, any portion of the remaining security deposited with the City shall be returned to the applicant.
- (.02) Action by the City approving a proposed landscape plan shall be binding upon the applicant. Substitution of plant materials, irrigation systems, or other aspects of an approved landscape plan shall not be made without official action of the Planning Director or Development Review Board, as specified in this Code.
- (.03) All landscaping shall be continually maintained, including necessary watering, weeding, pruning, and replacing, in a substantially similar manner as originally approved by the Board, unless altered with Board approval.

Section 4.450. Installation of Landscaping.

(.04) If a property owner wishes to add landscaping for an existing development, in an effort to beautify the property, the Landscape Standards set forth in Section 4.176 shall not apply and no Plan approval or permit shall be required. If the owner wishes to modify or remove landscaping that has been accepted or approved through the City's development review process, that removal or modification must first be approved through the procedures of Section 4.010.

Tree Preservation and Protection

Sections 4.600 - 4.640.20

June 2015

WILSONVILLE CODE Planning and Land Development

CHAPTER 4 – SECTIONS 4.600 – 4.640.20 TREE PRESERVATION AND PROTECTION

INDEX

SECTION	TITLE	PAGE NO.
4.600	PURPOSE AND DECLARATION	H-1
4.600.20	APPLICABILITY OF SUBCHAPTER	H-2
4.600.30	TREE REMOVAL PERMIT REQUIRED	H-2
4.600.40	EXCEPTIONS	H-2
4.600.50	APPLICATION FOR TREE REMOVAL PERMIT	H - 3
4.610.00	APPLICATION REVIEW PROCEDURE	H-4
4.610.10	STANDARDS FOR TREE REMOVAL, RELOCATION OR REPLACEMENT	H-5
4.610.20	TYPE A PERMIT	H-7
4.610.30	TYPE B PERMIT	H-8
4.610.40	TYPE C PERMIT	H-10
4.610.50	TYPE D PERMIT	H - 11
4.620.00	TREE LOCATION, MITIGATION, OR REPLACEMENT	H-12
4.620.10	TREE PROTECTION DURING CONSTRUCTION	H - 13
4.620.20	MAINTENANCE AND PROTECTION STANDARDS	H-14
4.630.00	Appeal	H-15
4.630.10	DISPLAY OF PERMIT; INSPECTION	H - 15
4.630.20	VARIANCE FOR HARDSHIP	H-15
4.630.30	SEVERABILITY	H-15
4.640.00	VIOLATION; ENFORCEMENT	H – 15
4.640.10	ALTERNATIVE ENFORCEMENT	H - 16
4.640.20	RESPONSIBILITY FOR ENFORCEMENT	H-17

CHAPTER 4 – PLANNING AND LAND DEVELOPMENT TREE PRESERVATION AND PROTECTION INDEX

Section 4.610.40. Type C Permit

application to DRB under the Class II administrative review procedures of this Chapter.

- B. The DRB shall review and render a decision on any application referred by the Planning Director within sixty (60) days. The Planning Director shall review a completed permit application within thirty (30) days.
- C. The decision to grant or deny a Type B permit shall be governed by the standards established in WC 4.610.10.

Section 4.610.40. <u>Type C Permit</u>

- (.01) Approval to remove any trees on property as part of a site development application may be granted in a Type C permit. A Type C permit application shall be reviewed by the standards of this subchapter and all applicable review criteria of Chapter 4. Application of the standards of this section shall not result in a reduction of square footage or loss of density, but may require an applicant to modify plans to allow for buildings of greater height. If an applicant proposes to remove trees and submits a landscaping plan as part of a site development application, an application for a Tree Removal Permit shall be included. The Tree Removal Permit application will be reviewed in the Stage II development review process. The DRB shall review all Type C permits, with the exception of Class II development review applications located within the Coffee Creek Industrial Design Overlay District, where the Planning Director shall have review authority. Any plan changes made that affect trees after Stage II review of a development application shall be subject to review by the original approval authority. Where mitigation is required for tree removal, such mitigation may be considered as part of the landscaping requirements as set forth in this Chapter. Tree removal shall not commence until approval of the required Stage II application and the expiration of the appeal period following that decision. If a decision approving a Type C permit is appealed, no trees shall be removed until the appeal has been settled.
- (.02) The applicant must provide ten copies of a Tree Maintenance and Protection Plan completed by an arborist that contains the following information:
 - A. A plan, including a topographical survey bearing the stamp and signature of a qualified, registered professional containing all the following information:
 - 1. Property Dimensions. The shape and dimensions of the property, and the location of any existing and proposed structure or improvement.
 - 2. Tree survey. The survey must include:
 - a. An accurate drawing of the site based on accurate survey techniques at a minimum scale of one inch (1") equals one hundred feet (100') and which provides a) the location of all trees having six inches (6") or greater d.b.h. likely to be impacted, b) the spread of canopy of those trees, (c) the common and botanical name of those trees, and d) the approximate location and name of any other trees on the property.
 - b. A description of the health and condition of all trees likely to be impacted on the site property. In addition, for trees in a present or proposed public

CHAPTER 4 – PLANNING AND LAND DEVELOPMENT TREE PRESERVATION AND PROTECTION Deleted: , Deleted: and a Deleted: DRB