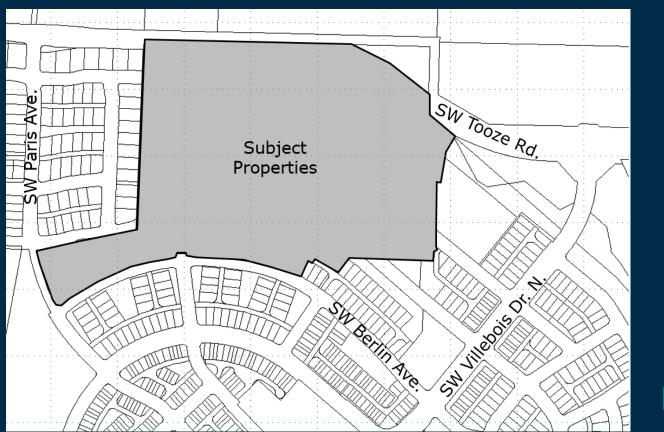


DRB Panel B Public Hearing November 26, 2018 Presented by: Daniel Pauly AICP, Senior Planner

Exhibit A2 DB18-0049 et. al.

Location



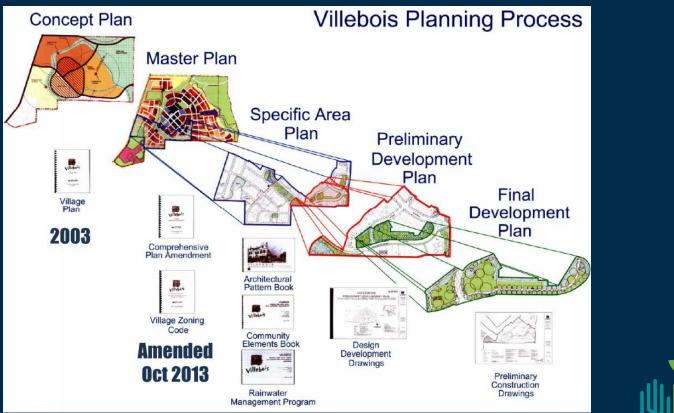


The Requests

- Zone Map Amendment
- Specific Area Plan North Amendment
 - Includes Refinements to the Villebois Village Master Plan
- Preliminary Development Plan
- Final Development Plan
- Tentative Subdivision Plat
- Type C Tree Plan
- Significant Resource Impact Review

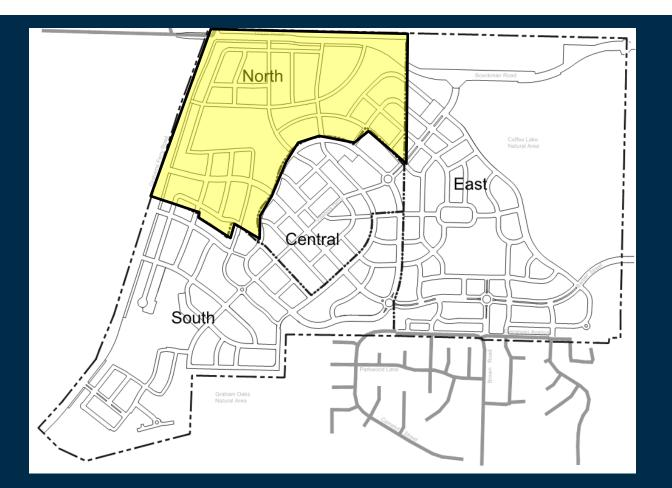


Villebois Process





Specific Area Plan North



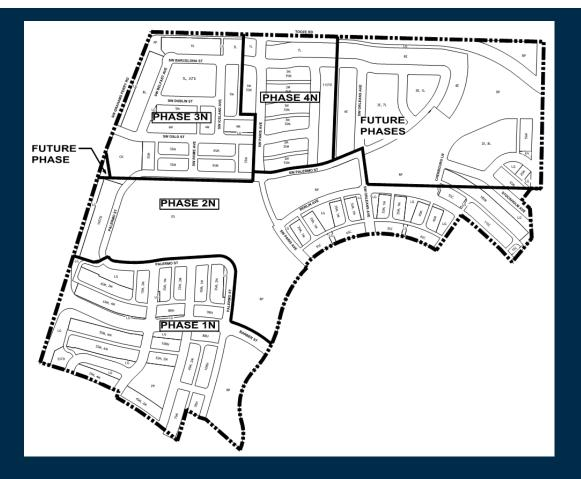


Specific Area Plan North



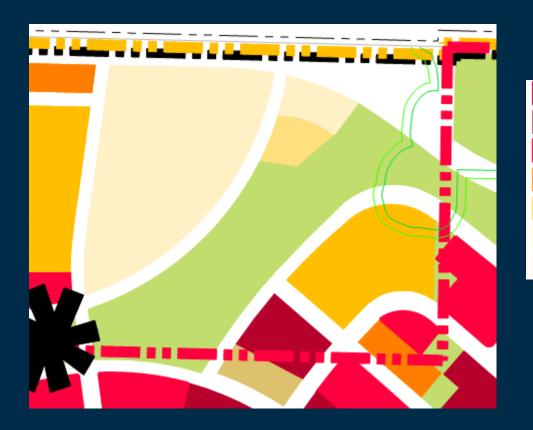


Specific Area Plan North





Villebois Master Plan



Master Plan Figure 1





Villebois Master Plan



Master Plan Figure 5B



Original Submittal July 2018





Original Submittal July 2018





Trees in Regional Park 6

Master Plan Descriptions

 RP 6: Regional Park component 6 preserves several large groves of trees . .



Trees and Development in General

Existing wooded areas, significant clumps/groves of trees and vegetation, and all trees with a diameter at breast height of six inches or greater shall be incorporated into the development plan and protected wherever feasible. WC 4.171 (.04) 2.





Current Proposal

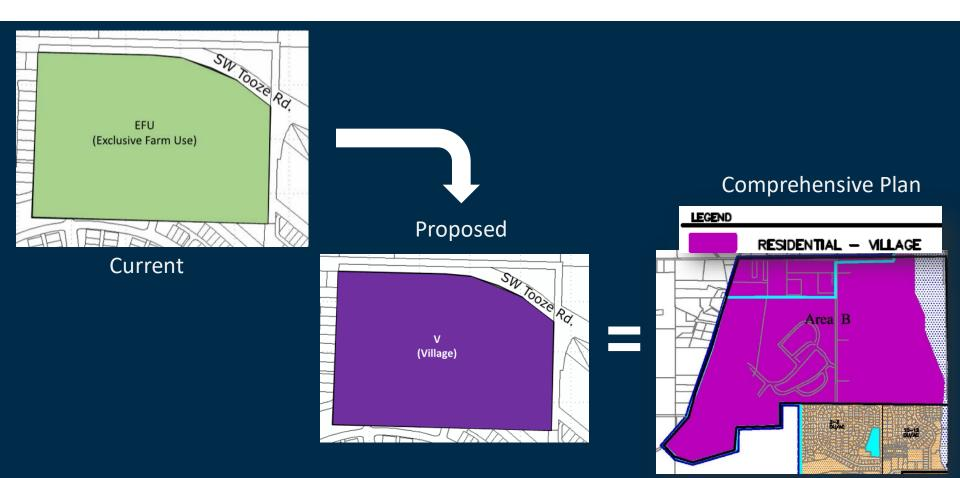




Current Proposal



Zone Map Amendment



SAP North Amendment

Adopt SAP Elements Not Previously Approved:

- Historic and Cultural Resource Inventory
- Tree Inventory
- Changes SAP and Master Plan Refinements:
- Street Network
- Parks, Trails, and Open Space
- Utilities
- Land Use and Density



SAP North Amendment

	Currently Approved Count in SAP N	Proposed Unit Count in SAP N	% Change
Medium/Standard/ Large/Estate	179	197	10%
Small Detached/ Small Cottage/ Row Homes/ Neighborhood Apt.	246	271	10%
Total	425	468	10%



SAP North Amendment



Preliminary Development Plan

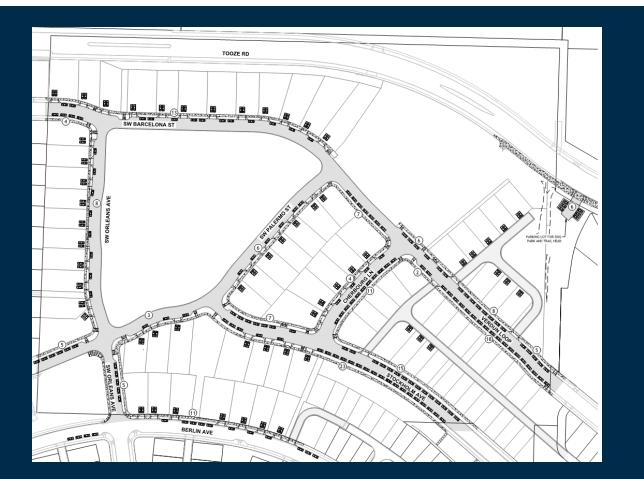


Traffic and Parking

Land Use (ITE Code)	Size	Average Trip Generation Rate	Number of New Trips (p.m. peak)		
			In	Out	Total
Basis of Traffic Impact Analysis (Jo	anuary 2016)				
Single Family Units (210)	440 units	1.01 trips/unit	280	164	444
Apartments (220)	10 units	0.62 trips/unit	4	2	6
		Total Trips	284	166	450
Current Plans (September 2018)					
Single Family Units (210)	468 units	1.01 trips/unit	298	175	473
		Total Trips	298	175	473
		Net New Trips	+14	+9	+23



Traffic and Parking



OFF STREET PARKING

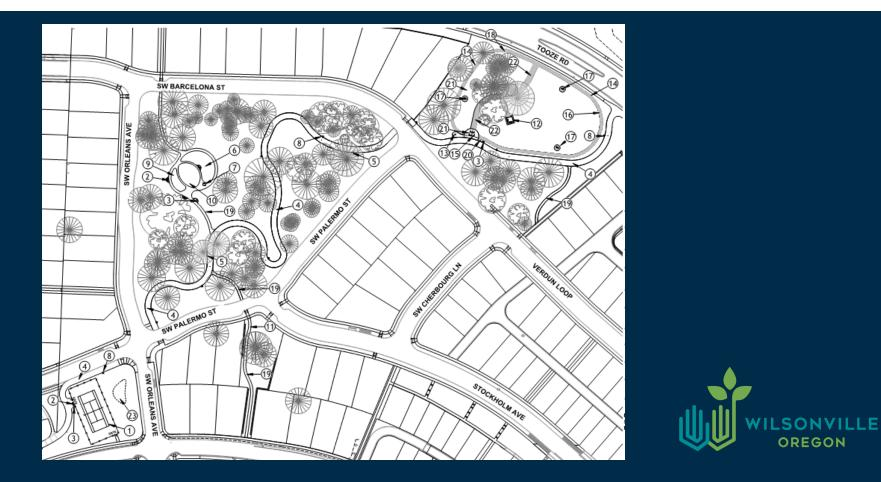
REQUIRED	
 SINGLE FAMILY HOUSES: 	
89 UNITS AT 1 SPACE/UNIT =	89 SPACES
PROVIDED	
 SINGLE FAMILY HOUSES: 	
30 - UNITS W/2 CAR GARAGE =	60 SPACES
59 - UNITS W/2 CAR GARAGE	
AND 2 DRIVEWAY SPACE =	236 SPACES
	296 SPACES

ON STREET PARKING

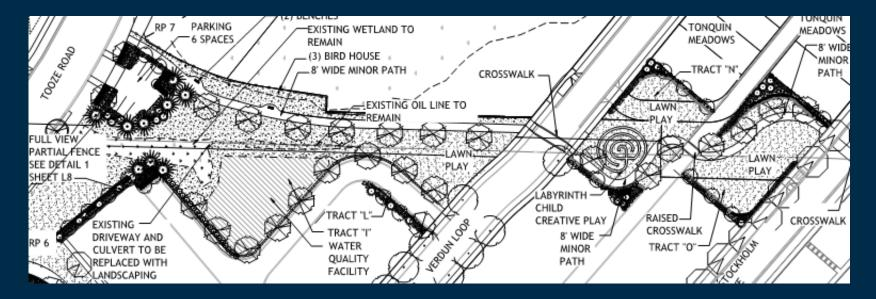
PROVIDED		
••	SINGLE FAMILY HOUSES:	
••	SW BARCELONA ST:	17 SPACES
••	SW ORLEANS AVE:	13 SPACES
••	SW PALERMO ST:	14 SPACES
••	SW CHERBOURG LN:	15 SPACES
••	SW STOCKHOLM AVE:	45 SPACES
••	SW VERDUN LP:	46 SPACES
••	SW BERLIN AVE:	11 SPACES
••	PARKING LOT FOR PARK:	6 SPACES
		167 SPACES
TOTAL P	PARKING REQUIRED:	89 SPACES
TOTAL F	PARKING PROVIDED:	463 SPACES



Final Development Plan



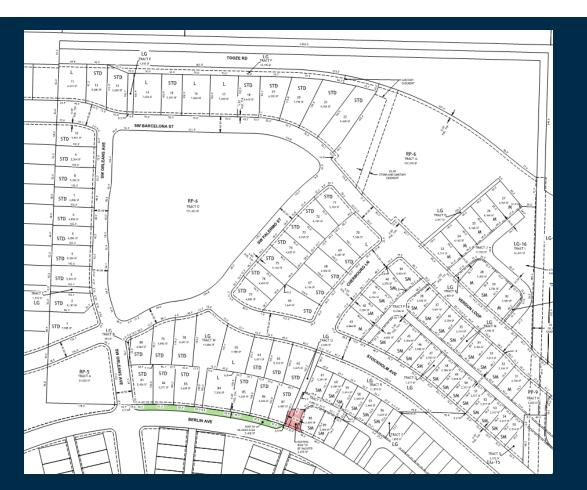
Final Development Plan







Tentative Subdivision Plat





Type C Tree Plan

Figure 1. Count of Trees by Species and Condition Rating – Villebois PDP 5N Clermont.

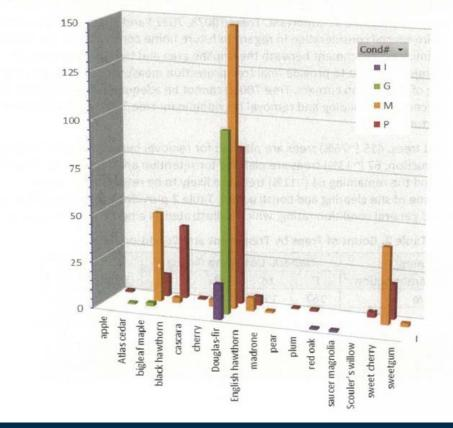


Table 2. Count of Trees by Treat	ment and Condition Rating.
----------------------------------	----------------------------

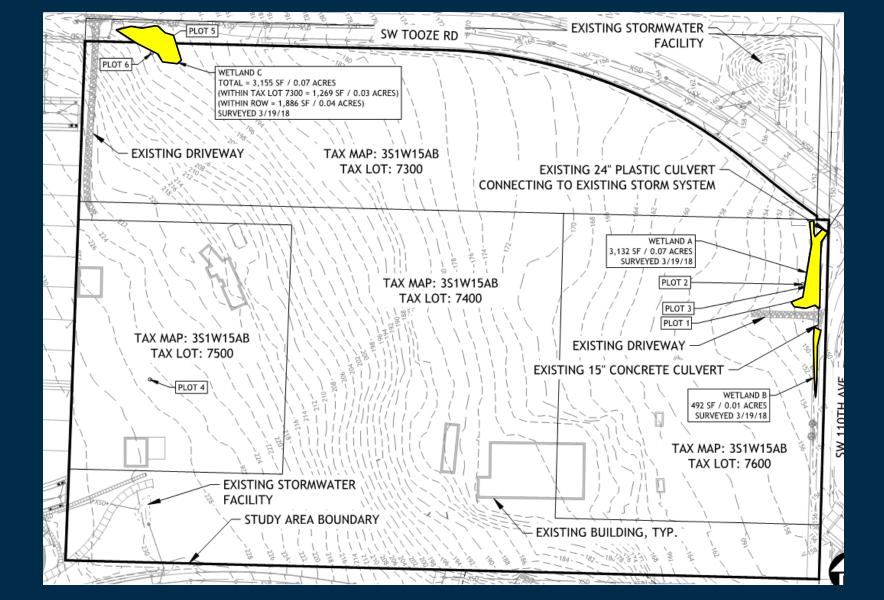
Treatment	General Condition Rating					
Recommendation	Р	Μ	G	I	Total	%
Remove	167	196	45	7	415	76%
Retain	-	12	44	11	67	13%
Likely to Retain	-	47	11	3	61	11%
Total	167	255	100	21	543	100%
Percent	31%	47%	18%	4%	543	



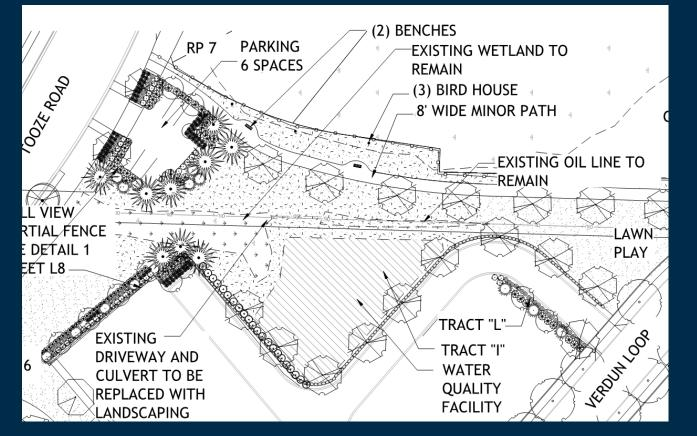
Significant Resource Impact Report







Significant Resource Impact Report





Questions & Corrections

