Clermont





www.PolygonHomes.com

POLYGON A NORTHWEST COMPANY



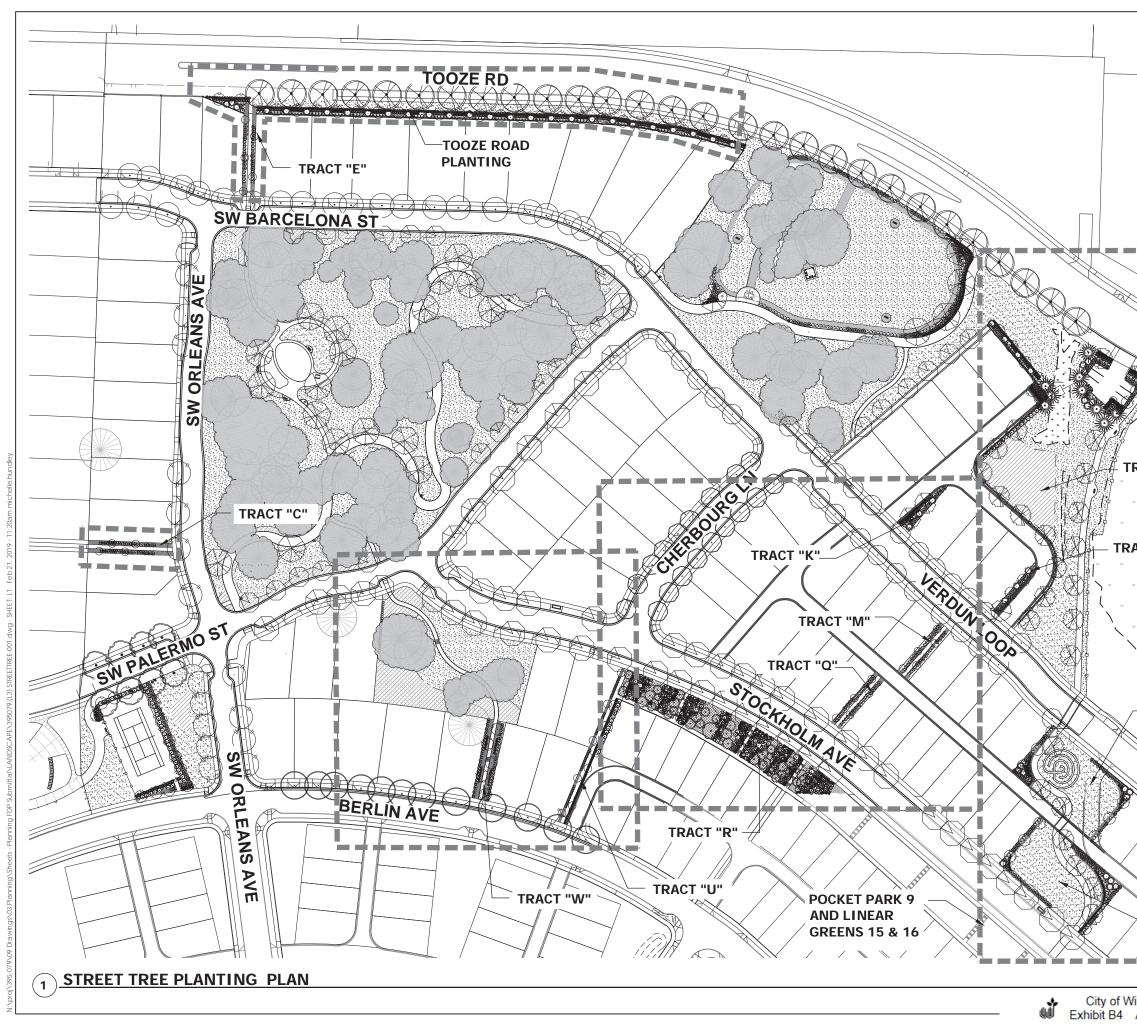




City of Wilsonville Exhibit B3 AR19-0004

цЩ.

Pacific Community Design



	Pacific Community Design 12564 SW Main Street Tigard, OR 97223 [T] 503-941-9484 DATE: 09/28/2018 REVISIONS NO. DATE DESCRIPTION
RACT "I"	PDP 5N CLERMONT AT VILLEBOIS
ACT "L" ACT "L" ACT "L" ACT "L" ACT "N" ACT NOTE: SEE SHEET L5 AND L6 FOR TRACT AND POCKET PARK PLANTING	Final Development Plan STREET TREE PLANTING PLAN
PLANS SEE SHEETS L2 FOR TRACT AND POCKET PARK 9 LEGENDS, NOTES & DETAILS. SEE SHEET L2 FOR STREET TREE LEGEND, NOTES AND DETAILS. TRACT "O" SCALE 0 25 50 1 INCH = 50 FEET VISION VISION	PROJECT NO.: 395-079 TYPE: PLANNING REVIEWED BY: JJK

STREET TREE LEGEND:				
QTY.	SYMBOL	BOTANICAL NAME /	SIZE	SPACING
12	×—	– WHITE OAK Quercus ALBA	2" cal., B&B	30' o.c.
29		 AUTUMN APPLAUSE ASH Fraxinus americana 'Autumn Applause' 	2" cal., B&B	30' o.c.
52		 ACER x FREEMANII 'AUTUMN BLAZE' Autumn Blaze Maple 	2" cal., B&B	30' o.c.
18		 ZELKOVA SERR. 'GREEN VASE' Green Vase Zelkova 	2" cal., B&B	30' o.c.
28		 RED OAK Quercus rubra 	2 1/2" cal., B&B	40' o.c.
8	\bigcirc	 QUERCUS ROBUR English Oak 	2" cal., B&B	30' o.c.
25	· · ·	 FAGUS SYLVATICA European Beech 	2 " cal., B&B	30' o.c.
17	×	 YELLOWWOOD CLADRASTIS KENTUKEA 	2 " cal., B&B	30' o.c.

GENERAL NOTES: LANDSCAPE PLAN

- THE CONTRACTOR SHALL VERIFY WITH OWNER AND UTILITY COMPANIES THE LOCATIONS OF ALL UTILITIES PRIOR TO CONSTRUCTION. THE THE CONTRACTOR SHALL DETERMINE IN THE FIELD THE ACTUAL LOCATIONS OF ALL EVISITING UTILITIES WHETHER SHOWN ON THE PLANS OR NOT. THE CONTRACTOR SHALL CALL UTILITY PROTECTION SERVICE 72 HOURS PRIOR TO CONSTRUCTION. THE CONTRACTOR SHALL EXAMINE FINISH SURFACE, GRADES, TOPSOIL QUALITY AND DEPTH. DO NOT START ANY WORK UNTIL UND OPERATION SHALL EXAMINE FINISH SURFACE, GRADES, TOPSOIL QUALITY AND DEPTH. DO NOT START ANY WORK UNTIL
- UNSATISFACTORY CONDITIONS HAVE BEEN CORRECTED, VERIFY LIMITS OF WORK BEFORE STARTING

- CONTRACTOR TO REPORT ALL DAMAGES TO EXISTING CONDITIONS AND INCONSISTENCIES WITH PLANS TO ODR.
 ALL PLANT MASSES TO BE CONTAINED WITHIN A BARK MULCH BED, UNLESS NOTED OTHERWISE.
 BED EDGE TO BE NO LESS THAN 12" AND NO MORE THAN 18" FROM OUTER EDGE OF PLANT MATERIAL BRANCHING. WHERE GROUND-COVER OCCURS, PLANT TO LIMITS OF AREA AS SHOWN.
- CONTRACTOR SHALL MAINTAIN POSITIVE DRAINAGE IN ALL LANDSCAPE BEDS AND ALL LAWN AREAS. CONTRACTOR TO FINE GRADE AND ROCK-HOUND ALL TURF AREAS PRIOR TO SEEDING, TO PROVIDE A SMOOTH AND CONTINUAL SURFACE, FREE OF IRREGULARITIES (BUMPS OR DEPRESSIONS) & EXTRANEOUS MATERIAL OR DEBRIS.
- OUANTITIES SHOWN ARE INTENDED TO ASSIST CONTRACTOR IN EVALUATING THEIR OWN TAKE-OFFS AND ARE NOT GUARANTEED AS ACCURATE REPRESENTATIONS OF REQUIRED MATERIALS. THE CONTRACTOR SHALL BE RESPONSIBLE FOR HIS BID QUANTITIES AS REQUIRED BY THE PLANS AND SPECIFICATIONS. IF THERE IS A DISCREPANCY BETWEEN THE NUMBER LABELED ON THE PLANT TAG AND THE QUANTITY OF GRAPHIC SYMBOLS SHOWN, THE GRAPHIC SYMBOL QUANTITY SHALL GOVERN. 9. COORDINATE LANDSCAPE INSTALLATION WITH INSTALLATION OF UNDERGROUND SPRINKLER AND DRAINAGE SYSTEMS. 10. WITH THE EXCEPTION OF THOSE TREES INDICATED ON THE TREE REMOVAL PLAN, CONTRACTOR SHALL NOT REMOVE ANY TREES DURING
- CONSTRUCTION WITHOUT THE EXPRESS WRITTEN CONSENT OF THE ODR. EXISTING VEGETATION TO REMAIN SHALL BE PROTECTED AS DIRECTED BY THE ODR.
- 11. WHERE PROPOSED TREE LOCATIONS OCCUR UNDER EXISTING OVERHEAD UTILITIES OR CROWD EXISTING TREES, NOTIFY ODR TO ADJUST TREE LOCATIONS.
- 12. LANDSCAPE MAINTENANCE PERIOD BEGINS IMMEDIATELY AFTER THE COMPLETION OF ALL PLANTING OPERATIONS AND WRITTEN NOTIFICATION TO THE ODR. MAINTAIN TREES, SHRUBS, LAWNS AND OTHER PLANTS UNTIL FINAL ACCEPTANCE OR 90 DAYS AFTER NOTIFICATION AND ACCEPTANCE, WHICHEVER IS LONGER.
- NOTIFICATION AND ACCEPTANCE, WHICHEVER IS LONGER. 13. REMOVE EXISTING WEEDS FROM PROJECT SITE PRIOR TO THE ADDITION OF ORGANIC AMENDMENTS AND FERTILIZER. APPLY AMENDMENTS AND FERTILIZER PER THE RECOMMENDATIONS OF THE SOIL ANALYSIS FROM THE SITE. 14. BACK FILL MATERIAL FOR TREE AND SHRUB PLANTING SHALL CONTAIN: ONE PART FINE GRADE COMPOST TO ONE PART TOPSOIL BY
- VOLUME, BONE MEAL PER MANUFACTURE'S RECOMMENDATION, AND SLOW RELEASE FERTILIZER PER MANUFACTURER'S
- VOLUME, BONE MEAL PER MANUFACTURE'S RECOMMENDATION, AND SLOW RELEASE FERTILIZER PER MANUFACTURER'S RECOMMENDATION. 15. GROUND COVERS AND PERENNIALS SHALL BE PLANTED WITH A MAXIMUM 2 INCH COVER OF BARK MULCH WITH NO FOLIAGE COVERED. 16. CONTRACTOR SHALL OBTAIN WRITTEN APPROVAL FOR ALL PLANT MATERIALS UBSTITUTIONS FROM THE LANDSCAPE ARCHITECT PRIOR TO INSTALLATION. PLANT SUBSTITUTIONS WITHOUT PRIOR WRITTEN APPROVAL THAT DO NOT COMPLY WITH THE DRAWINGS AND SPECIFICATIONS MAY BE REJECTED BY THE LANDSCAPE ARCHITECT AT NO COST TO THE OWNER. THESE ITEMS MAY BE REQUIRED TO BE REPLACED WITH PLANT MATERIALS THAT ARE IN COMPLIANCE WITH THE DRAWINGS. 17. ALL PLANT MATERIALS SHALL BE NURSERY GROWN WITH HEALTHY ROOT SYSTEMS AND FULL BRANCHING, DISEASE AND INSECT FREE AND WITHOUT DEFECTS SUCH AS SUN SCALD, ABRASIONS, INJURIES AND DISFIGUREMENT. 18. ALL PLANT MATERIAL SHAL ABAT THE SIZE AND DIAST AND DISFIGUREMENT. 18. ALL PLANT MATERIAL SHALL BE INSTALLED AT THE SIZE AND DISFICIEMEMENT.

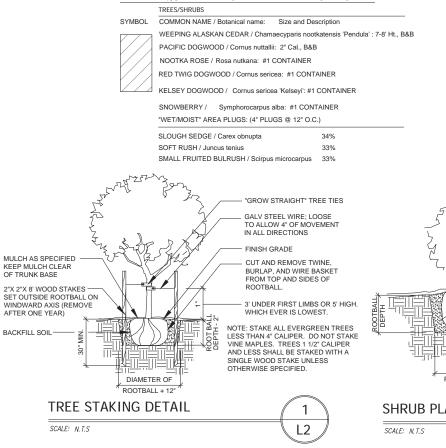
110.0017410	
TREES	
SYMBOL	COMMON NAME / BOTANICAL NAME: SIZE AND DESCRIPTION
	VINE MAPLE / ACER CIRCINATUM: 8' HT., MULTI-TRUNK
	INCENSE CEDAR / CALOCEDRUS DECURRENS: 8' HT., B&B
	CAPITAL SELECT FLOWERING PEAR / PYRUS CALLERYANA 'CAPITAL' : 2" CAL
	RED SUNSET MAPLE / ACER RUBRUM 'FRANKSRED': 2 CAL., B&B
	GREENSPIRE LINDEN / TILIA CORDATA 'GREENSPIRE': 2" CAL., B&B
	CHINESE REDBUD / CERCIS CHINENSIS: 2" CAL., B&B
-	SLENDER HINOKI FALSE CYPRESS /CHAMAECYPARIS OBTUSA 'GRACILIS': 6-8
	COLUMNAR EASTERN WHITE PINE PINUS STROBUS 'FASTIGIATA': 6'-8' HT., AS
SHRUBS	
SYMBOL	COMMON NAME / BOTANICAL NAME: SIZE AND DESCRIPTION
⊛	DWARF BURNING BUSH / EUONYMUS ALATA 'COMPACTA': 5 GAL.
ō	DAVID VIBURNUM / VIBURNUM DAVIDII: 2 GAL.
•	'CRIMSON PYGMY' BARBERRY / BERBERIS THUNBERGII 'CRIMSON PYGMY': 2
θ	FOREST FLAME PIERIS / PIERIS JAPONICA 'FOREST FLAME': 2 GAL.
	OTTO LUYKEN CHERRY LAUREL / PRUNUS LAUROCERASUS 'OTTO LUYKEN' : 2
Q	DWARF BURNING BUSH / EUONYMUS ALATA 'COMPACTA': 3 GAL.
<u>.</u>	DOUBLFILE VIBURNUM / VIBURNUM P. TOMENTOSUM: 3 GAL.
	MOPS MUGO PINE / PINUS MUGO 'MOPS': 3 GAL.
	WICHITA BLUE JUNIPER / JUNIPERUS SCOPULORUM 'WICHITA': 6' HT.
ORNAMENTA	
SYMBOL	COMMON NAME / BOTANICAL NAME: SIZE AND DESCRIPTION
*	DWARF FOUNTAIN GRASS / PENNISETUM ALOPECUROIDES 'HAMELN': 1 GAL.,
©	PURPLE FOUNTAIN GRASS /PENNISETUM SETACEUM 'RUBRUM': 2 GAL., 30" O
×	JAPANESE BLOOD GRASS / IMPERATA CYLINDRICA 'RED BARON': 2 GAL.
	VARIEGATED JAPANESE SILVER GRASS MISCANTHUS SINENSIS 'VARIEGATUS
••••••	BLUE OAT GRASS / HELICTOTRICHON SEMPERVIRENS: 2 GAL., 2' O.C.
LAWN AND G	ROUND COVER
SYMBOL (CODE COMMON NAME / BOTANICAL NAME: SIZE AND DESCRIPTI

LAW

SYMBOL	CODE	COMMON NAME / BOTANICAL NAME:	SIZE AND DESCRIP
	LAWN	PRO-TIME 309 (SUPREME MIX) GRASS AT A RATE OF 8LBS/1000 SQUARE FEE	
HHH	MULCH	DOUGLAS FIR BARK MULCH- MEDIUM	GRIND 2" LAYER
NOTE:			

1) LANDSCAPE AREAS WILL BE PROVIDED WITH AN AUTOMATIC UNDERGROUND IRRIGATION SYSTEM DESIGNED BY CONTRACTOR. CONTRACTOR WILL PROVIDE MATERIALS AND INSTALL ALL IRRIGATION DOWNSTREAM OF THE WATER METER

WATER QUALITY FACILITY PLANTING LEGEND



TRACT AND POCKET PARK PLANTING LEGEND

B&B

-8' HT., AS SHOWN SHOWN

GAI

: 2 GAL.

. 18" O.C. O.C.

JS': 2 GAL.

TION ND HOPKINS, LTD.

MULCH AS SPECIFIED, KEEP MULCH CLEAR OF SHRUB 53 STEM BASE BACKFILL SOIL FINISHED GRADE SCARIFY EDGES AND BOTTOM OF HOLE DIAMETER OF ROOT BALL + 12 SHRUB PLANTING DETAIL 2 L2

Pacit Com Desi	munity
Tigar	W Main Street d, OR 97223)3-941-9484
DATE:	09/28/2018

REVISIONS

DESCRIPTION

NO. DATE

PDP 5N
CLERMONT
AT VILLEBOIS

Final Development Plan

PLANTING LEGEND AND PLANTING DETAILS

PROJECT NO.: TYPE: REVIEWED BY:

395-079 PLANNING JJK





LEGEND

LEGEND			
1	TENNIS COURT, ASPHALT WITH LIQUID APPLIED ACRYLIC SURFACE, COURT FENCE 10' HEIGHT BLACK CHAINLINK WITH 2 SINGLE LEAF GATES		
2	BENCH		
3	TRASH RECEPTACLE		
4	TONQUIN REGIONAL TRAIL		
5	ROCKERY WALL		
6	LAWN PLAY		
7	PICNIC TABLE		
8	PEDESTRIAN POLE LIGHT		
9	PLAY AREA- TOTLOT		
10	PLAY AREA- YOUTH LOT		
11	STAIRS		
12	12' x 12' DOG PARK SHELTER WITH 2 BENCHES		
13	DOG WASH STATION MINOR WATER FEATURE		
14	PERIMETER DOG PARK 4' HEIGHT BLACK CHAINLINK FENCE		
15	LARGE DOG PARK ENTRY/EXIT DOUBLE GATES		
16	LARGE DOG PARK 5' WIDE WOODCHIP PATH ALONG FENCE LINE		
17	DOG PARK BENCH IN WOODCHIPS		
18	SMALL DOG PARK 5' WIDE WOODCHIP PATH ALONG FENCE LINE		
19	5' WIDE SIDEWALK		
20	DOG PARK PET WASTE STATION		
21)	LITTLE DOG AREA- SINGLE ENTRY/EXIT GATE		
22	INTERIOR DOG PARK 4' HEIGHT BLACK CHAINLINK FENCE		
23	EXISTING WATER QUALITY FACILITY TO REMAIN		
NOTE: SEE DRAWING L7 AND L8 FOR DETAILS			
	SCALE 50 0 25 50		

= 50 FEET

Community Design
12564 SW Main Street Tigard, OR 97223 [T] 503-941-9484
DATE: 09/28/2018
REVISIONS NO. DATE DESCRIPTION
PDP 5N
CLERMONT
AT VILLEBOIS
Final Development Plan
CAVALLO PARK
LAYOUT PLAN
PLAN
PROJECT NO.: 395-079 TYPE: PLANNING REVIEWED BY: JJK

.5



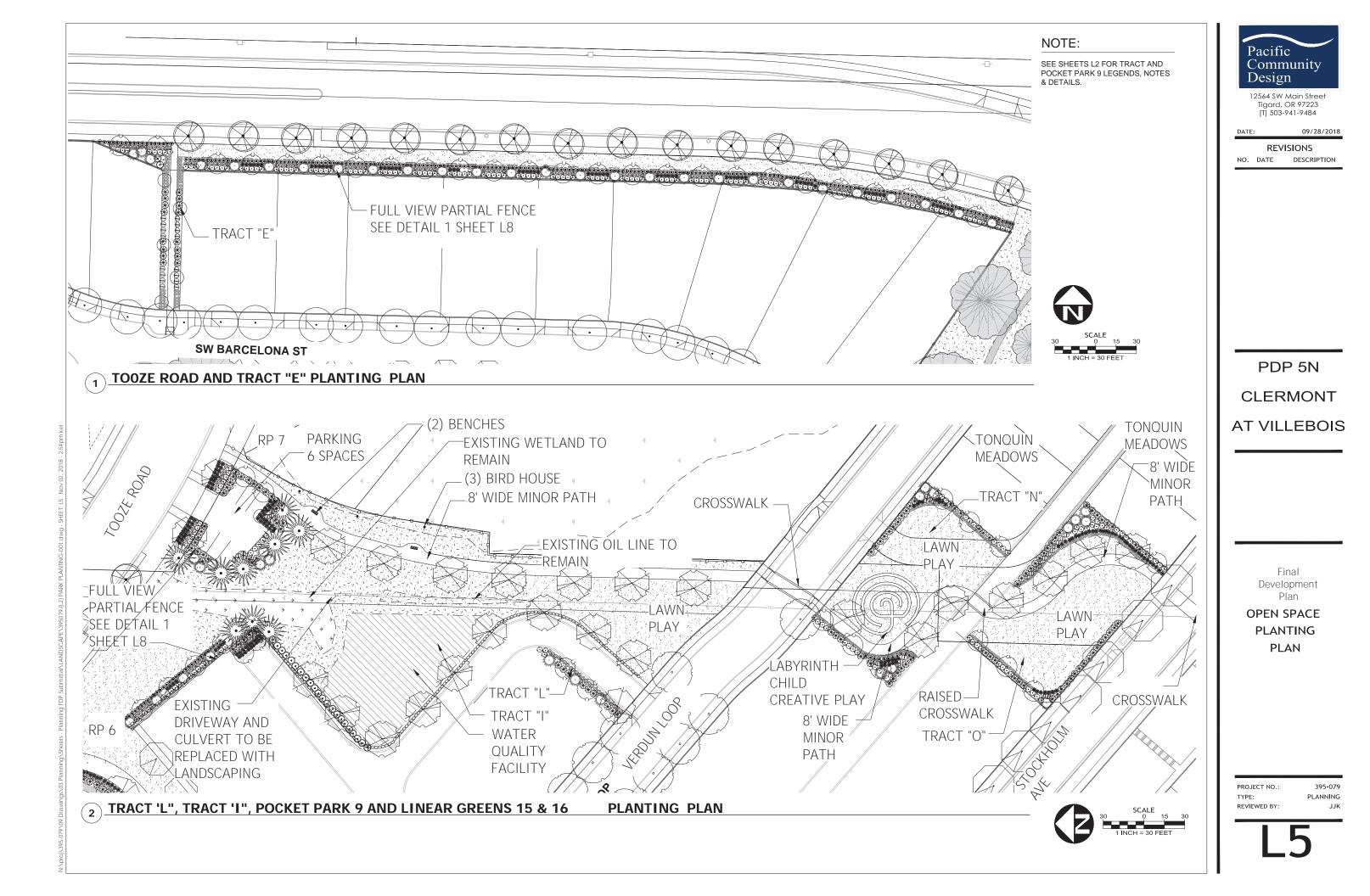
			<u> </u>
ND:		I	2,2
λ	STREET TREES: SEE STREET TREE PLANTING PLAN L1 AND L2))
$\frac{1}{2}$	SHADE TREES - 2" CAL. / SPACING VARIES RED SUNSET MAPLE / ACER RUBRUM 'FRANKSRED'		12
8)	EMERALD VASE LACEBARK ELM / ULMUS PARVIFOLIA 'EMERALD VASE' ENCLISH OAK / DUERCUS ROBUR WHITE OAK / DUERCUS ALBA RED OAK / DUERCUS RUBRA MERICAN HOPHORBEMM / OSTRYA VIRGINIANA		
)	BLOODGOOD LONDON PLANETREE - PLATANUS ACERIFOLIA 'BLOODGOOD' SMALL ORNAMENTAL TREES- 2" CAL. SPACING VARIES	DATE	Ξ:
	CHIESE REDBUD / CERCIS CHIRENSIS: 2" CAL., BAB CAPITAL SELECT FLOWERING PEAR / PYRUS CALLERYANA "CAPITAL": 2" CAL., BAB BIREINAN PUNJ / PRUNJS X BILERINA". 2" CAL. BAB CHIRESE KOUSA DOCOVOOD / CORNUS KOUSA "CHIRENSIS". 2" CAL., BAB JAPANESE MARE'A CARE PALIATUMI I: E HT.	NO.	(
	VOSHINO FLOWERING CHERRY / PRUNUS X YEDOENSIS: 2" CAL., B&B —EVERGREEN TREES - 8' HGT.		
	DOUGLAS FIR / PSEUDOTSUGA MENZIESII: 8' HT., BAB WESTERN NHTE PINE / PINUS MONTCOLA: 9' HT., BAB WESTERN RED CORA / THULAR / HLATA RA 5' HT. LILAND CYPRESS / CUPRESSOCPARIS LEYLANDIL: 8-10' HT., BAB PYRMIDIAL ATLAS CERAR / CEDUS LATANTICA TASTICIATA'		
\ \	INCENSE CEDAR / CALOCEDRUS DECURRENS COLUMNAR EASTERN WHITE PINE / PINUS STROBUS FASTIGIATA		
) —	-NATIVE TREES IN NATIVE PLANTING AREAS - 3' HT. / SPACING VARIES BIGLEAF MAPLE / ACER MACROPHYLLUM: 3' HT.,		
	BLACK HAWTHORNE / CRATAEGUS DOUGLASII: 3' HT., PACIFIC DOGWOOD / CORUUS NUTTALLII: 3' HT., ORECON ASH / PRAVINUS AITTOLIK: 5' HT., ORNAMENTAL GRASSES AND GROUNDCOVERS - 1-2 GAL.		
	DWARF FOUNTAIN GRASS /PENNISETUM ALOPECUROIDES ' HAMLEN'		
	BLUE GAT GAASS / HELICTOTRICHON SEMPERVIENS PORTE-FOUNTAIN GASS / PRIVISETUM SETACELM RUBRIM "MASSACHSETTS KINNIKINGK" / ARCTOSTAPHYOS UVA-URSI MASS." BEARBERRY COTAUSTER / COTOSTAPHYOS UVA-URSI MASS." BEARBERRY COTAUSTER / COTOSTAFE DAMMERI SCARLET MEIDILAND ROSE / ROSA MEIDILAND 'MEIKROTAL'		
	SMALL ORNAMENTAL SHRUBS - 3 GAL. DAVID VIBURNUM / VIBURNUM DAVIDII		
	ISANTI REDOSER DOGWOOD / CORNUS SERICEA 'ISANTI' ANTHONY WATERER SPIREA / SPIREA BUNALDA 'ANTHONY WATERER' COMPACT JAPANESE HOLLY /ILEX CRENATA 'COMPACTA' CYMISON PYGANY BARBERKY / SHERERIST 'HUNBERGI' CRIMSON PYGMY'	-	
	AZALEA / VARIES		
	MEDIUM TO LARCE ORNAMENTAL SHRUBS. 3 GAL SHOWA-NO-SAKAE CAMELIJA / CAMELIJA / SASNIOUN-SHOWA-NO-SAKAE' FORST FLAME PIEMS / PIEMS JAPONICA / TOREST FLAME' RHODOGENDRON 'JEAN MARIE DE MONTEGUE' NIKKO BULE' PIEMSKEA / HYDDANGEA MACROPHYLA NIKKO BULE'	C	;L
	RENAISSANCE SPIREA / SPIREA VANHOUTTET RENAISSANCE DOUBLITE VIBURNIUA / VIBURNIUA P. TONENTOSUM: 24°-30° HT. THUNBERG SPIREA / SPIREA HUNBERGII OTTO LUYKEN LAUREL / PRUNUS LAURCCERSUS 'OTTO LUYKEN'	AT	-
2	NATIVE PLANT MIX WITH LOW GROW NATIVE GRASSES - 2 GAL. RED FLOWERING CURRENT / RIBES SANGUINEUM	-	
2	OPECGON CRAPE / MAH-KONIA NERVOSA PACIFIC INITESANK / PHYSOCARPUS CAPITATUS SNOWERRY / STAMPHOROCARPUS ALBA RED TWIG DOCHOOD / CORNUS SRIFCEA SHINY LEAF SPIRAEA / SPIRAEA BETULIFOLIA SALAL / CAULTIFIKEN SHALLON		
	LOW GROW MEADOW MIX		
/ ".	SUNMARK SEEDS / NATIVE RIPARIAN MIX: 1-LB PER 1,000 S.F OR APPROVED EQUA SUNMARK SEEDS / NATIVE POLLINATOR SEED MIX: 1-LB PER 1,000 S.F.		
	LAWN FINE LAWN, SEED	-	
\sim	EXISTING TREE GROVE TO REMAIN		
	EXISTING UNDERSTORY TO REMAIN. ERADICATE AND REMOVE ALL NON-NATIVE AND INVASIVE PLANT MATERIAL		
2	WATER QUALITY FACILITY SEE SHEET L2 FOR PLANT LIST	C,	<u>م</u>
*	WETLAND PLANTING TO REMAIN		ŀ
		_	
		PRO. TYPE REVI	:
		-	
	50 0 25 50 1 INCH = 50 FEET		

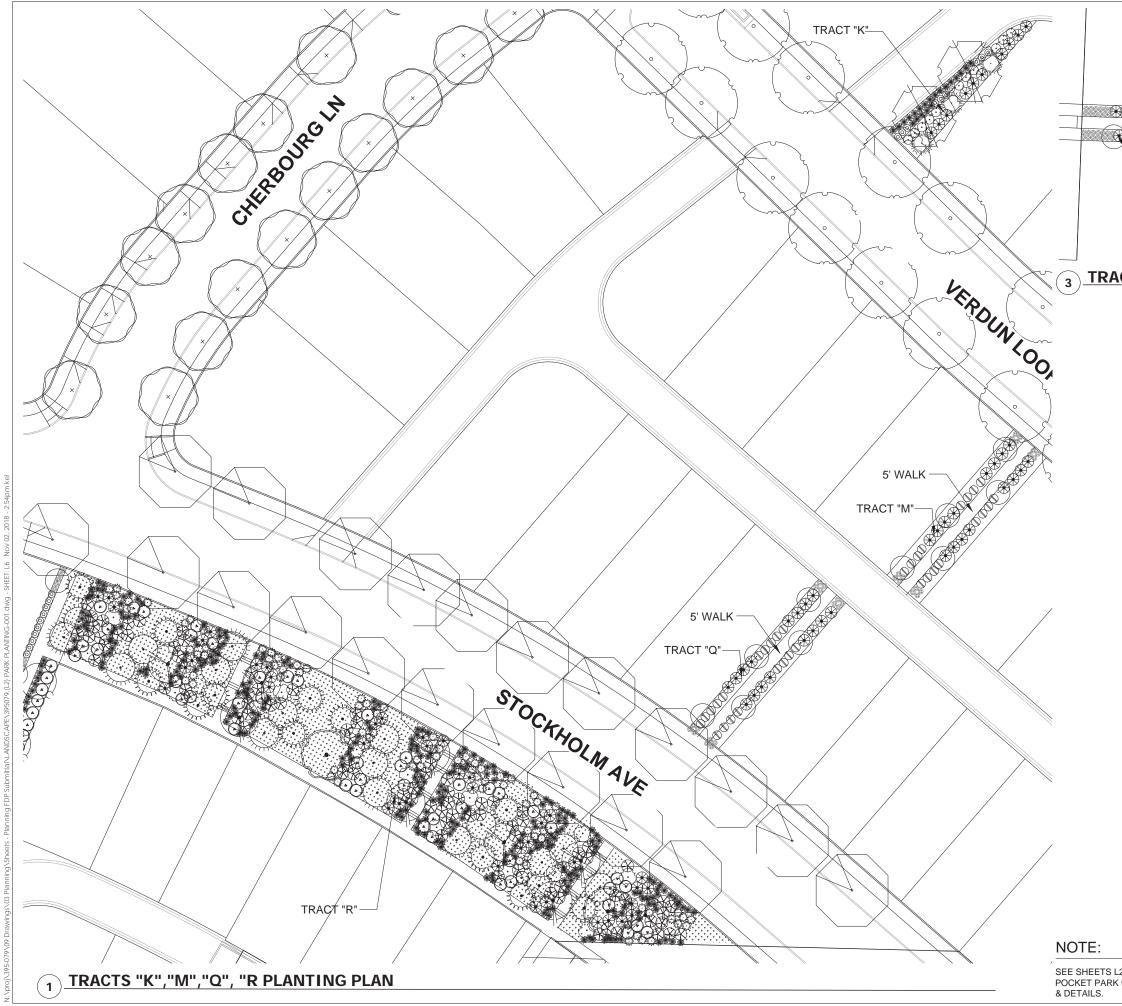
Pacific Community Design		
12564 SW Main Street Tigard, OR 97223 [T] 503-941-9484		
DATE: 09/28/2018		
REVISIONS		
NO. DATE DESCRIPTION		
PDP 5N		
CLERMONT		
AT VILLEBOIS		
Final Development Plan CAVALLO PARK PLANTING PLAN		

PROJECT NO.: TYPE: REVIEWED BY:

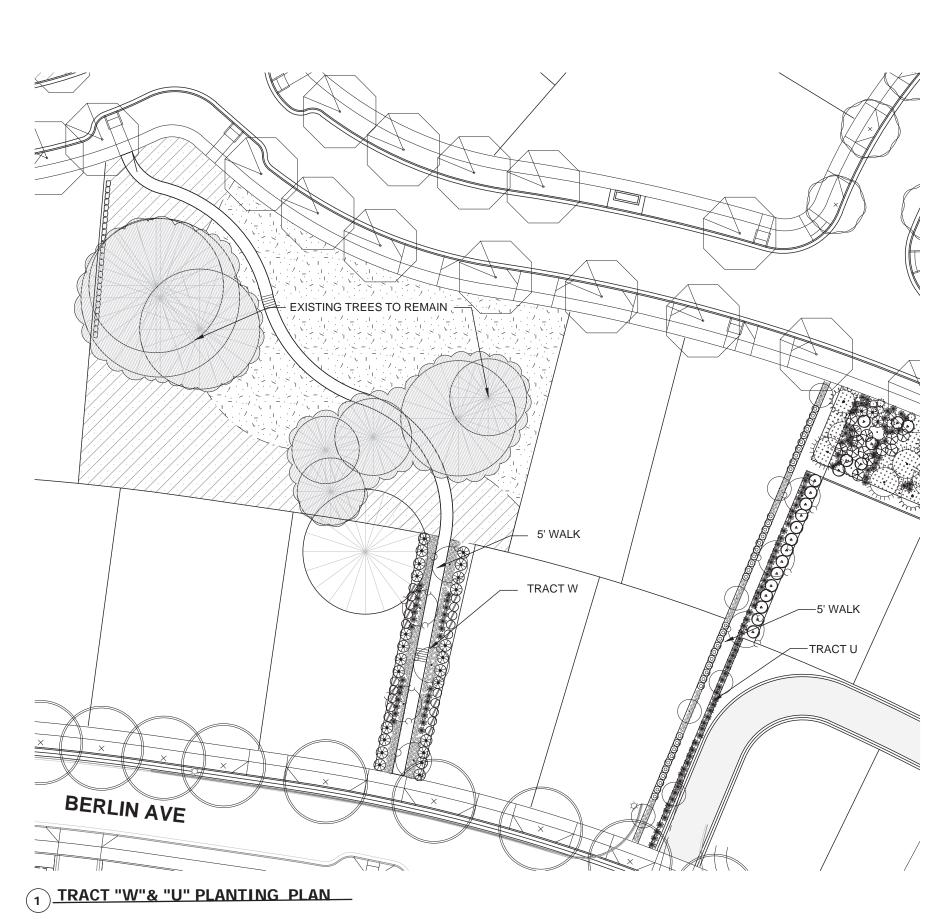
395-079 PLANNING JJK







5' WALK TRACT "C"	Pacific Community Design 12564 SW Main Street Tigard, OR 97223 [T] 503-941-9484 DATE 09/28/2018 NO. DATE DESCRIPTION
ACT "C" PLANTING PLAN	-
	PDP 5N CLERMONT
	AT VILLEBOIS
	Final Development
	Plan OPEN SPACE
	PLANTING PLAN
	PROJECT NO.: 395-079 TYPE: PLANNING REVIEWED BY: JJK
SL2 FOR TRACT AND 20 SCALE 0 10 20	
L2 FOR TRACT AND 20 0 10 20 RK 9 LEGENDS, NOTES 1 INCH = 20 FEET	



NOTE:

Pacific Community Design	
12564 SW Main Street Tigard, OR 97223	

	[T] 503-	941-9484
DATE	:	09/28/2018
REVISIONS		
NO.	DATE	DESCRIPTION


PDP 5N CLERMONT AT VILLEBOIS

Final Development Plan OPEN SPACE

PLANTING PLAN

PROJECT NO .: TYPE: REVIEWED BY:

395-079 PLANNING JJK



SEE SHEETS L2 FOR TRACT AND POCKET PARK 9 LEGENDS, NOTES & DETAILS.

