# DEVELOPMENT REVIEW BOARD MEETING APRIL 11, 2022 6:30 PM

# Public Hearing:

2. Resolution No. 402 Frog Pond Oaks Subdivision: OTAK, Inc. – Representative for West Hills Land Development, LLC – Applicant and Sheri Miller and James Mehus – Owners. Annexation and Zone Map Amendment from Rural Residential Farm Forest 5-Acre (RRFF-5) to Residential Neighborhood (RN) of approximately 10.462 acres, and adopting findings and conditions approving a Stage I Preliminary Plan, Stage II Final Plan, Site Design Review of Parks and Open Space, Tentative Subdivision Plat, Type C Tree Plan, Waiver, and Abbreviated SROZ Map Verification for a 41-Lot Residential Subdivision. The subject site is located at 6725 SW Frog Pond Lane on Tax Lots 401 and 402, Section 12D, Township 3 South, Range 1 West, Willamette Meridian, Clackamas County, Oregon. Staff: Cindy Luxhoj, AICP, Associate Planner

#### Case Files: DB21-0072 Annexation Zone Map Amendment DB21-0073 Stage I Preliminary Plan DB21-0074 Stage II Final Plan DB21-0075 Site Design Review of Parks & Open Space DB21-0076 Tentative Subdivision Plat DB21-0077 DB21-0078 Type C Tree Plan Waiver DB21-0079 Abbreviated SROZ Map Verification SI21-0005

The DRB action on the Annexation and Zone Map Amendment is a recommendation to the City Council.

# DEVELOPMENT REVIEW BOARD RESOLUTION NO. 402

A RESOLUTION ADOPTING FINDINGS RECOMMENDING APPROVAL TO CITY COUNCIL OF AN ANNEXATION AND ZONE MAP AMENDMENT FROM RURAL RESIDENTIAL FARM FOREST 5-ACRE (RRFF-5) TO RESIDENTIAL NEIGHBORHOOD (RN) OF APPROXIMATELY 10.46 ACRES, AND ADOPTING FINDINGS AND CONDITIONS APPROVING A STAGE I PRELIMINARY PLAN, STAGE II FINAL PLAN, SITE DESIGN REVIEW OF PARKS AND OPEN SPACE, TENTATIVE SUBDIVISION PLAT, TYPE C TREE PLAN, WAIVER AND ABBREVIATED SROZ MAP VERIFICATION FOR A 41-LOT RESIDENTIAL SUBDIVISION. THE SUBJECT SITE IS LOCATED AT 6725 SW FROG POND LANE ON TAX LOTS 401 AND 402, SECTION 12D, TOWNSHIP 3 SOUTH, RANGE 1 WEST, WILLAMETTE MERIDIAN, CLACKAMAS COUNTY, OREGON. OTAK, INC. – REPRESENTATIVE FOR WEST HILLS LAND DEVELOPMENT, LLC – APPLICANT AND SHERI MILLER AND JAMES MEHUS – OWNERS.

WHEREAS, an application, together with planning exhibits for the above-captioned development, has been submitted in accordance with the procedures set forth in Section 4.008 of the Wilsonville Code, and

WHEREAS, the Planning Staff has prepared the staff report on the above-captioned subject dated April 4, 2022, and

WHEREAS, said planning exhibits and staff report were duly considered by the Development Review Board Panel A at a scheduled meeting conducted on April 11, 2022, at which time exhibits, together with findings and public testimony were entered into the public record, and

WHEREAS, the Development Review Board considered the subject and the recommendations contained in the staff report, and

WHEREAS, interested parties, if any, have had an opportunity to be heard on the subject.

NOW, THEREFORE, BE IT RESOLVED that the Development Review Board of the City of Wilsonville does hereby adopt the staff report dated April 4, 2022, attached hereto as Exhibit A1, with findings and recommendations contained therein, and authorizes the Planning Director to issue permits consistent with said recommendations for:

DB21-0072 through DB21-0079, and SI21-0005; Annexation, Zone Map Amendment, Stage I Preliminary Plan, Stage II Final Plan, Site Design Review of Parks and Open Space, Tentative Subdivision Plat, Class C Tree Plan, Waiver, and Abbreviated SROZ Map Verification.

ADOPTED by the Development Review Board of the City of Wilsonville at a regular meeting thereof this 11<sup>th</sup> day of April, 2022 and filed with the Planning Administrative Assistant on \_\_\_\_\_\_. This resolution is final on the l5<sup>th</sup> calendar day after the postmarked date of the written notice of decision per *WC Sec 4.022(.09)* unless appealed per *WC Sec 4.022(.02)* or called up for review by the Council in accordance with *WC Sec 4.022(.03)*.

Resolution No. 402 Page 1 of 2

	Jean Svadlenka, Chair – Panel A Wilsonville Development Review Board
Attest:	
Shelley White, Planning	Administrative Assistant

Resolution No. 402 Page 2 of 2



# Exhibit A1 Staff Report Frog Pond Oaks 41-Lot Subdivision

Development Review Board Panel 'A'
Quasi-Judicial Public Hearing

Hearing Date: April 11, 2022

Date of Report: April 4, 2022

**Application Nos.:** DB21-0072 Annexation

DB21-0073 Zone Map Amendment DB21-0074 Stage I Preliminary Plan DB21-0075 Stage II Final Plan

DB21-0076 Site Design Review of Parks and Open Space

DB21-0077 Tentative Subdivision Plat DB21-0078 Type C Tree Removal Plan

DB21-0079 Waiver

SI21-0005 Abbreviated SROZ Map Verification

Request/Summary: The requests before the Development Review Board include Annexation,

Zone Map Amendment, Stage I Preliminary Plan, Stage II Final Plan, Site Design Review of Parks and Open Space, Tentative Subdivision Plat, Type C Tree Removal Plan, Waiver, and Abbreviated SROZ Map Verification

**Location:** 6725 SW Frog Pond Lane. The property is specifically known as TLID 401

and 402, Section 12D, Township 3 South, Range 1 West, Willamette

Meridian, Clackamas County, Oregon.

Owners: Sheri Miller and James Mehus

**Applicant:** West Hills Land Development LLC (Contact: Dan Grimberg)

**Applicant's Rep.:** OTAK, Inc. (Contact: Li Alligood AICP)

Comprehensive Plan Designations: Residential Neighborhood

**Zone Map Classification (Current):** Rural Residential Farm Forest 5-Acre (RRFF-5)

**Zone Map Classification (Proposed):** Residential Neighborhood (RN)

**Staff Reviewers:** Cindy Luxhoj AICP, Associate Planner

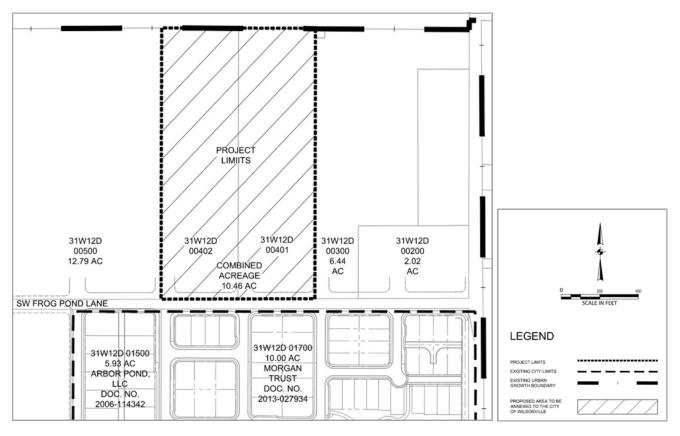
Amy Pepper, PE, Development Engineering Manager Kerry Rappold, Natural Resources Program Manager **Staff Recommendation:** Recommend approval to the City Council of the Annexation and Zone Map Amendment, approve with conditions the Stage I Preliminary Plan, Stage II Final Plan, Site Design Review of Parks and Open Space, Tentative Subdivision Plat, Type C Tree Plan, Waiver and SI21-0005 Abbreviated SROZ Map Verification contingent on City Council approval of the Annexation and Zone Map Amendment.

# **Applicable Review Criteria:**

Development Code:	
Section 4.008	Application Procedures-In General
Section 4.009	Who May Initiate Application
Section 4.010	How to Apply
Section 4.011	How Applications are Processed
Section 4.014	Burden of Proof
Section 4.031	Authority of the Development Review Board
Section 4.033	Authority of City Council
Subsection 4.035 (.04)	Site Development Permit Application
Subsection 4.035 (.05)	Complete Submittal Requirement
Section 4.110	Zones
Section 4.113	Standards Applying to Residential Development in
	All Zones
Section 4.118	Standards Applying to Planned Development Zones
Section 4.127	Residential Neighborhood (RN) Zone
Section 4.139 through 4.139.11	Significant Resource Overlay Zone (SROZ)
Section 4.140	Planned Development Regulations
Section 4.154	On-site Pedestrian Access and Circulation
Section 4.155	Parking, Loading, and Bicycle Parking
Sections 4.156.01 through 4.156.11	Signs
Section 4.167	Access, Ingress, and Egress
Section 4.171	Protection of Natural Features and Other Resources
Section 4.175	Public Safety and Crime Prevention
Section 4.176	Landscaping, Screening, and Buffering
Section 4.177	Street Improvement Standards
Section 4.197	Zone Changes
Sections 4.200 through 4.290	Land Divisions
Sections 4.300 through 4.320	Underground Utilities
Sections 4.400 through 4.440 as	Site Design Review
applicable	
Sections 4.600-4.640.20	Tree Preservation and Protection
Section 4.700	Annexation

Comprehensive Plan and Sub-	
elements:	
Citizen Involvement	
Urban Growth Management	
Public Facilities and Services	
Land Use and Development	
Plan Map	
Area of Special Concern L	
Transportation Systems Plan	
Frog Pond West Master Plan	
Regional and State Law and	
Planning Documents	
Metro Code Chapter 3.09	Local Government Boundary Changes
ORS 222.111	Authority and Procedures for Annexation
ORS 222.125	Annexation by Consent of All Land Owners and
	Majority of Electors
ORS 222.170	Annexation by Consent Before Public Hearing or
	Order for Election
Statewide Planning Goals	

# **Vicinity Map**



# Background:

The subject property has long been rural/semi-rural, adjacent to the growing City of Wilsonville. Metro added the 181-acre area now known as Frog Pond West to the Urban Growth Boundary in 2002 to accommodate future residential growth. To guide development of the area and the urban reserve areas to the east and southeast, the City of Wilsonville adopted the Frog Pond Area Plan in November 2015. The Frog Pond Area Plan envisions that: "The Frog Pond Area in 2035 is an integral part of the Wilsonville community, with attractive and connected neighborhoods. The community's hallmarks are the variety of quality homes; open spaces for gathering; nearby services, shops and restaurants; excellent schools; and vibrant parks and trails. The Frog Pond Area is a convenient bike, walk, drive, or bus trip to all parts of Wilsonville."

As a follow up to the Area Plan and in anticipation of forthcoming development, in July 2017 the City of Wilsonville adopted the Frog Pond West Master Plan for the area within the UGB. To guide development and implement the vision of the Area Plan, the Master Plan includes details on land use (including residential types and unit count ranges), residential and community design, transportation, parks and open space, and community elements such as lighting, street trees, gateways, and signs. The Master Plan also lays out the infrastructure financing plan.

The proposed 41-lot subdivision is the eighth development proposal in Frog Pond West. The subdivision will connect to the previously approved Frog Pond Vista and Frog Pond Crossing subdivisions, blending together as one cohesive neighborhood consistent with the Frog Pond West Master Plan.

The City recently adopted local development regulations related to the allowance of middle housing types in response to state law and local equitable housing policies. As part of this work, changes were adopted to the Comprehensive Plan, Zone Map, Development Code, Villebois Village and Frog Pond West Master Plans, and Old Town Neighborhood Plan. The plan and associated Zone Map and Development Code amendments went into effect on November 18, 2021. As the subject applications were submitted to the City on November 4, 2021, the standards applicable at the time the City received the application (Section 4.127, Residential Neighborhood, see Exhibit A2) are used in determining compliance of the proposed subdivision with City standards. Construction of homes on the proposed lots will be subject to the revised Development Code standards for permitted uses and lot development standards.

Several land use applications have been submitted for sites near the subject property. Frog Pond Vista (DB21-0057-0063) is located west of the Frog Pond Oaks subdivision, Frog Pond Crossing (DB21-36-0044) is located to the east, and Frog Pond Ridge (DB20-0007-0014) is to the south. All contain features such as street extensions, pedestrian connections, and street trees that will interface with this application. Staff has reviewed this application in the context of the properties to the west, east, and south to ensure all shared components are consistently applied across each subdivision.

# **Application Summary:**

Annexation (DB21-0072)

The area proposed for annexation is contiguous to land currently in the City, within the UGB, and master planned for residential development. All property owners and a majority of registered voters in the annexation area have consented in writing to the annexation.

Zone Map Amendment (DB21-0073)

Concurrent with adoption of the Frog Pond West Master Plan, the City added a new zoning district, Residential Neighborhood (RN), intended for application to the Master Plan area. The applicant proposes applying the RN Zone to annexed area consistent with this intention.

Stage I Preliminary Plan (DB21-0074)

The proposed residential use, number of lots, preservation of open space, and general block and street layout are consistent with the Frog Pond West Master Plan. Specifically in regards to residential land use unit count, the proposed Stage I Preliminary Plan area includes portions of small lot Sub-district 10, and medium lot Sub-district 11. See Finding C17 for a more detailed

discussion on how the proposal meets the required density in each sub-district consistent with the Master Plan recommendations.

The Frog Pond West Master Plan established range for Sub-district 10 is 30-38 lots. Approximately 50.2% of Sub-district 10 is within the project area and the applicant proposes 12 lots, which is three (3) lots fewer than the minimum of 15 for this portion of the sub-district. This is an allowed reduction based on stormwater management needs unique to the site. The established range for Sub-district 11 is 46-58 lots. Approximately 60.3% of Sub-district 11 is within the project area and the applicant proposes 29 lots, which is one (1) lot greater than the minimum of 28 for this part of the sub-district, meeting the proportional density requirement for the site.

Development within small lot sub-districts greater than 10 acres must provide a minimum of 10% of the net developable area as open space. The open space must include at least 50% usable open space as defined by the Code. A request to waive open space location requirements is included (see DB21-0079) under Request H.

Stage II Final Plan (DB21-0075)

The applicant proposes installing necessary facilities and services concurrent with development of the proposed subdivision.

Proposed lot layout and size, as well as block size and access, generally demonstrate consistency with development standards established for the Residential Neighborhood (RN) zone and in the Frog Pond West Master Plan.

Regarding the protection of natural features and other resources, the project design avoids disturbance of these features and resources. The site is generally flat, varying by approximately 17 feet from northeast (253 ft. elevation) to southwest (236 ft. elevation).

Site Design Review (DB21-0076)

The scope of the Site Design Review request includes design of common tracts and the streetscape. Overall, the design of these spaces is consistent with the Site Design Review standards and the Frog Pond West Master Plan. In particular, the proposed streetscape design conforms or will with Conditions of Approval to the street tree and street lighting elements of the Frog Pond West Master Plan. The design also includes open space tracts consistent with the Master Plan. Among the additional specific elements reviewed are the landscaping and site furnishings in open space tracts.

Tentative Subdivision Plat (DB21-0077)

The proposed tentative plat meets technical platting requirements, demonstrates consistency with the Stage II Final Plan, and thus the Frog Pond West Master Plan, and does not create barriers to future development of adjacent neighborhoods and sites.

# Type C Tree Removal Plan (DB21-0078)

There are 104 trees inventoried on-site as part of the proposed development. The majority of the tree removal is proposed in the southeastern part of the site near to the existing house and accessory buildings where trees will be removed due to construction of proposed public streets and residential lots.

Of the 104 trees on the subject property, 76 trees are proposed to remain including 15 in Tract D (open space) and 61 in Tract E (open space). Twenty-eight (28) trees are proposed for removal, which is necessary due to construction. The applicant proposes planting 109 new trees in the form of 87 street trees, 15 trees within the open space (Tracts D and E), and 7 trees within the pedestrian connection (Tract C). In addition, 13 trees are proposed to be planted adjacent to the stormwater facility in Tract B, for a total of 122 trees. The proposed mitigation (Sheets L2.00-L2.40) is in excess of the 1:1 mitigation requirement for tree removal.

Waiver - Open Space Location (DB21-0079)

Properties within the R-5 Small Lot Sub-districts must provide 10% of the net developable area in open space. At least 50% of the total open space area must be usable open space as defined by the Code. Because the topography and drainage pattern of the site slopes from northeast to southwest across the site, the applicant proposes to locate the majority of stormwater facilities in two tracts within the R-5 Small Lot Sub-district 10. Therefore, the entirety of R-5 land on the subject property is proposed to be utilized for residential units and stormwater facilities. The required open space will be provided a short distance away in Tracts C (pedestrian connection), D (open space) and E (open space) in the R-7 Sub-district to the north. The usable open space will be provided in the Tract E open space area. The applicant requests a waiver to provide the required usable open space area outside of the R-5 Small Lot Sub-district.

Abbreviated SROZ Map Verification (SI21-0005)

Consistent with the Development Code requirements, a verification of the SROZ boundary is required at the time an applicant requests a land use decision. Because a wetland area was identified in the central part of the site, the applicant conducted a detailed site analysis consistent with Development Code requirements, which the City's Natural Resources Manager reviewed, to confirm that the wetland is not deemed locally significant and that there are no portions of the site that should be within the SROZ boundary.

# **Discussion Points – Verifying Compliance with Standards:**

This section provides a discussion of key clear and objective development standards that apply to the proposed applications. The Development Review Board will verify compliance of the proposed applications with these standards. The ability of the proposed applications to meet these standards may be impacted by the Development Review Board's consideration of discretionary review items as noted in the next section of this report.

# Consistency with Statewide Planning Goals

The Statewide Planning Goals provide direction to local jurisdictions regarding the State's policies on land use. It is assumed the City's adopted Comprehensive Plan, which includes the adopted Frog Pond Area Plan and Frog Pond West Master Plan, is in compliance with the Statewide Planning Goals (specifically Goal 2, Land Use Planning), and that compliance with the Comprehensive Plan also demonstrates compliance with the Statewide Planning Goals. At the time of its adoption, the Frog Pond West Master Plan was found to be in compliance with all applicable Statewide Planning Goals, including Goals 1, 2, 5, 6, 7, 8, 9, 10, 11, 12, 13, and 14. Statewide Planning Goals particularly relevant to the Frog Pond Crossing application include Goals 10, 12, and 14.

Goal 10, Housing, identifies a need for "needed housing", which is defined for cities having populations larger than 2,500, as attached and detached single-family housing, multiple-family housing, and manufactured homes. Annexation of the subject site into the Wilsonville City limits will provide lots that can be developed with attached and detached single-family housing, which is defined as "needed housing" in the City's 2014 Residential Land Study.

Goal 12, Transportation, identifies the importance of a safe, convenient, and economic transportation system, and requires local jurisdictions to adopt a TSP. The proposed annexation area will comply with Wilsonville's TSP, which has been updated to include the Frog Pond West area. Annexation of the subject site will allow for its development, including new street connections included in the TSP.

Goal 14, Urbanization, identifies the need for orderly and efficient growth, the need to accommodate housing and employment within the UGB, and the importance of livable communities. The Frog Pond West Master Plan area was added to the UGB to accommodate residential growth. The Master Plan complied with Goal 14 and Metro Title 11, Planning for New Urban Areas, and guides the orderly annexation of the subject site, which is located in the Frog Pond West Master Plan area, development of a livable community, and provision of additional housing within the UGB.

As demonstrated above, the proposed projects are consistent with the Comprehensive Plan and Frog Pond West Master Plan, which have been found to be consistent with Statewide Planning Goals.

#### Traffic Impacts

The Traffic Impact Analysis (see Exhibit B1) performed by the City's consultant, DKS Associates, identifies the most probable used intersections for evaluation as:

- SW Stafford Road/SW Frog Pond Lane
- SW Stafford Road/SW Brisband Street
- SW Boeckman Road/SW Advance Road/SW Stafford Road/SW Wilsonville Road

- SW Boeckman Road/SW Willow Creek Drive
- SW Boeckman Road/SW Canyon Creek Road
- SW Boeckman Road/SW Parkway Avenue

The study intersections meet the City of Wilsonville's operating standard for the existing conditions. The intersections will continue to perform at Level of Service D or better with the proposed project and thus meet City standards.

The Traffic Impact Analysis for the project (DKS, November 2021) did not include analysis of the SW Stafford Road/SW 65th Avenue intersection, as it was found to already fail to meet Clackamas County standards under existing 2021 conditions. The Clackamas County 20-year Capital Project List includes a proposed future roundabout at the SW Stafford Road/SW 65th Avenue/SW Elligsen Road intersection (Project ID 1079) as the recommended improvement. The City's Transportation System Plan identifies this as a high priority project (Project SI-03) under the jurisdiction of Clackamas County. The City's cost share of the project is 25% of the total project cost with the County funding the remaining portion. The transportation SDC's collected as part of this development will contribute toward the City's share of the proposed intersection improvement costs. As the SW Stafford Road/SW 65th Avenue intersection is outside the City's jurisdiction, it is not possible to require the completion of these improvements within the specified timeframe. The improvements will be constructed on the timeline set forth by the County's 20-Year Capital Project List. In the meantime, the City's Boeckman Creek Corridor Project, which includes improving the intersection of SW Canyon Creek Road and SW Boeckman Road, will also include temporary signalization at the SW Stafford Road/SW 65th Avenue intersection, which will improve the flow of traffic at this intersection

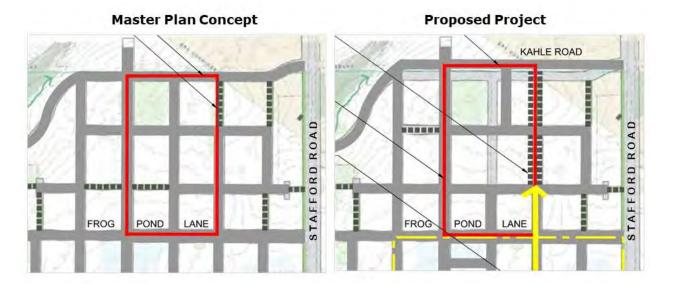
## Street Demonstration Plan Compliance

The Street Demonstration Plan (Figure 18 of the Frog Pond West Master Plan), is an illustrative layout of the desired level of connectivity in the Frog Pond West neighborhood. The Street Demonstration Plan is intended to be guiding, not binding, allowing for flexibility provided overall connectivity goals are met.

In order to preserve mature trees on the subject site while providing access throughout the subdivision, the applicant proposes some limited variations from the Street Demonstration Plan that results in a modified grid configuration of streets.

As shown in the illustration below, applicant proposes to eliminate a north-south street and provide the completion of a north-south pedestrian connection to the east. The east-west streets shown in the Street Demonstration Plan are left unchanged and are shown as SW Windflower and SW Trillium Streets (Public Streets C and D). The Street Demonstration Plan includes a north-south pedestrian connection to SW Kahle Road at the northeast corner of the property. The applicant proposes to include a portion of this pedestrian connection within Trac C, to complete the portion included in the Frog Pond Crossing subdivision to the east, to offer a comparable level of connectivity as proposed in the Master Plan.

The planned right-of-way for SW Kahle Road will be shifted north due to several natural resources along the northern edge of Frog Pond West. As a result, the pedestrian, bike, and trail connectivity must occur within the subdivisions rather than within the right-of-way as planned. A condition of approval requires the provision of a pedestrian connection to Tax Lots 500 to the west (in Frog Pond Vista) and 300 to the east (in Frog Pond Crossing) and to the north via the pathway in Tracts D and E to the future SW Kahle Road right-of-way to ensure a continuous pathway system to adjacent properties and facilitate pedestrian connectivity to open spaces and the Boeckman Creek Trail consistent with the Frog Pond West Master Plan.



# Street Length and Connectivity

The proposed modified grid pattern provides an efficient street connection to SW Frog Pond Lane and SW Stafford Road with interior streets providing efficient pedestrian connections through the attached sidewalks and Pedestrian Connections. The modified grid pattern with attached sidewalks provides for a substantially equivalent level of pedestrian connectivity, with the exception of eliminating the extension of SW Larkspur Terrace between SW Windflower and Trillium Streets (Public Streets C and D) shown in the Street Demonstration Plan. However, extending SW Larkspur Terrace, or creating a separate, mid-block pedestrian connection between these streets would result in a reduction in the number of lots by two (2), which would bring the portion of the site in Sub-district 11/R-7 out of compliance with Frog Pond West Master Plan density standards. The Pedestrian Connection adjacent to Tract C at the eastern boundary of the property provides an alternative connection. The proposed modifications do not require out-of-direction pedestrian travel nor do they result in greater distances for pedestrian access to the proposed subdivision from the above streets than would otherwise be the case if the Street Demonstration Plan were adhered to.

#### Boeckman Creek Trail and Connections

As noted in the Frog Pond West Master Plan, this trail will run along the western edge of the Frog Pond neighborhood, with access provided via trailheads at the termination of east-west streets in Frog Pond. A local trail along the northern edge of Frog Pond West is shown in the Master Plan to connect the Boeckman Creek Trail to other future trails in Frog Pond East and South. The applicant proposes to construct a portion of this local trail through the northern part of the Frog Pond Oaks subdivision. From two trail connections east of SW Willow Creek Drive on the western property boundary that intersect in the middle of the Tract E open space, the trail traverses Tract E to Public Street E near the future SW Kahle Road right-of-way. A condition of approval requires the trail to extend from Street E east across Tract D to connect with the trail in the Frog Pond Crossing subdivision to the east.

Due to the presence of a wetland and high-value trees, the City shifted the planned location of SW Kahle Road to the north during the review of the previously approved Frog Pond Crossing subdivision. This change moves the majority of the right-of-way for future SW Kahle Road off the subject property except a small 10-foot dedication to the north of Tracts D and E. SW Kahle Road would have included a trail connection to future development in Frog Pond East as envisioned by the Frog Pond West Master Plan. The applicant coordinated with the developer of the proposed Frog Pond Vista and Frog Pond Crossing subdivisions to the west and east, respectively, to create a trail alignment through planned open space tracts that meets the overall intent of the Master Plan. A condition of approval will ensure that the final alignments of these connections are coordinated at the time of construction permitting. While the Boeckman Creek Regional Trail will ultimately continue north, the proposed site layout allows for an interim trail connection to the east that will lead to similar paths off-site.

#### Residential Density Targets

Within the Residential Neighborhood zone, the City may allow a reduction in the minimum density for a sub-district when it is demonstrated that the reduction is necessary due to topography, protection of trees, wetlands and other natural resources, constraints posed by existing development, infrastructure needs, provision of non-residential uses and similar physical conditions.

The applicant proposes three (3) fewer lots than the minimum density in the Sub-district 10/R-5 portion of the subject site due to a combination of factors related to topography, infrastructure needs, and provision of non-residential uses. As described by the applicant, due to the overall site's topography and drainage pattern, two large stormwater tracts are proposed within Sub-district 10 to manage stormwater from both Sub-districts 11 and 10. Although low impact development approach (LIDA) facilities are proposed on the extension of SW Windflower Street (Public Street C), SW Trillium Street (Public Street D), SW Frog Pond Lane, and SW Willow Creek Drive, adding additional LIDA facilities to the site will not mitigate the need for, or reduce the

size of the two stormwater facilities proposed in Tracts A and B (see Appendix B for stormwater calculations).

As further described by the applicant, due to the street alignments and extensions required by the Frog Pond West Master Plan, the proposed lots in Sub-district 10 are limited in configuration and location. Proposed Lots 1-6, bounded by SW Windflower Street (Public Street C), SW Frog Pond Lane, SW Willow Creek Drive, and SW Larkspur Terrace in the SW corner of the sub-district, are all larger than minimum lot size requirements. An additional lot abutting SW Windflower Street (Public Street C) could meet the minimum 35-ft. width and 60-ft. depth requirement, but could not meet the minimum 4,000 sq. ft. lot area standard. The total area of this block, minus Tract A, is approximately 28,000 sq. ft. Assessing area alone, there is space to create one (1) additional lot, which would be seven (7) lots. However, given the constraints of the required street system, and placement of a stormwater management facility, only six (6) lots can practically fit, while meeting minimum lot standards. As a result, the lots, as proposed, are larger than the minimum standard of Sub-district 10, but still smaller than those proposed in the medium lot Sub-district 11/R-7 portion of the site.

The proposed development of 12 lots, rather than the minimum of 15 lots, in this portion of Sub-district 10 exceeds the minimum lot development standards while preserving significant trees, providing adequate stormwater management infrastructure, and allowing for compliant future development within the Master Plan area. The configuration of lots proposed will allow for buildout of these sub-districts consistent with the Master Plan recommendations. Therefore, a waiver is not required to allow the proposed reduction, and this request is being reviewed for compliance with the clear and objective standards rather than through a discretionary waiver process.

# Balancing Uses in Planter Strips

Many design elements compete for space within the planter strips between sidewalks and streets. These elements include street trees, stormwater facilities, and streetlights while accommodating appropriate spacing from underground utilities and cross access by pedestrians. To balance these uses, the City recommends that the applicant's plans prioritize street tree and street lighting placement with appropriate spacing from utility laterals and water meters, then place stormwater facilities where space remains available and placement is desirable.

The Frog Pond West Master Plan requires street trees to be spaced consistently along both sides of a street. However, due to the placement and spacing requirements for driveways, utilities, and other infrastructure, as discussed above, fewer and more widely or closely spaced street trees are proposed on SW Larkspur Terrace and SW Windflower Street (Public Street C). However, as shown on the applicant's Sheet L2.00, which highlights spacing requirements, the maximum possible number of street trees are proposed given the constraints of balancing the many design elements competing for space in the planter strips along these streets.

#### Tree Removal and Preservation

There are 104 trees inventoried on the site of the proposed development. Of the 104 on-site trees, 76 trees, including a mature grove of Oregon white oak, Scots pine, Ponderosa pine, hawthorn, Douglas fir, and other trees, are proposed for preservation and 28 for removal. Several mature Oregon white oaks are located within the grove and much of the site layout is based on preserving these trees as well as others along the northeastern and eastern boundaries of the property. The applicant proposes to plant 122 trees, exceeding the 1:1 mitigation ratio.

# **Discussion Points - Discretionary Review:**

This section provides a discussion of discretionary review requests that are included as part of the proposed applications. The Development Review Board may approve or deny items in this section based upon a review of evidence submitted by the applicant.

#### Waiver - Open Space Location

The proposed development includes properties within the R-7 medium lot sub-district, which is exempt from open space requirements, and 2.76 ac in the R-5 small lot sub-district. Due to the proposed location of stormwater facilities, which serve both Sub-districts 10 and 11 within the site, as well as street alignments and extensions required by the Frog Pond West Master Plan, adequate space is not available to meet the minimum open space standards of the R-5 Sub-district 10, while maximizing available housing density for the sub-district. The applicant proposes 80,230 sq. ft. of open space, 68,470 sq. ft. of which is usable open space, which substantially exceeds the requirement of 12,025 sq. ft. of open space and 6,013 sq. ft. of usable open space. The open space (Tracts D and E) is located outside the R-5 sub-district in Tracts D and E in the R-7 medium lot Sub-district 11, and the applicant has requested a waiver to locate the open space outside of the R-5 sub-district boundaries. The open space is located approximately 365 feet north of the 12 lots located in the R-5 small lot sub-district. Active open space also is available in the Frog Pond Ridge subdivision to the south, within approximately 400 feet of the lots in the sub-district.

# **Public Comments and Responses:**

No public comments on the proposal were received during the comment period.

# **Conclusion and Conditions of Approval:**

Staff has reviewed the applicant's analysis of compliance with the applicable criteria. The Staff Report adopts the applicant's responses as Findings of Fact except as noted in the Findings. Based on the Findings of Fact and information included in this Staff Report, and information received from a duly advertised public hearing, staff recommends that the Development Review Board recommend approval to City Council or approve, as relevant, the proposed applications (DB21-0072 through DB21-0079 and SI21-0005) with the following conditions:

# **Planning Division Conditions:**

#### Request A: DB21-0072 Annexation

This action recommends to the City Council approval of Annexation for the subject properties. The Zone Map Amendment (DB21-0073) and all approvals contingent on it are contingent on annexation.

PDA 1. Prior to issuance of any Public Works permits by the City within the annexation area: The developer shall be subject to a Development and Annexation Agreement with the City of Wilsonville as required by the Frog Pond West Master Plan. The developer shall enter into the Development and Annexation Agreement prior to issuance of any public works permits by the City within the annexation area.

#### Request B: DB21-0073 Zone Map Amendment

This action recommends to the City Council adoption of the Zone Map Amendment for the subject properties. This action is contingent upon annexation of the subject properties to the City of Wilsonville (DB21-0072). Case files DB21-0074, DB21-0075, DB21-0076, DB21-0077, DB21-0078, DB21-0079, and SI21-0005 are contingent on City Council action on the Zone Map Amendment request.

No conditions for this request.

#### Request C: DB21-0074 Stage I Preliminary Plan

Approval of DB21-0074 (Stage I Preliminary Plan) is contingent on City Council approval of the Zone Map Amendment request (DB21-0073).

No conditions for this request

#### Request D: DB21-0075 Stage II Final Plan

Approval of DB21-0075 (Stage II Final Plan) is contingent on City Council approval of the Zone Map Amendment request (DB21-0073).

PDD 1. General: The approved Stage II Final Plan (Final Plan) shall control the issuance of all building permits and shall restrict the nature, location and design of all uses. The Planning Director through the Class I Administrative Review Process may approve minor changes to the Final Plan if such changes are consistent with the purposes and general character of the Final Plan. All other modifications shall be processed in the same manner as the original application and shall be subject to the same procedural requirements. See Finding D4.

- **PDD 2.** Prior to issuance of Public Works Permit: The final design and layout of Tract C shall be confirmed to ensure consistency of the Pedestrian Connection in the Frog Pond Crossing subdivision to the east with respect to tree location and distance of trees from the pathway. See Finding D11.
- **PDD 3.** Prior to Final Plat Approval: On the Final Subdivision Plat, public pedestrian and bicycle access easements, including egress and ingress, shall be established across the entirety of all pathways located in private tracts. See Finding D13.
- PDD 4. Prior to Issuance of the Public Works Permit: Provide a pedestrian connection to Tax Lot 500, the property to the west of this site, and Tax Lot 300, the property to the east of this site, to ensure a continuous pathway system to adjacent properties. Coordinate with the design engineer for the adjacent projects to identify the best connection points. See Finding D13.
- **PDD 5.** General: All crosswalks shall be clearly marked with contrasting paint or paving materials (e.g., pavers, light-colored concrete inlay between asphalt, or similar contrast). See Finding D16.
- **PDD 6.** General: Any area, whether in a garage or in a driveway, counted as a required parking space shall have the minimum dimensions of 9 feet by 18 feet. See Finding D19.
- **PDD 7.** Prior to Final Plat Approval: A tree protection easement shall be provided on Lots 28-31, 33, and 40 to protect Trees #59245, #59282 through #59287, #59288, #59289, #59294, and #59376. Such easements shall be shown on the final plat and include the following provisions:
  - City and HOA access to inspect health of the portion of the tree root system
    and tree structure on the properties to ensure activity or conditions in the
    easement area do not impact the overall health of the trees and to perform any
    necessary activity to preserve tree health and maintain appropriate
    landscaping within the easement area.
  - Establish HOA responsibility for landscaping and tree maintenance within the easement area.
  - Limit landscaping within the tree protection easement to native plantings compatible with Oregon white oaks and other preserved species, as appropriate.
  - Require temporary and permanent drainage and irrigation be designed around
    easement areas to optimize the amount of water in the root zone of the trees to
    support their health.

No foundations or hardscape improvements shall be placed within the portion of the root zone, which is delineated by the tree protection fencing shown on Sheet L1.00 within Exhibit B2. Fence posts for tree protection fencing within the root zones of the preserved trees shall be hand dug and supervised by the project arborist. If roots are encountered alternative fence post placement is required as determined by the project arborist. Tree protection fencing shall not be removed without the

- arborist present onsite and prior notice given to the Planning Division. See Finding D22.
- **PDD 8.** Prior to Final Plat Approval: The preserved Trees #59245, #59282 through #59287, #59288, #59289, #59294, and #59376 within tree protection easements shall be pruned for dead branches before lots are developed. See Finding D22.
- PDD 9. Prior to Final Plat Approval: A waiver of remonstrance against formation of a local improvement district (LID) shall be recorded in the County Recorder's Office as well as the City's Lien Docket as part of the recordation of the final plat. In light of the developer's obligation to pay an Infrastructure Supplemental Fee and Boeckman Bridge Fee in accordance with the Development and Annexation Agreement required by PDA 1, the LID Waiver for a specific parcel within the Frog Pond Oaks development shall be released upon official recording of the release of the waiver only after payment of the Infrastructure Supplemental Fee and Boeckman Bridge Fee. Further, the developer shall pay all costs and fees associated with the City's release of the LID Waiver. See Finding D32.
- **PDD 10.** General: All travel lanes shall be constructed to be capable of carrying a twenty-three (23) ton load. See Finding D28.

Request E: DB21-0076 Site Design Review of Parks and Open Space

Approval of DB21-0076 (Site Design Review of Parks and Open Space) is contingent on City Council approval of the Zone Map Amendment request (DB21-0073).

- PDE 1. General: Construction, site development, and landscaping shall be carried out in substantial accord with the Development Review Board approved plans, drawings, sketches, and other documents. Minor revisions may be approved by the Planning Director through administrative review pursuant to Section 4.030. See Finding E3.
- PDE 2. Prior to Final Plat Approval: All landscaping and site furnishings required and approved by the Development Review Board for common tracts shall be installed prior to Final Plat Approval unless security equal to one hundred and ten percent (110%) of the cost of the landscaping as determined by the Planning Director is filed with the City assuring such installation within six (6) months of Final Plat Approval. "Security" is cash, certified check, time certificates of deposit, assignment of a savings account, an irrevocable letter of credit, or such other assurance of completion as shall meet with the approval of the City Attorney. In such cases the developer shall also provide written authorization, to the satisfaction of the City Attorney, for the City or its designees to enter the property and complete the landscaping as approved. If installation of the landscaping is not completed within the six-month period, or within an extension of time authorized by the DRB, the security may be used by the City to complete the installation. Upon completion of the installation, any portion of the remaining security deposited with the City will be returned to the applicant/owner. See Finding E13.
- **PDE 3.** Prior to Final Plat Approval: The applicant shall either (1) enter into a Residential Subdivision Development Compliance Agreement with the City that covers

- installation of street trees and right-of-way landscaping or (2) install all street trees and other right-of-way landscaping. See Finding E13.
- **PDE 4.** Ongoing: The approved landscape plan is binding upon the applicant/owner. Substitution of plant materials, irrigation systems, or other aspects of an approved landscape plan shall not be made without official action of the Planning Director or Development Review Board, pursuant to the applicable sections of Wilsonville's Development Code. See Finding E14.
- **PDE 5.** Ongoing: All landscaping shall be continually maintained, including necessary watering, weeding, pruning, and replacing, in a substantially similar manner as originally approved by the DRB, unless altered as allowed by Wilsonville's Development Code. See Findings E15 and E16.
- **PDE 6.** General: The following requirements for planting of shrubs and ground cover shall be met:
  - Non-horticultural plastic sheeting or other impermeable surface shall not be placed under landscaping mulch.
  - Native topsoil shall be preserved and reused to the extent feasible.
  - Surface mulch or bark dust shall be fully raked into soil of appropriate depth, sufficient to control erosion, and shall be confined to areas around plantings.
  - All shrubs shall be well branched and typical of their type as described in current AAN Standards and shall be equal to or better than 2-gallon containers and 10-inch to 12-inch spread.
  - Shrubs shall reach their designed size for screening within three (3) years of planting.
  - Ground cover shall be equal to or better than the following depending on the type of plant materials used: gallon containers spaced at 4 feet on center minimum, 4-inch pot spaced 2 feet on center minimum, 2-1/4-inch pots spaced at 18-inch on center minimum.
  - No bare root planting shall be permitted.
  - Ground cover shall be sufficient to cover at least 80% of the bare soil in required landscape areas within three (3) years of planting.
  - Appropriate plant materials shall be installed beneath the canopies of trees and large shrubs to avoid the appearance of bare ground in those locations.
  - Compost-amended topsoil shall be integrated in all areas to be landscaped, including lawns. See Finding E20.
- PDE 7. General: All trees shall be balled and burlapped and conform in size and grade to "American Standards for Nursery Stock" current edition. See Finding E20.
- **PDE 8.** Ongoing: Plant materials shall be installed to current industry standards and be properly staked to ensure survival. Plants that die shall be replaced in kind, within one growing season, unless appropriate substitute species are approved by the City. See Finding E21.

- PDE 9. Prior to issuance of any Public Works permits: The applicant/owner shall submit information demonstrating compliance with the Public Works Standards and Frog Pond West Master Plan. The street lighting shall be Westbrook style streetlights. The applicant/owner shall provide a 'stamped' engineering plan and supporting information that shows the proposed street light locations meet the appropriate AASHTO lighting standards for all proposed streets. See Finding E24.
- PTION Prior to issuance of any Public Works permits: Consistent with the Frog Pond West Master Plan, which includes a Public Lighting Plan and recommended lighting plan hierarchy, and recommends that pedestrian connections, trailheads and paths be uniformly illuminated to define a hierarchy of travel routes, and that such illumination follow the Public Works Standards for Shared-Use Path Lighting, the applicant shall, in consultation with the City Engineer, determine if additional pedestrian-scale lighting is warranted along the pathways in Tracts C, D and E and install any warranted lighting in compliance with these standards. See Finding E25.
- **PDE 11.** Prior to Final Plat Approval: All street signs shall be installed and utilize the Cityapproved sign cap on street name signs throughout the entirety of the subdivision, matching the design used in the previously-approved subdivisions in the Frog Pond West Master Plan area. The developers will buy the signs from the City. See Finding E28.

# Request F: DB21-0077 Tentative Subdivision Plat

Approval of DB21-0077 (Tentative Subdivision Plat) is contingent on City Council approval of the Zone Map Amendment request (DB21-0073).

- **PDF 1.** Prior to Final Plat Approval: Any necessary easements or dedications shall be identified on the Final Subdivision Plat.
- **PDF 2.** Prior to Final Plat Approval: The Final Subdivision Plat shall indicate dimensions of all lots, lot area, minimum lot size, easements, proposed lot and block numbers, parks/open space by name and/or type, and any other information that may be required as a result of the hearing process for the Stage II Final Plan or the Tentative Plat.
- **PDF 3.** Prior to Final Plat Approval: Where any street will be extended signs stating "street to be extended in the future" or similar language approved by the City Engineer shall be installed. See Finding D33 and F13.
- **PDF 4.** Prior to Final Plat Approval: The applicant/owner shall submit for review and approval by the City Attorney CC&R's, bylaws, etc. related to the maintenance of the open space tracts. Such documents shall assure the long-term protection and maintenance of the open space tracts.
- PDF 5. Prior to Final Plat Approval: For all public pipeline easements, public access easements, and other easements, as required by the City, shown on the Final Subdivision Plat, the applicant/owner and the City shall enter into easement agreements on templates established by the City specifying details of the rights and responsibilities associated with said easements and such agreements will be

# Request G: DB21-0078 Type C Tree Plan

Approval of DB21-0078 (Type C Tree Plan) is contingent on City Council approval of the Zone Map Amendment request (DB21-0073).

- **PDG 1.** General: This approval for removal applies only to the 28 trees identified in the applicant's submitted Tree Maintenance and Protection Plan, see Exhibit B2. All other trees on the property shall be maintained unless removal is approved through separate application.
- PDG 2. Prior to Grading Permit Issuance: The applicant/owner shall submit an application for a Type 'C' Tree Removal Permit on the Planning Division's Development Permit Application form, together with the applicable fee. In addition to the application form and fee, the applicant/owner shall provide the City's Planning Division an accounting of trees to be removed within the project site, corresponding to the approval of the Development Review Board. The applicant/owner shall not remove any trees from the project site until the tree removal permit, including the final tree removal plan, have been approved by the Planning Division staff. See Finding G19.
- **PDG 3.** Prior to Final Plat Approval: The applicant/owner shall install the required 122 mitigation trees, as shown in the applicant's sheets L2.00 through L2.40 per Section 4.620 WC.
- **PDG 4.** General: The permit grantee or the grantee's successors-in-interest shall cause the replacement trees to be staked, fertilized and mulched, and shall guarantee the trees for two (2) years after the planting date. A "guaranteed" tree that dies or becomes diseased during the two (2) years after planting shall be replaced.
- PDG 5. Prior to Commencing Site Grading: The applicant/owner shall install 6-foot-tall chain-link fencing around the drip line of preserved trees. The fencing shall comply with Wilsonville Public Works Standards Detail Drawing RD-1230. See Finding G25.
- **PDG 6.** Prior to Commencing Site Grading: The project arborist and landscape architect shall determine the location of the trail/pathway in the Tract E open space and subsequent construction of the trail/pathway will follow the methods outlined in the Arborist Report (Appendix E of Exhibit B1) to ensure protection of trees in the grove. See Finding G25.

#### Request H: DB21-0079 Waiver

Approval of DB21-0079 – Waiver: Minimum Open Space Location, is contingent on City Council approval of the Zone Map Amendment request (DB21-0073).

No conditions for this request.

#### Request I: SI21-0005 Abbreviated SROZ Map Verification

Approval of SI21-0005 SROZ Boundary Verification is contingent on City Council approval of the Zone Map Amendment request (DB21-0073).

No conditions for this request.

The following Conditions of Approval are provided by the Engineering, Natural Resources, or Building Divisions of the City's Community Development Department or Tualatin Valley Fire and Rescue, all of which have authority over development approval. A number of these Conditions of Approval are not related to land use regulations under the authority of the Development Review Board or Planning Director. Only those Conditions of Approval related to criteria in Chapter 4 of Wilsonville Code and the Comprehensive Plan, including but not limited to those related to traffic level of service, site vision clearance, recording of plats, and concurrency, are subject to the Land Use review and appeal process defined in Wilsonville Code and Oregon Revised Statutes and Administrative Rules. Other Conditions of Approval are based on City Code chapters other than Chapter 4, state law, federal law, or other agency rules and regulations. Questions or requests about the applicability, appeal, exemption or non-compliance related to these other Conditions of Approval should be directed to the City Department, Division, or non-City agency with authority over the relevant portion of the development approval.

# **Engineering Division Conditions:**

Request D: DB21-0075 Stage II Final Plan

- **PFD 1.** General: Public Works Plans and Public Improvements shall conform to the "Public Works Plan Submittal Requirements and Other Engineering Requirements" in Exhibit C1 and to specifics as found in the Frog Pond West Mater Plan (July 17, 2017).
- **PFD 2.** General: Streets shall be primarily constructed per the street type and cross-section as show in the Frog Pond West Master Plan.
- **PFD 3.** Prior to issuance of a Public Works permit: Applicant shall be required to enter into a Development and Annexation Agreement with the City. The Development and Annexation Agreement will address coordination with development activities to the east and west of this project.
- **Prior to Issuance of Public Works Permit**: Submit site plans to Engineering showing street improvements including pavement, curb, planter strip, street trees, sidewalk, and driveway approaches along site frontage on SW Frog Pond Lane, SW Willow Creek Drive, SW Larkspur Terrace, Street C, Street D, and Street E. Street improvements shall be constructed in accordance with the Public Works Standards.
- **PFD 5.** With the Public Works Permit: The construction drawings shall be modified to have the overflow from the storm facilities in Tract A and Tract B and street side swales connect directly to the storm line in SW Frog Pond Lane installed as part of the Frog Pond Ridge development.
- **PFD 6.** With the Public Works Permit: The construction drawings shall show all necessary temporary water line looping to avoid long dead-end water lines.
- **PFD 7.** Prior to Issuance of Public Works Permit: A final stormwater report shall be submitted for review and approval. The stormwater report shall include information and calculations to demonstrate how the proposed development meets the treatment and flow control requirements. The draft stormwater report shows a portion of the pre-development flows from the site drain to the southeast toward Willow Creek, however, some of those post-development flows are proposed to drain to the

- northwest toward Boeckman Creek. Post-development flows are required to drain in the direction of pre-development flows. The final stormwater report shall be revised so that post-development flows drain in the direction of pre-development flows. Additional LID stormwater facilities may be required to meet the water quality and flow control requirements.
- PFD 8. Prior to Issuance of Public Works Permit: The applicant shall obtain an NPDES 1200C permit from the Oregon Department of Environmental Quality and a Local Erosion Control Permit from the City of Wilsonville. All erosion control measures shall be in place prior to starting any construction work, including any demolition work. Permits shall remain active until all construction work is complete and the site has been stabilized. Permits will be closed out when home construction is completed and final certificates of occupancy have been issued for all homes in the subdivision.
- **PFD 9.** With the Public Works Permit: The applicant shall provide to the City a copy of correspondence that plans have been distributed to the franchise utilities. Prior to the issuance of the Public Works Permit: The applicant shall have coordinated the proposed locations and associated infrastructure design for the franchise utilities. Should permanent/construction easement or right-of-way be required to construct or relocate a franchise utility, the applicant shall provide a copy of the recorded documents.
- **PFD 10.** With the Public Works Permit: The construction drawings shall show the location of the existing septic system. Prior to final completeness of the Public Works Permit: Submit documentation that the existing on-site septic system was properly decommissioned per the requirements of OAR 340-071-0185.
- **PFD 11.** With the Public Works Permit: The construction drawings shall show the location of the existing well. Prior to final completeness of the Public Works Permit: Submit documentation that the existing well serving this property was properly abandoned in accordance with OAR 690-240 and the Water Resources Department requirements.
- PFD 12. With the Public Works Permit: Submit a copy of the DSL removal-fill permit for filling existing wetland. Prior to final completeness of the Public Works Permit: Submit documentation that all conditions of the DSL removal-fill permit have been met.
- **PFD 13.** With the Public Works Permit: The construction drawings shall show the 10-foot concrete trail extending from Street E east across Tract D to the development to the east.

#### Request F: DB21-0077 Tentative Subdivision Plat

The following conditions are in addition to the dedications and easements shown on the Tentative Subdivision Plat

- **PFF 1.** Prior to Final Plat Approval: Show dedication of an 8-foot public utility easement along the SW Willow Creek Drive right-of-way on Tract E.
- **PFF 2. Prior to Final Plat Approval:** Show dedication of a 15-foot temporary water line easement where temporary water lines are installed, as applicable.

**Prior to Final Plat Approval:** All public infrastructure improvements including but not limited to street, stormwater drainage, water quality and flow control, sanitary sewer, and water facilities shall be substantially complete with approval from the Community Development Director pursuant to Section 4.220 of the Development Code.

# **Building Division Conditions:**

#### **All Requests**

- **BD1.** Prior to construction of the subdivision's residential homes, designated through approved planning procedures, the following conditions must be met and approved through the Building Official:
  - a. Street signs shall be installed at each street intersection and approved per the public works design specifications and their required approvals.
  - b. All public access roads and alleys shall be complete to "Base Lift" for access to the residential home sites.
  - c. All public and service utilities to the private building lots must be installed, tested and approved by the City of Wilsonville's Engineering/Public Works Department or other service utility designee.
  - d. All required fire hydrants and the supporting piping system shall be installed, tested, and approved by the Fire Code Official prior to model home construction. (OFC 507.5).
- New and existing buildings shall have approved address labeled. Building numbers or approved building identification shall be placed in a position that is plainly legible and visible from the street or road fronting the property, including monument signs. These numbers shall contrast with their background. Numbers shall be a minimum of 4 inches high with a minimum stroke width of 1/2 inch. (OFC 505.1) Provide a physical address on the new home, as well as near the intersection of the private drive and public road visible from any approaches by a monument, pole or other sign used to identify the structure. (ORSC R319)

#### **Master Exhibit List:**

The entry of the following exhibits into the public record by the Development Review Board confirms its consideration of the application as submitted. The exhibit list below includes exhibits for Planning Case Files DB21-0072 through DB21-0079 and SI21-0005. The exhibit list below reflects the electronic record posted on the City's website and retained as part of the City's permanent electronic record. Any inconsistencies between printed or other electronic versions of the same Exhibits are inadvertent and the version on the City's website and retained as part of the City's permanent electronic record shall be controlling for all purposes.

#### Planning Staff Materials

- **A1.** Staff report and findings (this document)
- **A2.** Development Code Section 4.127 as adopted at time of submittal prior to changes per Ordinance No. 851, effective 11/15/2021.
- A3. Staff's Presentation Slides for Public Hearing (to be presented at Public Hearing)

#### Materials from Applicant

# B1. Applicant's Narrative and Materials – Available Under Separate Cover

Land Use Application Form

Land Use Narrative

Appendix A: Annexation Documents

Appendix B: Preliminary Stormwater Report

Appendix C: Traffic Impact Analysis

Appendix D: SROZ Wetland Report

Appendix E: Arborist Report

Appendix F: Geotechnical Report

Appendix G: CCRs and Bylaws

Appendix H: Example House Plans

Appendix I: Republic Services Service Provider Letter

Appendix J: TVF&R Service Provider Letter

Appendix K: Emails about BPA Easements

#### B2. Full Size Drawings and Plans – Available Under Separate Cover

P0.00 Cover Sheet

P1.00 Existing Conditions - Aerial

P1.10 Existing Conditions – Survey Mapping

P2.00 Preliminary Site Plan

P2.10 Preliminary Street Cross Sections

P3.00 Preliminary Plat

P4.00 Preliminary Utility Plan

P5.00 Preliminary Grading Plan

- P6.00 Annexation Plan
- P7.00 Zoning Map
- P8.00 Proposed Circulation and Connectivity
- P9.00 Sub-districts and Density
- L1.00 Tree Protection and Removal Plan
- L1.10 Existing Tree Tables
- L2.00 Landscape Plan Overall
- L2.10 Landscape Plan Tracts D and E
- L2.20 Landscape Plan Tracts A and B
- L2.30 Landscape Plan LIDA Planters
- L2.40 Landscape Notes and Details
- IL-1 Illumination Notes
- IL-2 Illumination Details
- IL-3 Illumination Details
- IL-4 Illumination Plan
- B3. Incompleteness Response Memos Dated January 8 and February 18, 2022

Development Review Team Correspondence

**C1.** Engineering Division Conditions

# **Procedural Statements and Background Information:**

- 1. The statutory 120-day time limit applies to this application. The applicant first submitted the application on November 4, 2021. Staff conducted a completeness review within the statutorily allowed 30-day review period and found the application to be incomplete on December 3, 2021. The applicant submitted additional material on January 7, 2022. Staff conducted a second completeness review within the statutorily allowed 30-day review period and found the application to be incomplete on February 4, 2022. The application submitted additional materials on February 18, 2022. Staff conducted a third completeness review within the statutorily allowed 30-day review period and deemed the application complete on February 25, 2022. The City must render a final decision for the request, including any appeals, by June 25, 2022.
- 2. Surrounding land uses are as follows:

Compass Direction	Zone:	Existing Use:
North	RRFF-5	Rural Residential/Agriculture
East	RN	Single-family Residential (Frog Pond Crossing, recently approved)
South	RN	Single-family Residential (Frog Pond Ridge, under construction)
West	RRFF-5 (Proposed RN)	Single-family Residential (Frog Pond Vista, recently approved by DRB pending City Council action 4/18/2022)

- 3. Previous City Planning Approvals: None
- 4. The applicant has complied with Sections 4.013-4.031 of the Wilsonville Code, said sections pertaining to review procedures and submittal requirements. The required public notices have been sent and all proper notification procedures have been satisfied.

# Findings:

NOTE: Pursuant to Section 4.014 the burden of proving that the necessary findings of fact can be made for approval of any land use or development application rests with the applicant in the case.

#### **General Information**

Application Procedures-In General Section 4.008

The City's processing of the application is in accordance with the applicable general procedures of this Section.

Initiating Application Section 4.009

The owners of all property included in the application signed the application forms. West Hills Land Development LLC initiated the application with their approval.

Pre-Application Conference Subsection 4.010 (.02)

Following a request from the applicant, the City held a pre-application conference for the proposal on July 1, 2021 (PA21-0016), in accordance with this subsection.

Lien Payment before Approval Subsection 4.011 (.02) B.

No applicable liens exist for the subject property. The application can thus move forward.

General Submission Requirements Subsection 4.035 (.04) A.

The applicant has provided all of the applicable general submission requirements contained in this subsection.

Zoning-Generally Section 4.110

This proposed development is in conformity with the applicable zoning district and general development regulations listed in Sections 4.150 through 4.199, applied in accordance with this Section.

# Request A: DB21-0072 Annexation

As described in the Findings below, the request meets the applicable criteria or will by Conditions of Approval.

# **Comprehensive Plan-Annexation and Boundary Changes**

Consistent with Future Planned Public Services Implementation Measure 2.2.1.a.

A1. The Frog Pond West Master Plan establishes the future planned public services and funding plan for the subject property. The development of public services and funding will be consistent with the Frog Pond West Master Plan thus allowing the annexation to proceed. West Hills Land Development LLC and the City will enter into a Development and Annexation Agreement detailing provision and development of public services as required by Conditions of Approval.

Demonstrated Need for Immediate Urban Growth Implementation Measure 2.2.1.a.

**A2.** Metro brought the subject area into the Urban Growth Boundary (UGB) in 2002 to meet demonstrated regional housing needs. With adoption for the Frog Pond West Master Plan the subject area is now primed for development to help meet regional housing needs.

Adherence to State and Metro Annexation Laws and Standards Implementation Measure 2.2.1.e.

**A3.** This review applies all applicable Metro and State rules, regulations, and statutes as seen in findings below.

Orderly, Economic Provision of Public Facilities and Services Implementation Measure 2.2.1.e. 1.

**A4.** The Frog Pond Area Plan includes implementation measures to ensure the orderly and economic provision of public facilities and services for the Frog Pond Area, including Frog Pond West. The applicant proposes site development with concurrent applications for Stage I and Stage II Planned Unit Development and Land Division, which proposes the extension of public facilities and services to the Frog Pond Oaks site. These proposed services are generally consistent with the Frog Pond Area Plan and Frog Pond West Master Plan, and the City's Finance Plan and Capital Improvements Plan.

Availability of Sufficient Land for Uses to Insure Choices over 3-5 Years Implementation Measure 2.2.1.e. 2.

**A5.** The inclusion of the Frog Pond area within the UGB and the adoption of the Frog Pond Area Plan demonstrate the need for residential development in the Frog Pond area.

Annexation of the subject site will allow development of the uses envisioned by the adopted Frog Pond West Master Plan.

# Wilsonville Development Code-Annexation

Authority to Review Quasi-Judicial Annexation Requests Subsections 4.030 (.01) A. 11, 4.031 (.01) K, 4.033 (.01) F., and 4.700 (.02)

**A6.** The review of the quasi-judicial annexation request by DRB and City Council is consistent with the authority established in the Development Code.

Procedure for Review, Etc. Subsections 4.700 (.01). and (.04)

**A7.** The submission materials from the applicant include an annexation petition signed by the necessary parties, a legal description and map of the land to be annexed, and a narrative describing conformance with applicable criteria. City Council, upon recommendation from the DRB, will declare the subject property annexed.

Adoption of Development Agreement with Annexation Subsection 4.700 (.05)

**A8.** Subject to requirements in this subsection and the Frog Pond West Master Plan, Conditions of Approval require the necessary parties enter into a Development and Annexation Agreement with the City covering the annexed land.

#### **Metro Code**

Local Government Boundary Changes Chapter 3.09

**A9.** The request is within the UGB, meets the definition of a minor boundary change, satisfies the requirements for boundary change petitions, and is consistent with both the Comprehensive Plan and the Frog Pond West Master Plan.

# **Oregon Revised Statutes (ORS)**

Authority and Procedure for Annexation ORS 222.111

**A10.** The request meets the applicable requirements in State statute including the facts that the subject property is within the UGB and is contiguous to the City, the request has been initiated by the property owners of the land being annexed, and all property owners and a majority of electors within the annexed area consent in writing to the annexation.

Procedure Without Election by City Electors ORS 222.120

**A11.** The City charter does not require elections for annexation, the City is following a public hearing process defined in the Development Code, and the request meets the applicable requirements in State statute including the facts that all property owners and a majority of electors within the annexed area consent in writing to the annexation. Annexation of the subject property thus does not require an election.

Annexation by Consent of All Owners and Majority of Electors ORS 222.125

**A12.** All property owners and a majority of electors within the annexed area have provided their consent in writing. However, the City is following a public hearing process as prescribed in the City's Development Code concurrent with a Zone Map Amendment request and other quasi-judicial land use applications.

# **Oregon Statewide Planning Goals**

Planning Goals – Generally Goals 1, 2, 5, 6, 8, 9, 11, 12, 13, 14

**A13.** The area proposed for annexation will be developed consistent with the City's Comprehensive Plan and the Frog Pond West Master Plan, both of which have been found to meet the Statewide Planning Goals.

Housing Goal 10

- **A14.** The proposed Comprehensive Plan map amendments will continue to allow the City to meet its housing goals and obligations reflected in the Comprehensive Plan. Specifically:
  - The City has an existing Housing Needs Analysis and Buildable Lands Inventory adopted in 2014 collectively known as the Wilsonville Residential Land Study. The key conclusions of this study are that Wilsonville: (1) may not have a 20-year supply of residential land and (2) the City's residential policies meet Statewide Planning Goal 10 requirements.
  - Under the Metro forecast, Wilsonville is very close to having enough residential land to accommodate expected growth. Wilsonville could run out of residential land by 2032.
  - If Wilsonville grows faster than the Metro forecast, based on historic City growth rates, the City will run out of residential land before 2030.
  - Getting residential land ready for development is a complex process that involves decisions by Metro, City decision makers, landowners, the Wilsonville community,

and others. The City has started the master planning process for Frog Pond East and South neighborhoods to ensure that additional residential land is available within the City. The City also adopted a new plan and development standards for more multi-family units in the Wilsonville Town Center. Finally, the City provides infill opportunities, allowing properties with existing development at more rural densities to be re-zoned for more housing, which this application falls under.

- Wilsonville is meeting Statewide Planning Goal 10 requirements to "provide the
  opportunity for at least 50 percent of new residential units to be attached single
  family housing or multiple family housing" and to "provide for an overall density
  of 8 or more dwelling units per net buildable acre."
- Wilsonville uses a two-map system, with a Comprehensive Plan Map designating a
  density for all residential land and Zone Map with zoning to implement the
  Comprehensive Plan designation. Rezoning the subject property to a higher density
  zone consistent with the Comprehensive Plan will ensure related zone map
  amendment and development approvals support the Comprehensive Plan and Goal
  10.
- The proposal increases density allowed and development capacity within the
  existing UGB and improving the capacity identified in the 2014 study. The type of
  housing is anticipated to be single-family; however, the approval will allow middle
  housing consistent with House Bill 2001 and newly implemented City code to allow
  middle housing types.
- The proposal directly impacts approximately 2.2% of the developable residential land identified in the 2014 Wilsonville Residential Land Study (approximately 10.46 of 477 acres).

#### Request B: DB21-0073 Zone Map Amendment

As described in the Findings below, the request meets the applicable criteria or will by Conditions of Approval.

#### Comprehensive Plan

"Residential Neighborhood" on Comprehensive Plan Map, Purpose of "Residential Neighborhood" Designation Policy 4.1.7.a.

**B1.** The subject area has a Comprehensive Plan Map Designation of "Residential Neighborhood". The designation enables development of the site consistent with the purpose of this designation as set forth in the legislatively adopted Frog Pond West Master Plan, resulting in an attractive, cohesive and connected residential neighborhood with high

quality architecture and community design, transportation choices, and preserved and enhanced natural resources.

"Residential Neighborhood" Zone Applied Consistent with Comprehensive Plan Implementation Measure 4.1.7.c.

**B2.** The applicant requests the subject area receive the zoning designation of Residential Neighborhood (RN) as required for areas with the Comprehensive Plan Map Designation of "Residential Neighborhood".

Safe, Convenient, Healthful, and Attractive Places to Live Implementation Measure 4.1.4.c.

**B3.** The proposed RN zoning allows the use of planned developments consistent with the legislatively adopted Frog Pond West Master Plan, enabling development of safe, convenient, healthful, and attractive places to live.

Residential Density

Implementation Measure 4.1.4.u.

**B4.** The subject area will be zoned RN allowing application of the adopted residential densities of the Frog Pond West Master Plan. The sub-districts established in the Frog Pond West Master Plan govern the allowed residential densities. See also Request C, Stage I Preliminary Plan.

# **Development Code**

Zoning Consistent with Comprehensive Plan Section 4.029

**B5.** The applicant requests a zone change concurrently with a Stage I Preliminary Plan, Stage II Final Plan, and other related development approvals. The proposed zoning designation of RN is consistent with the Comprehensive Plan "Residential Neighborhood" designation. See also Finding B2 above.

Base Zones

Subsection 4.110 (.01)

**B6.** The requested zoning designation of RN is among the base zones identified in this subsection.

# Residential Neighborhood (RN) Zone

Purpose of the Residential Neighborhood (RN) Zone Subsection 4.127 (.01)

**B7.** The request to apply the RN Zone on lands designated "Residential Neighborhood" on the Comprehensive Plan Map enables a planned development process implementing the

"Residential Neighborhood" policies and implementation measures of the Comprehensive Plan and the Frog Pond West Master Plan.

Permitted Uses in the Residential Neighborhood (RN) Zone Subsection 4.127 (.02)

**B8.** Concurrent with the zone map amendment request the applicant requests approval of a 41-lot residential subdivision. Single-family dwelling units, Duplex, Triplex, Quadplex, Cluster Housing, Cohousing, Cluster Housing (Frog Pond West Master Plan), open space, and public and private parks are among the permitted uses in the RN Zone.

Residential Neighborhood (RN) Zone Sub-districts and Residential Density Subsection 4.127 (.05) and (.06)

**B9.** The proposed uses, number of lots, preservation of open space, and general block and street layout are generally consistent with the Frog Pond West Master Plan. Specifically in regards to residential land use lot count, the proposed Stage I area includes portions of medium lot Sub-district 11 and small lot Sub-district 10. A full discussion of compliance with the sub-districts and residential density is included under Request C, Stage I Preliminary Plan.

# Request C: DB21-0074 Stage I Preliminary Plan

As described in the Findings below, the request meets the applicable criteria or will by Conditions of Approval.

#### **Comprehensive Plan**

City Supports Development of Land within City Consistent with Land Use Designation Goal 2.1, Policy 2.1.1., Implementation Measure 2.1.1.a., Policy 2.2.1.

**C1.** The City's Comprehensive Plan, Frog Pond Area Plan, and Frog Pond West Master Plan designate the subject property for residential use. The Frog Pond West Master Plan specifically identifies procedures for development of the subject and surrounding land, thus supporting its development for residential lots so long as proposed development meets applicable policies and standards.

Urbanization for Adequate Housing for Workers Employed in Wilsonville, Jobs and Housing Balance

Implementation Measures 2.1.1.b., 4.1.4.l., 4.1.4.p.

**C2.** The proposal provides for urbanization of an area planned for residential use to provide additional housing within the City available to workers employed within the City. However, no special provisions or programs target the units to workers employed within the City.

Encouraging Master Planning of Large Areas Implementation Measure 2.1.1.f.2.

**C3.** The proposed development is part of a larger area covered by the Frog Pond West Master Plan consistent with the City's policies and encouragement related to master planning.

City Obligated to do its Fair Share to Increase Development Capacity within UGB Implementation Measure 2.2.1.b.

**C4.** The property is within the urban growth boundary and available for use consistent with its residential designation. Allowing development of the property for additional residential lots supports the further urbanization and increased capacity of residential land within the UGB.

Urban Development Only Where Necessary Facilities can be Provided Implementation Measure 3.1.2.a.

**C5.** As can be found in the findings for the Stage II Final Plan, the proposed development provides all necessary facilities and services consistent with the Frog Pond West Master Plan.

Provision of Usable Open Space Implementation Measures 3.1.11.p., 4.1.5.kk.

**C6.** The proposal provides usable open space throughout the subdivision as required by the Frog Pond Master Plan for small lot sub-districts. Findings related to Section 4.127 of the Development Code and Findings H1 and H2 for the waiver request offer additional details related to provision of usable open space.

Consistency with Street Demonstration Plans May Be Required Implementation Measure 3.2.2.

**C7.** Section 4.127 requires the area subject to the Stage I Preliminary Plan be consistent with the street demonstration plan in Figure 18 of the Frog Pond West Master Plan. The proposed street layout is generally consistent with the street demonstration plan with variations as noted in Finding D15.

Wide Range of Housing Choices, Planning for a Variety of Housing Policy 4.1.4., Implementation Measures 4.1.4.b., 4.1.4.c., 4.1.4.d., 4.1.4.j., 4.1.4.o.

**C8.** The Frog Pond Area Plan and the Frog Pond West Master Plan identify a variety of single-family homes and middle housing as the appropriate housing types for the subject area as part of the broader mix of housing in Wilsonville.

Accommodating Housing Needs of Existing Residents Implementation Measure 4.1.4.f.

**C9.** The applicant intends to provide a housing product attractive to existing residents of the City as a whole, including current homeowners and current renters looking to purchase in

a medium to high price range, similar to other nearby homes. The applicant proposes small and medium-sized lots to accommodate detached dwelling units. Within the Residential Neighborhood zone a variety of middle housing types are also permitted.

# **Planned Development Regulations**

Planned Development Lot Qualifications Subsection 4.140 (.02)

C10. The planned 41-lot subdivision will accommodate residential building lots, provide functional public streets, and be surrounded by open space and recreational opportunities consistent with the purpose of Section 4.140. The proposed subdivision is 10.46 acres and is suitable for planning and development. The property is not currently nor is it proposed to be zoned "PD" (Planned Development). Concurrently with the request for a Stage I Preliminary Plan, the applicant proposes to rezone the property to RN (Residential Neighborhood). Pursuant to the Frog Pond West Master Plan development in the RN zone follows the same planned development procedure as PDR zones.

Ownership Requirements Subsection 4.140 (.03)

**C11.** The owners of the subject property have signed an application form included with the application.

Professional Design Team Subsection 4.140 (.04)

**C12.** Li Alligood, AICP, of Otak, Inc. is the coordinator of a professional design team with all the necessary disciplines including engineers, a landscape architect, and a planner, among other professionals.

Planned Development Application Requirements Subsection 4.140 (.07)

- **C13.** Review of the proposed Stage I Preliminary Plan has been scheduled for a public hearing before the DRB in accordance with this subsection and the applicant has met all the applicable submission requirements as follows:
  - The property affected by the Stage I Preliminary Plan is under an application by the property owners.
  - The applicant submitted a Stage I Preliminary Plan request on a form prescribed by the City.
  - The applicant identified a professional design team and coordinator. See Finding C12.
  - The applicant has stated the uses involved in the Stage I Preliminary Plan and their locations.
  - The applicant provided boundary information.
  - The applicant has submitted sufficient topographic information.

- The applicant provided a tabulation of the land area to be devoted to various uses.
- The applicant does not propose a stage development schedule.
- Any necessary performance bonds will be required.

# Standards for Residential Development in Any Zone

Outdoor Recreational Area and Open Space Land Area Requirements Subsection 4.113 (.01)

**C14.** The Frog Pond West Master Plan controls outdoor recreational area and open spaces for the subject and surrounding areas. The amount of open space in the proposed development is consistent with the Frog Pond West Master Plan. The applicant requests a waiver on the location of the required open space in the R-5 sub-district. For additional information see Findings H1 and H2.

## **Residential Neighborhood Zone**

Permitted Uses Subsection 4.127 (.02)

**C15.** The applicant proposes residential lots and open spaces, which are or will accommodate allowed uses in the RN Zone.

Residential Neighborhood Sub-districts Subsection 4.127 (.05)

**C16.** The proposed Stage I Preliminary Plan area includes portions of small lot Sub-district 10 and medium lot Sub-district 11.

Minimum and Maximum Residential Lots Subsection 4.127 (.06)

C17. The proposed number of residential lots, preservation of open space, and general block and street layout are generally consistent with the Frog Pond West Master Plan. Specifically in regards to residential lot count, the proposed Stage I area includes portions of small lot Sub-district 10 and medium lot Sub-district 11. The following table summarizes how the proposed residential lots in each Sub-district are generally consistent with the Master Plan recommendations. While the applicant proposes 29 lots in Sub-district 11, which is one (1) more than the minimum number in the range for this part of the subdivision, 12 lots are proposed in Sub-district 10, which falls short of the proportional density requirement by three (3) lots.

Sub-district	Gross		Established			Total lots within
and Land	Site	Percent	lot range			Sub-district -
Use	Area	of Sub-	for Sub-	Lot Range	Proposed	Approved and
Designation	(ac)	district	district	for Site	Lots	Proposed
10 – R-5	2.8	50.2%	30-38	15-19	12	5 Approved
						12 Proposed
						17 Total
11 – R-7	7.7	60.3%	46-58	28-35	29	24 Approved
						29 Proposed
						53 Total
Total	10.5			41-54	41	

The City may allow a reduction in the minimum density for a sub-district when it is demonstrated that the reduction is necessary due to topography, protection of trees, wetlands and other natural resources, constraints posed by existing development, infrastructure needs, provision of non-residential uses and similar physical conditions.

Three (3) fewer lots that the minimum density are proposed due to a combination of factors related to topography, infrastructure needs, and provision of non-residential uses. As described by the applicant, due to the overall site's topography and drainage pattern, two large stormwater tracts proposed to be located in Sub-district 10 to manage stormwater from both Sub-districts 11 and 10. Although low impact development approach (LIDA) facilities are proposed on the extension of SW Windflower Street (Public Street C), SW Trillium Street (Public Street D), SW Frog Pond Lane, and SW Willow Creek Drive, adding additional LIDA facilities to the site will not mitigate the need for, or reduce the size of the two stormwater facilities proposed in Tracts A and B (see Appendix B for stormwater calculations).

As further described by the applicant, due to the street alignments and extensions required by the Frog Pond West Master Plan, the proposed lots in Sub-district 10 are limited in configuration and location. Proposed Lots 1-6, bounded by SW Windflower Street (Public Street C), SW Frog Pond Lane, SW Willow Creek Drive, and SW Larkspur Terrace in the SW corner of the sub-district, are all larger than minimum lot size requirements. An additional lot abutting SW Windflower Street (Public Street C) could meet the minimum 35-ft. width and 60-ft. depth requirement, but could not meet the minimum 4,000 sq. ft. lot area standard. The total area of this block, minus Tract A, is approximately 28,000 sq. ft. Assessing area alone, there is space to create one (1) additional lot, which would be seven (7) lots. However, given the constraints of the required street system, and placement of a stormwater management facility, only six (6) lots can practically fit, while meeting minimum lot standards. As a result, the lots, as proposed, are larger than the minimum standard of Sub-district 10, but still smaller than those proposed in the medium lot Sub-district 11/R-7 portion of the site.

The proposed development of 12 lots, rather than the minimum of 15 lots, in this portion of Sub-district 10 exceeds the minimum lot development standards while preserving significant trees, providing adequate stormwater management infrastructure, and allowing for compliant future development within the Master Plan area. The configuration of lots proposed will allow for buildout of these sub-districts consistent with the Master Plan recommendations.

Parks and Open Space beyond Master Planned Parks Subsection 4.127 (.09) B.

C18. The proposed Stage I Preliminary Plan area includes residential land designated R-5 in Subdistrict 10 in the Frog Pond West Master Plan, thus the code requires 10% of the net developable area within this sub-district to be in open space. Net developable area does not include land for nonresidential uses, SROZ-regulated lands, streets and private drives, alleys and pedestrian connections. Of this open space, 50% is to be usable open space. Open space is provided in accordance with this criterion, as noted in Finding D14, within the R-7 medium lot Sub-district 11. The applicant has requested a waiver to locate the open space in Sub-district 11 rather than the R-5 small lot Sub-district 10. See Request H for additional discussion regarding the waiver request.

## Request D: DB21-0075 Stage II Final Plan

As described in the Findings below, the request meets the applicable criteria or will by Conditions of Approval.

## Stage II Final Plan Submission Requirements and Process

Consistency with Comprehensive Plan and Other Plans Subsection 4.140 (.09) J. 1.

**D1.** As demonstrated in Findings C1 through C9 under the Stage I Preliminary Plan the project is consistent with the Comprehensive Plan. This review includes review for consistency with the Frog Pond West Master Plan.

Traffic Concurrency Subsection 4.140 (.09) J. 2.

**D2.** The Traffic Impact Analysis (see Exhibit B1) performed by the City's consultant, DKS Associates, identifies the most probable used intersections for evaluation as:

SW Stafford Road/SW Frog Pond Lane SW Stafford Road/SW Brisband Street SW Boeckman Road/SW Stafford Road/SW Advance Road/SW Wilsonville Road SW Boeckman Road/SW Willow Creek Drive SW Boeckman Road/SW Canyon Creek Road SW Boeckman Road/SW Parkway Avenue

The study intersections meet the City of Wilsonville's operating standard for the existing conditions. The study intersections will continue to perform at Level of Service D or better with the proposed project and thus meet City standards.

The Traffic Impact Analysis for the project (DKS, November 2021) did not include analysis of the SW Stafford Road/SW 65th Avenue intersection, as it was found to already fail to meet Clackamas County standards under existing 2021 conditions. The Clackamas County 20year Capital Project List includes a proposed future roundabout at the SW Stafford Road/SW 65th Avenue/SW Elligsen Road intersection (Project ID 1079) as the recommended improvement. The City's Transportation System Plan identifies this as a high priority project (Project SI-03) under the jurisdiction of Clackamas County. The City's cost share of the project is 25% of the total project cost with the County funding the remaining portion. The transportation SDC's collected as part of this development will contribute toward the City's share of the proposed intersection improvement costs. As the SW Stafford Road/SW 65th Avenue intersection is outside the City's jurisdiction, it is not possible to require the completion of these improvements within the specified timeframe. The improvements will be constructed on the timeline set forth by the County's 20-Year Capital Project List. In the meantime, the City's Boeckman Creek Corridor Project, which includes improving the intersection of SW Canyon Creek Road and SW Boeckman Road, will also include temporary signalization at the SW Stafford Road/SW 65th Avenue intersection, which will improve the flow of traffic at this intersection.

Facilities and Services Concurrency Subsection 4.140 (.09) J. 3.

**D3.** The applicant proposes sufficient facilities and services, including utilities, concurrent with development of the residential subdivision.

Adherence to Approved Plans Subsection 4.140 (.09) L.

**D4.** Conditions of Approval ensure adherence to approved plans except for minor revisions approved by the Planning Director.

## **General Residential Development Standards**

Effects of Compliance Requirements and Conditions on Cost of Needed Housing Subsection 4.113 (.13)

**D5.** No parties have presented evidence nor has staff discovered evidence that provisions of this section are such that additional conditions, either singularly or cumulatively, have the

effect of unnecessarily increasing the cost of housing or effectively excluding a needed housing type.

Underground Utilities Required Subsection 4.118 (.02) and Sections 4.300 to 4.320

**D6.** The applicant proposes installation of all new utilities underground. The applicant or City will underground all existing utility lines fronting the subject properties.

Habitat Friendly Development Practices to be Used to the Extent Practicable Subsection 4.118 (.09)

D7. The applicant has designed the project to minimize grading to only what is required to install site improvements and build homes. The applicant has designed, and will construct, water, sewer, and stormwater infrastructure in accordance with the applicable City requirements in order to minimize adverse impacts on the site, adjacent properties, and surrounding resources. The project proposes to fill the existing on-site wetland and is required to submit a copy of the DSL removal-fill permit for filling the wetland with the Public Works Permit. Prior to final completeness of the Public Works Permit, the applicant is required to submit documentation that all conditions of the DSL removal-fill permit have been met. The wetland is not deemed locally significant or found within the Significant Resource Overlay Zone (SROZ). The applicant has included the SROZ Verification Report in Exhibit B1 (Appendix D). See additional discussion under Request I.

# Residential Neighborhood (RN) Zone

General Lot Development Standards Subsection 4.127 (.08) Table 2.

**D8.** The applicant proposes lots reviewed for consistency with applicable development code standards and the Frog Pond West Master Plan. The proposed lots meet or exceed the standards of Table 2, or the applicant can meet or exceed the standards with final design, as follows:

	R-7 Medium Lot		R-5 Sr	mall Lot	
Standard	Sub-d	istrict 11	Sub-di	strict 10	Compliance Notes
	Required	Proposed	Required	Proposed	
Min. Lot Size	6,000 sf	6,000-7,023 sf	4,000 sf	4,204-5,318	Standard is met.
				sf	
Min. Lot Depth	60 ft	91-130.8 ft	60 ft	92-101.5 ft	Standard is met.
Min. Lot Width	35 ft	38.9-86.7 ft	35 ft	36.1-49 ft	Standard is met.
Max. Lot	45%	45% max	60%	60% max	Standard can be met.
Coverage					Example floor plan
					footprints range from
					1,268 to 2,480 sq ft. One or
					more could be placed on

					each proposed lot without exceeding max. lot coverage.
Max. Bldg Height	35 ft	35 ft max	35 ft	35 ft max	Standard can be met. Per applicant's materials, houses will be max 35 ft height.
Min. Front Setback	15 ft	15 ft min	12 ft	12 ft min	Standard can be met.
Min. Rear Setback	15 ft	15 ft min	15 ft	15 ft min	Standard can be met.
Min. Side Setback	5 ft (10 ft for corner lots)	5 ft min (10 ft min on corner lots)	5 ft (10 ft for corner lots)	5 ft min (10 ft min on corner lots)	Standard can be met.
Min. Garage Setback from Alley	18 ft	18 ft min	18 ft	18 ft min	Standard can be met.
Min. Garage Setback from Street	20 ft	20 ft min	20 ft	20 ft min	Standard can be met.

Frog Pond West-Specific Lot Development Standards Subsection 4.127 (.08) C. and D.

**D9.** The proposed lots meet standards specific to Frog Pond West, or the applicant can meet the standards with final design, as follows:

Standard				Compliance Notes
Small-lot Sub- districts (include at least one element)	Sufficient Information Provided to Determine Compliance	Compliance to be Determined at Building Permit Review	N/A	Standard can be met.
Wall and	Provided	Not Provided	N/A	No lots adjacent to SW
landscaping for lots adjacent to Stafford and Boeckman Road				Stafford and SW Boeckman Roads.

No driveway	Met	Not Met	N/A	Standard is met.
access to				
collectors for				
small and				
medium lots				

Open Space Requirements Subsection 4.127 (.09)

D10. As stated in Subsection 4.127 (.09) B. 2., R-5 sub-districts require 10% of the net developable area to be in open space. Net developable area does not include land for nonresidential uses, SROZ-regulated lands, streets and private drives, alleys and pedestrian connections. Of this open space, 50% is to be usable open space. The project contains a portion of the R-5 Sub-district 10, and, therefore, the standard applies. Due to the proposed location of stormwater facilities, which serve both Sub-districts 10 and 11 within the site, as well as street alignments and extensions required by the Frog Pond West Master Plan, adequate space is not available to meet the minimum open space standards of the R-5 Sub-district 10, while maximizing available housing density for the sub-district. While the applicant greatly exceeds the required minimum open space and minimum usable open space requirements, the open space (Tracts D and E) is located outside the R-5 sub-district. The applicant has requested a waiver (Request H) to locate the open space outside of the R-5 sub-district boundaries in the R-7 sub-district portion of the site consistent with the provisions of this subsection. Compliance with the size requirements is as follows:

Net Developable Area in Small	Minimum Open Space		Minimum Usable Open Space		Compliance Notes
Lot Subdistricts					
	Required	Proposed	Required	Proposed	
	(10%)	(67%)	(50% of	(569% of	
			min. open	min. open	
			space)	space)	
120,252 sf	12,025 sf	80,230 sf	6,013 sf	68,470 sf	Standard is met through
					waiver request. See
					Request H.

A waiver has been requested by the applicant to allow the minimum open space required in the Sub-district 10/R-5 zone to be located in the Sub-district 11/R-7 zoned portion of the site. See Request H and Findings H1 and H2.

Block, Access, and Connectivity Consistent with Frog Pond West Neighborhood Plan Subsection 4.127 (.10) and Figure 18. Frog Pond West Master Plan

**D11.** The Street Demonstration Plan is an illustrative layout of the desired level of connectivity in the Frog Pond West neighborhood and is intended to be guiding, not binding, allowing for flexibility provided that overall connectivity goals are met. The block size and shape, access, and connectivity of the proposed subdivision complies with Figure 18 of the Frog Pond West Master Plan or is an allowed variation as follows:

Street Segment	Generally Consistent with Figure 18	Allowed Variation	Explanation of Variation
SW Frog Pond Lane			
SW Willow Creek Drive			Portion north of SW Trillium Street (Public Street D) shifted off property to west in Frog Pond Vista subdivision to preserve mature tree grove in Tract E.
SW Windflower Street (Public Street C)			
SW Trillium Street (Public Street D)			
SW Larkspur Terrace			Segment between SW Windflower Street (Public Street C) and SW Trillium Street (Public Street D) not provided. Connectivity provided through Pedestrian Connection in Tract C shared with Frog Pond Crossing subdivision to east.
SW Marigold Terrace			
Public Street E			Shifted east of alignment in Street Demonstration Plan to preserve mature tree grove in Tract E
Pedestrian Connection (Tract C)			West portion of cross section provided to complete Pedestrian Connection in Frog Pond Crossing subdivision to east. Tract C is wider than the required cross section due to placement of a temporary water line; a condition of approval ensures that trees are planted consistently on both sides of this Pedestrian Connection.

The proposed modified grid pattern provides an efficient street connection to SW Frog Pond Lane and SW Stafford Road with interior streets providing efficient pedestrian connections through the attached sidewalks and Pedestrian Connections. The grid pattern with attached sidewalks provides for a substantially equivalent level of pedestrian connectivity and does not require out-of-direction pedestrian travel, nor does it result in greater distances for pedestrian access to the proposed subdivision from the above streets than would otherwise be the case if the Street Demonstration Plan were adhered to.

Main Entrance, Garage, Residential Design, and Building Orientation Standards Subsections 4.127 (.14-.18)

**D12.** The proposed subdivision provides lots of sufficient size and of a typical orientation to meet the RN zone design standards, or the applicant can meet the standards at the time of building permit review, as follows:

Standard			Compliance Notes
Main Entrance Standards	Sufficient Information Provided to Determine Compliance	Compliance to be Determined at Building Permit Review	Standard can be met.
Garage Width Standards	Sufficient Information Provided to Determine	Compliance to be Determined at Building	Standard can be met. Subdivision includes a
Startauras	Compliance	Permit Review	mix of lots greater and less than 50 feet at the
			front lot line.
Garage Orientation Towards Alley or	Alleys or Shared Driveways in Subdivision	No Alleys or Shared Driveways in Subdivision	Standard can be met.
Shared Driveway			
Residential Design Standards	Sufficient Information Provided to Determine Compliance	Compliance to be Determined at Building Permit Review	Standard can be met.
0 11 7	D 1 1D 1 /4// 1 1	B 11 1B 1 /4 // 1 1	0 111 1 1 10
Small-Lot Subdistricts – House Plan	Required Duplex/Attached Units	Provided Duplex/Attached Units	Small lot area less than 10 acres.
Variety	0	0	

Fences	Sufficient Information	Compliance to be	Standard can be met.
	Provided to Determine	Determined at Building	
	Compliance	Permit Review	
Homes Adjacent	Schools or Parks adjacent to	N/A	Lots 13, 27, and 28-41 abut
to School and	Lots		private open space in
Parks and Public		5	Tracts C, D and E and are
Open Spaces			not subject to these
		]	standards.

## **On-site Pedestrian Access and Circulation**

Continuous Pathway System Section 4.154 (.01) B. 1.

**D13.** The submitted plans show sidewalks along the frontages of all lots providing a continuous pathway system throughout the proposed subdivision. In addition to the sidewalk system, pedestrian/bicycle connections are proposed through Tracts C, D and E. These additional connections are consistent with Figure 18 of the Frog Pond West Master Plan. The proposal also enables connections to future adjacent development. To ensure full access and function of the planned pathway system for the public, Condition of Approval PDD 3 requires public access easements across all pathways within private tracts. Condition of Approval PDD 4 requires the provision of a pedestrian connection to Tax Lots 500 to the west (in Frog Pond Vista) and 300 to the east (in Frog Pond Crossing) and to the north via the pathway in Tracts D and E to the future SW Kahle Road right-of-way to ensure a continuous pathway system to adjacent properties.

Safe, Direct, and Convenient Section 4.154 (.01) B. 2.

**D14.** The submitted plans show sidewalks and pathways providing safe, direct, and convenient connections consistent with Figure 18 of the Frog Pond West Master Plan.

Vehicle/Pathway Separation Section 4.154 (.01) B. 3.

**D15.** The proposed design vertically and/or horizontally separates all sidewalks and pathways from vehicle travel lanes except for driveways and crosswalks.

Crosswalks Delineation Section 4.154 (.01) B. 4.

**D16.** A Condition of Approval requires all crosswalks shall be clearly marked with contrasting paint or paving materials (e.g., pavers, light-colored concrete inlay between asphalt, or similar contrast).

Pathway Width and Surface Section 4.154 (.01) B. 5.

**D17.** The applicant proposes all pathways to be concrete, asphalt brick/masonry pavers, or other durable surface, and at least 5 feet wide, meeting or exceeding the requirement.

## **Parking Area Design Standards**

Minimum and Maximum Parking Subsection 4.155 (.03) G.

**D18.** Each dwelling unit requires one parking space. Between garages and driveways, each home will have at least two parking spaces.

Other Parking Area Design Standards Subsections 4.155 (.02) and (.03)

**D19.** The applicable standards are met as follows:

Standard		Explanation
Subsection 4.155 (.02) General Standard	ls	
B. All spaces accessible and usable for		Though final design of garages and driveways
parking		is not part of current review they are anticipated
	$\square$	to meet minimum dimensional standards to be
		considered a parking space as well as fully
		accessible. A Condition of Approval requires
		the dimensional standards to be met.
I. Surfaced with asphalt, concrete or	$\square$	Garages and driveways will be surfaced with
other approved material		concrete.
Drainage meeting City standards	$\boxtimes$	Drainage is professionally designed and
		being reviewed to meet City standards.
Subsection 4.155 (.03) General Standard	ls	
A. Access and maneuvering areas		Parking areas will be typical residential
adequate		design adequate to maneuver vehicles and
		serve needs of homes.
A.2. To the greatest extent possible,		Pursuant to Section 4.154, pedestrian
vehicle and pedestrian traffic	$\square$	circulation is vertically separated from vehicle
separated		circulation except at driveways and
		crosswalks.

## **Other General Regulations**

Access, Ingress and Egress Subsection 4.167 (.01)

**D20.** Planned access points are typical of local residential streets. The City will approve final access points for individual driveways at the time of issuance of building permits.

#### **Protection of Natural Features and Other Resources**

General Terrain Preparation Section 4.171 (.02)

D21. The site has been planned and designed to avoid the natural features on the site, including a mature tree grove. The project proposes to fill the existing on-site wetland and is required to submit a copy of the DSL removal-fill permit for filling the wetland with the Public Works Permit. Prior to final completeness of the Public Works Permit, the applicant is required to submit documentation that all conditions of the DSL removal-fill permit have been met. The wetland is not deemed locally significant or found within the Significant Resource Overlay Zone (SROZ). The applicant has included the SROZ Verification Report in Exhibit B1 (Appendix D). Grading, filling, and excavating will be conducted in accordance with the Uniform Building Code. The site will be protected with erosion control measures and the mature trees to be retained will be protected with fencing to avoid damage to vegetation or root zones. The removal of trees is necessary for site development, but replacement trees will be planted per the provisions of this code.

Trees and Wooded Areas Section 4.171 (.04)

**D22.** Existing vegetation will not be disturbed, injured or removed prior to land use and permit approvals. Existing trees have been retained wherever possible; however, trees will need to be removed to provide area for home construction. The existing grove of trees in the northwestern portion of the site and trees in the northeastern corner and along the northeastern property boundary have been prioritized for protection and incorporated into two open space tracts (Tract E and D, respectively). A pedestrian connection through Tract E connecting to Tract D, as well as connections in development to the west and east of the subject site, has been configured to allow for the preservation of these trees. The finished pathway will be built on grade according to the construction plan specified in the Arborist Report, and its location within the grove will be somewhat flexible to allow the project arborist and construction crew to preserve large roots that may be encountered.

Lots 28-31, 33, and 40 encroach into the root protection zone (RPZ) of protected trees. A Condition of Approval will require the lots to be subject to a tree protection easement so that building footprints are outside RPZs. Alternative construction techniques will be used where intrusion into the RPZs cannot be avoided. In addition, a Condition of Approval will

require the preserved trees to be pruned for dead branches before lots are developed. All tree pruning and other protective measures will be supervised and conducted by an ISA Certified Arborist.

Trees identified to be retained will be protected during site preparation and construction according to the City Public Works design specifications as outlined in the Arborist Report and a Condition of Approval.

Earth Movement Hazard Area Subsection 4.171 (.07)

**D23.** The applicant performed geotechnical investigations on all of the subject properties and found no earth movement hazards. A geotechnical report is provided in Exhibit B1.

Historic Resources Subsection 4.171 (.09)

**D24.** Neither the applicant nor the City have identified any historic, cultural, or archaeological items on the sites, nor does any available information on the history of the site compel further investigation.

## **Public Safety and Crime Prevention**

Design for Public Safety, Addressing, Lighting to Discourage Crime Section 4.175

**D25.** The design of the Frog Pond Oaks development deters crime and ensures public safety. The lighting of the streets and pedestrian connections allow for visibility and safety. The orientation of homes toward streets provides "eyes on the street." All dwellings will be addressed per Building and Fire Department requirements to allow identification for emergency response personnel. Dwellings will have exterior porch lighting, which will support the streetlights to provide safety and visibility.

## **Landscaping Standards**

Intent and Required Materials Subsections 4.176 (.02) C. through I.

**D26.** Planting areas along the street and open spaces within the subdivision are generally open and are not required to provide any specific screening, thus the design of the landscaping follows the general landscaping standards. The plantings include a mixture of ground cover, shrubs, trees, and stormwater swale plantings. Conditions of approval will ensure the planting of street trees consistent with the Frog Pond West Master Plan. Ground cover and shrubs cover the non-tree landscape areas.

Types of Plant Material, Variety and Balance, Use of Natives When Practicable Subsection 4.176 (.03)

**D27.** The applicant proposes a professionally designed landscape using a variety of plant material. There are no parking areas proposed and no parking area landscaping is required. The landscape plans included in the applicant's materials (Sheets L2.00-L2.40) illustrate the location and type of landscaping within public rights-of-way and tracts. The design includes a variety of native plants in stormwater facilities and where feasible in the open space areas.

## **Street Improvement Standards**

Conformance with Standards and Plan Subsection 4.177 (.01), Figures 19-27 Frog Pond West Master Plan

**D28.** The proposed streets appear to meet the City's Public Works Standards and Transportation System Plan. Further review of compliance with Public Works Standards and Transportation System Plan will occur with review and issuance of the Public Works construction permit.

Street Design Standards-Future Connections and Adjoining Properties Subsection 4.177 (.02) A.

D29. The street network has been designed per the Frog Pond West Master Plan Street Demonstration Plan. Future connections to adjacent sites are anticipated to the east and west, and the proposed design provides for continuation of streets with Frog Pond Ridge to the south. SW Willow Creek Drive, SW Marigold Terrace and SW Larkspur Terrace are extended north, and Public Street E provides a north-south connection north of SW Trillium Street consistent with the Frog Pond West Master Plan. SW Windflower Street (Public Street C) and SW Trillium Street (Public Street D) are the east-west continuation of streets proposed in the Frog Pond Vista and Frog Pond Crossing subdivisions to the west and east, respectively. The north-south pedestrian connection in Tract C, shared with the development to the east, provides additional connectivity. These connections are generally consistent with the pedestrian connections shown in these locations on the Street Demonstration Plan.

City Engineer Determination of Street Design and Width Subsection 4.177 (.02) B.

**D30.** The City Engineering Division has preliminarily found the street designs and widths to be consistent with the cross sections shown in the Frog Pond West Master Plan with the modifications as noted in Finding D29, above. The Engineering Division will check final conformance with the cross sections shown in the Frog Pond West Master Plan during review of the Public Works permit.

Right-of-Way Dedication Subsection 4.177 (.02) C. 1.

**D31.** The tentative subdivision plat shows right-of-way dedication. See Request F.

Waiver of Remonstrance Required Subsection 4.177 (.02) C. 2.

D32. This Subsection requires that a waiver of remonstrance against formation of a local improvement district (LID) be recorded in the County Recorder's Office as well as the City's Lien Docket as a part of recordation of a final plat. This requirement is contained in the Development and Annexation Agreement and notes that in light of the developer's obligation to pay an Infrastructure Supplemental Fee and Boeckman Bridge Fee, release of the LID Waiver for a specific parcel within the Frog Pond Oaks development may occur upon official recording of the release of the waiver only after payment of these fees, and will require the developer to pay all costs and fees associated with the City's release of the waiver. Condition of Approval PDD 9 outlines the process to be followed with respect to the required LID Waiver and its release for a specific parcel.

Dead-end Streets Limitations Subsection 4.177 (.02) D.

D33. The street network has been designed per the Frog Pond West Master Plan Street Demonstration Plan. No permanent dead end streets are proposed by the applicant. The applicant proposes SW Marigold Terrace, SW Windflower Street, and SW Yarrow Lane that will connect to SW Frog Pond Lane. The applicant proposes three temporary dead-end streets as the eastern extent of SW Windflower Street (Public Street C), the eastern extent of SW Trillium Street (Public Street D), and the northern extent of Public Street D (at future SW Kahle Road), pending extension of these streets with future development. The number of homes accessed by these streets is less than the maximum allowed for a dead end street. Notification of extension will be posted on the end of this street as required by Condition of Approval PDF 3.

Corner Vision Clearance Subsection 4.177 (.02) E.

**D34.** Street locations and subdivision design allow the meeting of vision clearance standards.

Vertical Clearance Subsection 4.177 (.02) F.

**D35.** Nothing in the proposed subdivision design would prevent the meeting of vertical clearance standards.

Interim Improvement Standards Subsection 4.177 (.02) G.

**D36.** The City Engineer has or will review all interim improvements to meet applicable City standards.

Sidewalks Requirements Subsection 4.177 (.03)

D37. The applicant proposes sidewalks along all public street frontages abutting proposed lots.

Bicycle Facility Requirements Subsection 4.177 (.04)

**D38.** The proposed street cross-sections as shown on Sheet P2.10 comply with the master plan cross-sections and are not required to include buffered bike lanes.

Pathways in Addition to, or in Lieu of, a Public Street Subsection 4.177 (.05)

D39. Pedestrian and bicycle accessways are proposed through Tract E. This pathway will provide two connections from the site to future SW Khale Road and the future Boeckman Creek Trail, which is planned for later development to track east toward the BPA Easement Trail and South Neighborhood Trail to the east of the Frog Pond Oaks subdivision. The Tract E pathway will provide two connections to the proposed future street and trail, and provide a connection to proposed Public Street E, which will allow pedestrians to connect to the future pedestrian path east of the subject site. The pathway connection will be east of Tracts C and D in the Frog Pond Crossing subdivision proposed east of Lots 13 and 27, and 28-33.

The applicant acknowledges in their code response narrative/findings that the pedestrian pathway will need to be extended from Public Street E, across Tract D to connect with the property to the east and will accept the requirement as a Condition of Approval. The exact location of the trail on the development to the east (Frog Pond Crossing) is not yet established. Once the development to the east provides the location of the pathway, the applicant will construct the path from Public Street E, through Tract D, to make the connection.

Conditions of approval have been added to ensure connectivity to the west and east via the east west pedestrian connection in Tracts E and D and Public Street E. See Finding D13 and Condition of Approval PDD 8 for further discussion.

Transit Improvements Requirements Subsection 4.177 (.06)

**D40.** The applicant does not propose any transit improvements within the proposed subdivision. As the Frog Pond area develops, additional transit service may be added. Any transit

Development Review Board Panel 'A' Staff Report April 4, 2022 Frog Pond Oaks 41-Lot Subdivision DB21-0072 through DB21-0079 and SI21-0005 improvements would be addressed at the time the need for additional transit service is identified.

## **Intersection Spacing**

Offset Intersections Not Allowed Subsection 4.177 (.09) A.

**D41.** The applicant does not propose any offset intersections.

Minimum Street Intersection Spacing in Transportation System Plan Table 3-2 Subsection 4.177 (.09) B.

**D42.** Streets within the development are local streets, with the exception of SW Frog Pond Lane, which is a Collector east of SW Willow Creek Drive. Local streets are not subject to minimum spacing standards. Per Table 3-2 of the Transportation System Plan, the minimum access spacing standard along a Collector is 100 ft., and the desired access spacing is 300 ft. The proposed extension of SW Willow Creek Drive, SW Larkspur Terrace, and SW Marigold Terrace north from SW Frog Pond Lane are at the locations of the intersections as established in the Frog Pond Ridge subdivision to the south and exceed the minimum access spacing standard of 100 ft. No individual lot access is proposed to SW Frog Pond Lane, and access to all other lots is proposed from local streets.

# Request E: DB21-0076 Site Design Review of Parks and Open Space

As described in the Findings below, the request meets the applicable criteria or will by Conditions of Approval.

## **Objectives of Site Design Review**

Proper Functioning of the Site, High Quality Visual Environment Meets Objectives Subsections 4.400 (.02) A., 4.400 (.02) C.-J., and Subsection 4.421 (.03)

E1. Project elements subject to Site Design Review include: tracts and their landscaping; landscaping in the public right-of-way; retaining walls; and park or open space furnishings. The proposed development is intended to advance the vision for Frog Pond West by incorporating the natural areas on site, providing attractive streetscapes, and enhancing the existing neighborhood to the south and the future neighborhoods to the west, east, and north. The proposed professionally designed landscaping provides stormwater, air quality, and other site functions while demonstrating consistency with the Frog Pond West Master Plan. The landscaping also adds to the high quality visual environment. By functioning properly and contributing to a high quality visual environment, the proposed design fulfills the objectives of Site Design Review.

Encourage Originality, Flexibility, and Innovation Subsection 4.400 (.02) B. and Subsection 4.421 (.03)

**E2.** The City code affords the applicant's design team flexibility to create an original design appropriate for the site while ensuring consistency with the Frog Pond West Master Plan, particularly for street trees and landscaping in the public right-of-way.

## Jurisdiction and Power of the DRB for Site Design Review

Development Review Board Jurisdiction Section 4.420

**E3.** A Condition of Approval ensures landscaping is carried out in substantial accord with the DRB-approved plans, drawings, sketches, and other documents. The City will issue no building permits prior to approval by the DRB. The applicant has not requested variances from site development requirements.

## **Design Standards**

Preservation of Landscaping Subsection 4.421 (.01) A. and Section 4.171

**E4.** The site layout takes into consideration existing landscaping and preserving it where possible. Mature trees exist on the site, with the drip lines and root zones of the trees located on future residential lots. The applicant has included a portion of a pedestrian connection and open space (Tract C, D and E) and tree protection and preservation easements on Lots 28-31, 33, and 40 that allow for the preservation of these healthy mature trees.

Relation of Proposed Buildings to Environment Subsection 4.421 (.01) B.

**E5.** A play frame, play structure, swings, and benches are proposed in Tract E. A chain link fence is proposed around the stormwater facilities in Tracts A and B. No buildings are proposed with this application. The chain link fence around the stormwater facilities is intended to provide protection for the public. See Sheets L2.00-L2.20 for details.

Surface Water Drainage Subsection 4.421 (.01) D.

**E6.** As demonstrated in the applicant's plans, attention has been given to proper site surface drainage so that removal of surface waters will not adversely affect neighboring properties or the public storm drainage system. The location of LIDA facilities within the planter strips of the public streets, stormwater facilities within tracts, and details of LIDA facility planting are shown in Sheets P4.00 and L2.00-L2.40. Appendix B in Exhibit B1 includes the Preliminary Stormwater Report Plan.

Above Ground Utility Installations Subsection 4.421 (.01) E.

E7. The applicant proposes no above ground utility installations. Existing overhead lines will be undergrounded. Each lot will be served by a sanitary sewer line (see Sheet P4.00). Storm sewage disposal is provided by a storm drain system connecting to each on-site stormwater facility.

Screening and Buffering of Special Features Subsection 4.421 (.01) G.

E8. No exposed storage areas, exposed machinery installations, surface areas, truck loading areas, utility buildings and structures, and similar accessory areas and structures exist or are proposed that require screening.

Applicability of Design Standards Subsection 4.421 (.02)

**E9.** This review applies the design standards to the proposed streetscape and open space areas, which are the portions of the proposed development subject to Site Design Review.

Conditions of Approval Ensuring Proper and Efficient Functioning of Development Subsection 4.421 (.05)

**E10.** Staff recommends no additional conditions of approval to ensure the proper and efficient functioning of the development.

## **Site Design Review Submission Requirements**

Submission Requirements Section 4.440

**E11.** The applicant has provided a sufficiently detailed landscape plan and street tree plan to review the streetscape and open space areas subject to Site Design Review.

## Time Limit on Site Design Review Approvals

Void after 2 Years Section 4.442

**E12.** The applicant has indicated that they will pursue development within two years. The approval will expire after two years if not vested, or an extension is not requested and granted, consistent with City Code.

## Installation of Landscaping

Landscape Installation or Bonding Subsection 4.450 (.01)

E13. A Condition of Approval ensures all landscaping in common tracts shall be installed prior to Final Plat Approval, unless security equal to one hundred and ten percent (110%) of the cost of the landscaping as determined by the Planning Director is filed with the City assuring such installation within six (6) months of occupancy. "Security" is cash, certified check, time certificates of deposit, assignment of a savings account, irrevocable letter of credit, or such other assurance of completion as shall meet with the approval of the City Attorney. In such cases the developer shall also provide written authorization, to the satisfaction of the City Attorney, for the City or its designees to enter the property and complete the landscaping as approved. If installation of the landscaping is not completed within the six-month period, or within an extension of time authorized by the DRB, the security may be used by the City to complete the installation. Upon completion of the installation, any portion of the remaining security deposited with the City shall be returned to the applicant. A Condition of Approval further requires that the applicant, prior to Final Plat Approval, either (1) enter into a Residential Subdivision Development Compliance Agreement with the City that covers installation of street trees and right-of-way landscaping or (2) install all street trees and other right-of-way landscaping.

Approved Landscape Plan Subsection 4.450 (.02)

**E14.** A Condition of Approval ensures the approved landscape plan is binding upon the applicant/owner. It prevents substitution of plant materials, irrigation systems, or other aspects of an approved landscape plan without official action of the Planning Director or DRB, as specified in this Code.

Landscape Maintenance and Watering Subsection 4.450 (.03)

**E15.** A Condition of Approval ensures continual maintenance of the landscape, including necessary watering, weeding, pruning, and replacing, in a substantially similar manner as originally approved by the DRB, unless altered with appropriate City approval.

Modifications of Landscaping Subsection 4.450 (.04)

**E16.** A Condition of Approval provides ongoing assurance by preventing modification or removal without the appropriate City review.

## **Natural Features and Other Resources**

Protection Section 4.171

**E17.** The proposed design of the site provides for protection of natural features and other resources consistent with the proposed Stage II Final Plan for the site as well as the purpose and objectives of Site Design Review. See Findings D21 through D24.

## Landscaping

Landscape Standards Code Compliance Subsection 4.176 (.02) B.

**E18.** The applicant requests no waivers or variances to landscape standards. Thus all landscaping and screening must comply with standards of this section.

Intent and Required Materials Subsections 4.176 (.02) C. through I.

**E19.** The general landscape standard applies throughout different landscape areas of the site and the applicant proposes landscape materials to meet each standard in the different areas. Site Design Review is being reviewed concurrently with the Stage II Final Plan which includes an analysis of the functional application of the landscaping standards. See Finding D28.

Quality and Size of Plant Material Subsection 4.176 (.06)

**E20.** The quality of the plant materials must meet American Association of Nurserymen (AAN) standards as required by this Subsection. Trees as shown on the applicant's plans are specified at 2-inch caliper or greater than 6 feet for evergreen trees. Shrubs are specified 2 gallon or greater in size. Ground cover is specified as greater than 4 inches. Turf or lawn is used for a minimal amount of the proposed public landscape area. Conditions of Approval ensure the requirements of this subsection are met including use of native topsoil, mulch, and non-use of plastic sheeting.

Landscape Installation and Maintenance Subsection 4.176 (.07)

- **E21.** Installation and maintenance standards are or will be met by Conditions of Approval as follows:
  - Plant materials are required to be installed to current industry standards and be properly staked to ensure survival.
  - Plants that die are required to be replaced in kind, within one growing season, unless appropriate substitute species are approved by the City.

• Landscape Note No. 1 on the applicant's Sheet L2.20 provides for irrigation, including during the establishment period.

Landscape Plans Subsection 4.176 (.09)

**E22.** The applicant's submitted landscape plans, Sheets L2.00-L2.40, provide the required information.

Completion of Landscaping Subsection 4.176 (.10)

**E23.** The applicant has not requested to defer installation of plant materials.

## **Public Lighting Plan**

Lighting of Local Streets Local Street, page 78 and Figure 42 of Frog Pond West Master Plan

**E24.** Sheets P4.00 and IL-4 in Exhibit B2 show proposed street lights on local streets. The Frog Pond Master Plan requires PGE Option 'B' LED with Westbrook 35W LED and 18' decorative aluminum pole (20-foot mounting height with 4 foot mast arm). These are dark sky friendly and located with a professionally designed layout to minimize negative effects on future homes, provide for safety, and use a consistent design established by the Frog Pond West Master Plan. The applicant's materials specify the required fixture and a Condition of Approval ensures the standard is met.

## Lighting of Pathways

Pedestrian Connections, Trailheads and Paths, page 80 and Figure 42 of Frog Pond West Master Plan

E25. The Frog Pond West Master Plan requires a Public Lighting Plan and recommended light plan hierarchy to define various travel routes within Frog Pond. Pedestrian connections, trailheads, and paths are required to be uniformly illuminated and shall follow the Public Works Standards for Shared Use Path Lighting. The applicant's plans show lighting along the pedestrian path in Tract E. No lighting is shown along the Pedestrian Connection in Tract C, however, the portion of the connection in Tract C is landscaping only, with the majority provided in the development to the east. Further, because a street light is proposed at the north and south ends of the path at SW Trillium Street and SW Windflower Street, respectively, no additional lights are proposed. The applicant has indicated that a photometric analysis can be provided prior to site permitting to verify compliance with the City's Public Works Standards. Condition of Approval PDE 10 requires the applicant to coordinate with the City to determine if any additional pedestrian scale lighting is warranted along the proposed pathway in Tract E and Pedestrian Connection in Tract C.

### Street Tree Plan

Tree Lists for Primary Streets, Neighborhood Streets, and Pedestrian Connections Pages 81-83 and Figure 43 of Frog Pond West Master Plan

**E26.** The Street Tree Plan provides guidance tied to the street typology for Frog Pond West, with an overall intent to beautify and unify the neighborhood while providing a variety of tree species. The Frog Pond West Master Plan intends to achieve continuity through consistent tree types and consistent spacing along both sides of a street. There are no lots on public streets with trees located within easements or on private lots, and all trees are properly placed within the planter strip within the public right-of-way.

The proposed street tree species comply with the Frog Pond West Master Plan or will with a condition of approval as follows:

Street Name	Street Type	Proposed Species	Compliance Notes
SW Frog Pond Lane	Primary	Tulip Tree	
SW Willow Creek Drive	Primary	Red Oak	
SW Larkspur Terrace	Neighborhood	Skycole Honey Locust	
SW Marigold Terrace	Neighborhood	American Yellowwood	
SW Windflower Street (Street C)	Neighborhood	Chinese Pistache	
SW Trillium Street (Street D)	Neighborhood	Accolade Elm	
Public Street E	Neighborhood	Skycole Honey Locust	
Tract C Pedestrian Connection	Pedestrian Connection	Pyramidal European Hornbeam	

## Gateways, Monuments and Signage

Unifying Frog Pond Name, Gateway Signs, Prohibition on Individual Subdivision Signs Page 92 of the Frog Pond West Master Plan

**E27.** There are no neighborhood gateways planned within the area of Frog Pond Oaks; therefore, no monument signs or other permanent subdivision identification signs are permitted.

Unifying Frog Pond Name, Sign Caps on Street Signs Page 92 of the Frog Pond West Master Plan

**E28.** As required by a Condition of Approval, all street name signs will be installed prior to Final Plat approval and utilize the City-approved sign cap throughout the subdivision, matching

the design used in the previously approved subdivisions. The developers will buy the signs from the City to ensure uniformity throughout the Frog Pond West neighborhood.

# Request F: DB21-0077 Tentative Subdivision Plat

As described in the Findings below, the request meets the applicable criteria or will by Conditions of Approval.

#### **Land Division Authorization**

Plat Review Authority Subsection 4.202 (.01) through (.03)

**F1.** The DRB is reviewing the tentative subdivision plat according to this subsection. The Planning Division will review the final plat under the authority of the Planning Director to ensure compliance with the DRB review of the tentative subdivision plat.

Undersized Lots Prohibited Subsection 4.202 (.04) B.

**F2.** The proposed lots meet the dimensional standards of the RN zone and the R-7 and R-5 sub-districts. See Finding D8 under Request D.

# **Plat Application Procedure**

Pre-Application Conference Subsection 4.210 (.01)

**F3.** The applicant requested and attended a pre-application conference in accordance with this subsection.

Tentative Plat Preparation Subsection 4.210 (.01) A.

**F4.** Following gathering information from Planning staff, the appropriate professionals from the applicant's design firm, Otak, Inc., prepared the tentative plat.

Tentative Plat Submission Subsection 4.210 (.01) B.

**F5.** The applicant has submitted a tentative plat with all the required information.

Phases to Be Shown Subsection 4.210 (.01) D.

**F6.** The applicant is proposing to construct the development in one phase and does not include a phasing plan along with the application materials.

Remainder Tracts Subsection 4.210 (.01) E.

**F7.** The tentative plat accounts for all land within the plat area as lots, tracts, or right-of-way.

## **Street Requirements for Land Divisions**

Master Plan or Map Conformance Subsection 4.236 (.01)

**F8.** As found in other findings in this report, the land division conforms with the Transportation System Plan, Frog Pond West Master Plan, and other applicable plans.

The 2006 Bicycle and Pedestrian Master Plan identifies an improvement, Community Walkway/Bikeway C10, within the site area. The 2017 Frog Pond West Master Plan incorporates a Bicycle and Pedestrian Framework (Figure 17), which identifies bicycle lanes, or shared auto-bicycle lane with sharrows, and sidewalks along SW Willow Creek Drive and SW Frog Pond Lane adjacent to the project frontage. The development will construct SW Willow Creek Drive and the bicycle/pedestrian facilities associated with it.

The 2018 Parks and Recreation Master Plan identifies a Future School and a Future Outdoor Recreation Location (defined in the Frog Pond West Master Plan as a neighborhood park) south of SW Frog Pond Lane, south of the subject site and east of the future school site north of SW Boeckman Road. The 2017 Frog Pond West Master Plan defines the types of parks and open space anticipated within the Frog Pond West area. Proposed street improvements will provide access to the future neighborhood park location.

# Adjoining Streets Relationship Subsection 4.236 (.02)

**F9.** The proposed plat enables the extension of streets consistent with the Frog Pond West Master Plan.

Streets Standards Conformance Subsection 4.236 (.03)

**F10.** As part of the Stage II Final Plan approval, the streets conform with Section 4.177 and generally conform with block sizes established in the Frog Pond West Master Plan. See Request D.

Topography Subsection 4.236 (.05)

**F11.** The street layout recognizes topographical conditions and no street alignment adjustments from the Frog Pond West Master Plan are necessary.

Reserve Strips

Subsection 4.236 (.06)

**F12.** The City is not requiring any reserve strips for the reasons stated in this subsection.

**Future Street Expansion** 

Subsection 4.236 (.07)

**F13.** Where the Frog Pond West Master Plan shows street extensions, the tentative plat extends the right-of-way to the edge of the plat. A Condition of Approval requires signs stating "street to be extended in the future" or similar language approved by the City Engineer.

Additional Right-of-Way

Subsection 4.236 (.08)

**F14.** The project will dedicate 21.5 ft. of additional right-of-way along SW Frog Pond Lane, 42.7 ft. along SW Willow Creek Drive, 7.0 ft. along SW Marigold Terrace, and 10.0 ft. along the property's northern boundary for future SW Kahle Road.

Street Names

Subsection 4.236 (.09)

F15. SW Frog Pond Lane has been identified by the Frog Pond West Master Plan as a Gateway Collector from SW Willow Creek Drive east to SW Stafford Road. The proposed development continues SW Frog Pond Lane, SW Willow Creek Drive, SW Marigold Terrace, SW Larkspur Terrace, SW Trillium Street, and SW Windflower Street, which were established by previous development applications in the Frog Pond neighborhood to the west, east and south. The applicant has not proposed names for Public Streets C, D, and E; however, Public Street C connects SW Windflower Street and Public Street D connects SW Trillium Street established in developments to the west and east. All proposed street names are subject to approval by the City Engineer who will check them to not be duplicative of existing street names and otherwise conforming to the City's street name system at the time of Final Plat review.

# **General Land Division Requirements-Blocks**

Blocks for Adequate Building Sites in Conformance with Zoning Subsection 4.237 (.01)

**F16.** The proposed blocks substantially conform to Figure 18 of the Frog Pond West Master Plan. The proposed blocks allow for lots meeting the minimum size and other dimensional standards for the relevant sub-districts of the Frog Pond West Master Plan. See Finding D11 under Request D.

## **General Land Division Requirements-Easements**

Utility Line Easements Subsection 4.237 (.02) A.

**F17.** As will be further verified during the Public Works Permit review and Final Plat review, public utilities will be placed within public rights-of-way or within public utility easements (PUE) adjacent to the public streets. Stormwater facility easements are proposed where these facilities are located on private property and are intended to be shared between more than one lot. Franchise utility providers will install their lines within public utility easements established on the plat.

Water Courses Subsection 4.237 (.02) B.

**F18.** No water courses exist on the subject property, therefore this standard is not applicable.

## General Land Division Requirements-Pedestrian and Bicycle Pathways

Mid-block Pathways Requirement Subsection 4.237 (.03)

**F19.** The proposed development includes one proposed pedestrian and bicycle pathway as required by the Frog Pond West Master Plan. The pathway is located in Tract E and meets the cross-section requirements of the Master Plan. In addition, portions of a Pedestrian Connection are provided in Tracts C and D, shared with the development to the east, to complete the cross-section requirements of the Master Plan. Conditions of Approval ensure public access to this path. See Finding D22.

## **General Land Division Requirements-Tree Planting**

Tree Planting Plan Review and Street Tree Easements Subsection 4.237 (.04)

**F20.** The City is reviewing the tree planting plan concurrently with the tentative plat, see Requests D and E.

## **General Land Division Requirements-Lot Size and Shape**

Lot Size and Shape Appropriate Subsection 4.237 (.05)

**F21.** The size, width, shape, and orientation of lots comply with the identified sub-districts in the Frog Pond West Master Plan. See Finding D11 in Request D.

## **General Land Division Requirements-Access**

Minimum Street Frontage Subsection 4.237 (.06)

**F22.** The full width of the front lot line of each lot fronts a public street or private drive, and all lots meet or exceed the minimum lot width at the front lot line.

# **General Land Division Requirements-Other**

Lot Side Lines Subsection 4.237 (.08)

**F23.** All side lot lines run at a 90-degree angle to the front line, except for the western side lot line of Lot 41, which is angled to accommodate extension of the pathway in Tract E to connect with the pathway in the development to the west.

Corner Lots Subsection 4.237 (.13)

**F24.** All corner lots have radii exceeding the 10-foot minimum.

## **Lots of Record**

Lots of Record Section 4.250

**F25.** The applicant provided documentation all subject lots are lots of record.

# Request G: DB21-0078 Type C Tree Removal Plan

As described in the Findings below, the request meets the applicable criteria or will by Conditions of Approval.

## Type C Tree Removal

Review Authority When Site Plan Review Involved Subsection 4.610.00 (.03) B.

**G1.** The requested tree removal is connected to Site Plan Review by the DRB and, thus, is under their authority.

Reasonable Timeframe for Removal Subsection 4.610.00 (.06) B.

**G2.** It is understood that tree removal will be completed by the time the applicant completes construction of all houses and other improvements in the subdivision, which is a reasonable time frame for tree removal.

Security for Permit Compliance Subsection 4.610.00 (.06) C.

**G3.** As allowed by Subsection 1, the City is waiving the bonding requirement as the application is required to comply with WC 4.264 (.01).

# General Standards for Tree Removal, Relocation or Replacement

Preservation and Conservation Subsection 4.610.10 (.01)

**G4.** Proposed land clearing is limited to designated street rights-of-way and areas necessary for construction of homes. Homes will be designed and constructed, as much as possible, to blend into the natural areas on the site.

Per the Arborist's Report, there are 104 trees inventoried on-site as part of the proposed development. Of the 104 trees, 76 trees are proposed to remain including 15 in Tract D (open space) and 61 in Tract E (open space). Twenty-eight (28) trees are proposed for removal, which is necessary due to construction of site improvements, including utilities, streets, and detached residential dwellings. In addition, grading of each lot is needed to accommodate residential development and associated site improvements (driveways and walkways, stormwater management, outdoor yard areas, etc.). Reducing building footprints by increasing height is not a viable alternative as the height limit in the RN zone is 35 ft., or 2.5 stories

Development Alternatives Subsection 4.610.10 (.01) C.

**G5.** The Frog Pond West Master Plan provides clear direction for street connections, residential densities, and preservation of the SROZ. Preservation and conservation of 76 out of 104 trees on site is proposed. The applicant proposes tree protection fencing in order to ensure their preservation during construction and tree protection and preservation easements to ensure their long-term health. Conditions of Approval ensure this criterion is met.

Land Clearing Limited to Right-of-Way and Areas Necessary for Construction Subsection 4.610.10 (.01) D.

**G6.** The proposed clearing is necessary for streets, houses, and related improvements.

Residential Development to Blend into Natural Setting Subsection 4.610.10 (.01) E.

**G7.** New tree plantings, preservation of 76 existing trees, and new native ground cover proposed within Tracts D and E and stormwater facilities allow the development to blend with the natural elements of the property. The project area is otherwise relatively flat land without significant natural features with which to blend.

Compliance with All Applicable Statutes and Ordinances Subsection 4.610.10 (.01) F.

**G8.** As found elsewhere in this report, the City is applying the applicable standards.

Tree Relocation and Replacement, Protection of Preserved Trees Subsection 4.610.10 (.01) G.

**G9.** Reviews of tree removal, replacements, and protection is in accordance with the relevant sections of the Code.

Tree Removal Limitations Subsection 4.610.10 (.01) H.

**G10.** The proposed tree removal is due to health or necessary for construction.

# Additional Standards for Type C Permits

Tree Survey and Tree Maintenance and Protection Plan to be Submitted Subsection 4.610.10 (.01) I. 1.-2.

**G11.** The applicant submitted the required Tree Survey, and Tree Maintenance and Protection Plan (see Exhibit B2 and Sheet L1.00-L1.10).

Utilities Locations to Avoid Adverse Environmental Consequences Subsection 4.610.10 (.01) I. 3.

**G12.** The Utility Plan (Sheet P4.00) shows a design to minimize impact on the environment to the extent feasible given existing conditions, particularly the natural drainage area. The City will further review utility placement in relation to the drainage area and preserved trees during review of construction drawings and utility easement placement on the final plat.

## Type C Tree Plan Review

Tree Removal Related to Site Development at Type C Permit Subsection 4.610.40 (.01)

**G13.** Review of the proposed Type C Tree Plan is concurrent with other site development applications.

Standards and Criteria of Chapter 4 Applicable Subsection 4.610.40 (.01)

**G14.** As found elsewhere in this report, the City's review applies applicable standards.

Application of Tree Removal Standards Can't Result in Loss of Development Density Subsection 4.610.40 (.01)

**G15.** The proposed subdivision allows residential lot counts consistent with the Frog Pond West Master Plan.

Development Review Board Panel 'A' Staff Report April 4, 2022

Exhibit A1

Development Landscape Plan and Type C Tree Plan to be Submitted Together Subsection 4.610.40 (.01)

**G16.** The applicant submitted the Type C Tree Plan concurrently with the landscape plan for the proposed development.

Type C Tree Plan Review with Stage II Final Plan Subsection 4.610.40 (.01)

**G17.** Review of the proposed Type C Tree Plan is concurrent with the Stage II Final Plan. See Request D.

Required Mitigation May Be Used to Meet Landscaping Requirements Subsection 4.610.40 (.01)

**G18.** The applicant proposes counting the proposed street trees and other landscaping trees as mitigation for removal.

No Tree Removal Before Decision Final Subsection 4.610.40 (.01)

**G19.** Review of the proposed Type C Tree Plan is concurrent with other necessary land use approvals. The City will not issue any tree removal permit prior to final approval of concurrent land use requests and annexation into the City. While the land is currently under jurisdiction of Clackamas County, a Condition of Approval binds the applicant to no tree removal on the properties, except for hazardous situations unrelated to development, prior to issuance of the post-annexation tree removal permit by the City.

Tree Maintenance and Protection Plan Submission Requirements Section 4.610.40 (.02)

**G20.** The applicant submitted the necessary copies of a Tree Maintenance and Protection Plan.

## Tree Relocation, Mitigation, or Replacement

Tree Replacement Required Subsection 4.620.00 (.01)

**G21.** Consistent with the tree replacement requirements for Type C Tree Removal Permits established by this subsection, the applicant proposes to plant mitigation trees consistent with Subsection 4.620.00 (.06).

Replacement Requirement: 1 for 1, 2-inch Caliper Subsection 4.620.00 (.02)

**G22.** The applicant proposes mitigating removed trees on a basis well in excess of one tree for each tree removed, proposing 109 new trees in the form of 87 street trees, 15 trees within the open space (Tracts D and E), and 7 trees within the pedestrian connection (Tract C). In

Development Review Board Panel 'A' Staff Report April 4, 2022

Exhibit A1

addition, 13 trees are proposed to be planted adjacent to the stormwater facility in Tract B, for a total of 122 trees. The proposed mitigation (Sheets L2.00-L2.40) is in excess of the 1:1 mitigation requirement for tree removal.

Replacement Plan and Tree Stock Requirements Subsections 4.620.00 (.03) and (.04)

**G23.** Review of the Tree Replacement and Mitigation Plan is prior to planting and in accordance with the Tree Ordinance, as established by other findings in this request. The applicant's landscape plans show tree stock meeting the tree stock requirements.

Replacement Trees, City Tree Fund Subsection 4.620.00 (.05)

**G24.** As shown on the Street Tree Planting Plan (Sheet L2.00), some of these replacement trees consist of street trees. Trees will likely be planted on the individual dwelling lots at the time of site development but are not proposed to be included in the replacement tree plans. The applicant does not propose to pay into the City Tree Fund.

#### **Protection of Preserved Trees**

Tree Protection During Construction Section 4.620.10

**G25.** A Condition of Approval ensures tree protection measures including fencing are in place consistent with Public Works Standards Detail Drawing RD-1240.

The northwest portion of the property, in Tract E, includes a grove of mature native trees. Site design elements as proposed preserve these trees as a group and maintain the character of this native grove. As stated in the Arborist Report for the project (Appendix E of Exhibit B1), the project arborist and landscape architect will determine the location of the trail/pathway in the grove by walking the optimal route through trees and mapping this route in real time using GPS technology. The finished sidewalk location within the grove will be somewhat flexible to allow the project arborist and construction crew to preserve large roots that may be encountered. The trail/pathway will be built on-grade according to the construction plan outlined in the Arborist Report. The project arborist must be onsite during grading for the sidewalk, however, the grade work of setting forms, installing gravel and pouring concrete will not require arborist oversight. At no time may large trucks or steel-tracked equipment enter the grove. Rock and gravel must be piped or ferried in using the smaller sized equipment described above. The construction plan avoids unnecessary soil compaction within the RPZs of protected trees. A Condition of Approval ensures the construction plan will be followed protect the preserved trees during development.

## Request H: DB21-0079 Waiver

As described in the Findings below, the request meets the applicable criteria or will by Conditions of Approval.

## Waiver: Small Lot Sub-district Open Space Location

Waiver of Typical Development Standards Subsection 4.118 (.03) A. and Subsection 4.127(.09) B.2.

H1. The applicant requests a waiver to locate the open space required in the R-5 small lot sub-district within the R-7 medium lot-sub-district. This standard is not typically permitted to be waived by the Development Review Board, however as the proposed development is within the Residential Neighborhood zone, the DRB may waive or reduce open space requirements when considering substantial evidence regarding the following factors: the walking distance to usable open space adjacent to the subject property or within 500 feet of it; the amount and type of open space available and adjacent or within 500 feet of the subject property, including facilities which support creative play.

Purpose and Objectives of Planned Development Regulations Subsection 4.140 (.01) B.

H2. The proposed development includes properties within the R-7 medium lot sub-district, which is exempt from open space requirements, and 2.76 ac. in the R-5 small lot subdistrict. The applicant proposes 80,230 sq. ft. of open space, well in excess of the requirement of 12,025 sq. ft. Due to the proposed location of stormwater facilities, which serve both Sub-districts 10 and 11 within the site, as well as street alignments and extensions required by the Frog Pond West Master Plan, adequate space is not available to meet the minimum open space standards of the R-5 Sub-district 10, while maximizing available housing density for the sub-district. While the applicant greatly exceeds the required minimum open space and minimum usable open space requirements, the open space (Tracts D and E) is located outside the R-5 sub-district. The applicant has requested a waiver to locate the open space outside of the R-5 sub-district boundaries in the R-7 subdistrict portion of the site, which is approximately 365 feet north of the 12 lots located in the R-5 small lot sub-district. Active open space also is available in the Frog Pond Ridge subdivision to the south, within approximately 400 feet of the sub-district. The proposal by the applicant provides a higher quality uninterrupted open space area that will serve future residents well. The waiver would meet the purpose of this subsection by providing flexibility and allowing a site design that is able to respond to site characteristics.

## Request I: SI21-0005 Abbreviated SROZ Map Verification

As described in the Findings below, the request meets the applicable criteria or will by Conditions of Approval.

## **SROZ Map Verification**

Requirements and Process Section 4.139.05

I1. Consistent with the requirements of this section, a verification of the SROZ boundary is required as the applicant requests a land use decision. Because a wetland area was identified in the central part of the site, the applicant conducted a detailed site analysis consistent with the requirements of this section, which the City's Natural Resources Manager reviewed to confirm that the wetland is not deemed locally significant and that there are no portions of the site that should be within the SROZ boundary.

# Section 4.127 Residential Neighborhood (RN) Zone.

(.01) Purpose.

The Residential Neighborhood (RN) zone applies to lands within Residential Neighborhood Comprehensive Plan Map designation. The RN zone is a Planned Development zone, subject to applicable Planned Development regulations, except as superseded by this section or in legislative master plans. The purposes of the RN Zone are to:

- A. Implement the Residential Neighborhood policies and implementation measures of the Comprehensive Plan.
- B. Implement legislative master plans for areas within the Residential Neighborhood Comprehensive Plan Map designation.
- C. Create attractive and connected neighborhoods in Wilsonville.
- D. Regulate and coordinate development to result in cohesive neighborhoods that include: walkable and active streets; a variety of housing appropriate to each neighborhood; connected paths and open spaces; parks and other non-residential uses that are focal points for the community; and, connections to and integration with the larger Wilsonville community.
- E. Encourage and require quality architectural and community design as defined by the Comprehensive Plan and applicable legislative master plans.
- F. Provide transportation choices, including active transportation options.
- G. Preserve and enhance natural resources so that they are an asset to the neighborhoods, and there is visual and physical access to nature.
- (.02) Permitted uses:
- A. Open Space.
- B. Single-Family Dwelling Unit.
- C. Attached Single-Family Dwelling Unit. In the Frog Pond West Neighborhood, a maximum of 2 dwelling units, not including ADU's, may be attached.
- D. Duplex.
- E. Multiple-Family Dwelling Units, except when not permitted in a legislative master plan, subject to the density standards of the zone. Multi-family dwelling units are not permitted within the Frog Pond West Master Plan area.
- F. Cohousing.
- G. Cluster Housing.
- H. Public or private parks, playgrounds, recreational and community buildings and grounds, tennis courts, and similar recreational uses, all of a non-commercial nature, provided that any principal building or public swimming

- pool shall be located not less than forty-five (45) feet from any other lot.
- I. Manufactured homes.
- (.03) Permitted accessory uses to single family dwellings:
  - A. Accessory uses, buildings and structures customarily incidental to any of the principal permitted uses listed above, and located on the same lot.
  - B. Living quarters without kitchen facilities for persons employed on the premises or for guests. Such facilities shall not be rented or otherwise used as a separate dwelling unless approved as an accessory dwelling unit or duplex.
  - C. Accessory Dwelling Units, subject to the standards of Section 4.113 (.10).
  - D. Home occupations.
  - E. A private garage or parking area.
  - F. Keeping of not more than two (2) roomers or boarders by a resident family.
  - G. Temporary buildings for uses incidental to construction work, which buildings shall be removed upon completion or abandonment of the construction work.
  - H. Accessory buildings and uses shall conform to front and side yard setback requirements. If the accessory buildings and uses do not exceed 120 square feet or ten (10) feet in height, and they are detached and located behind the rear-most line of the main buildings, the side and rear yard setbacks may be reduced to three (3) feet.
  - I. Livestock and farm animals, subject to the provisions of Section 4.162.
- (.04) Uses permitted subject to Conditional Use Permit requirements:
  - A. Public and semi-public buildings and/or structures essential to the physical and economic welfare of an area, such as fire stations, sub-stations and pump stations.
  - B. Commercial Recreation, including public or private clubs, lodges or meeting halls, golf courses, driving ranges, tennis clubs, community centers and similar commercial recreational uses. Commercial Recreation will be permitted upon a finding that it is compatible with the surrounding residential uses and promotes the creation of an attractive, healthful, efficient and stable environment for living, shopping or working. All such uses except golf courses and tennis courts shall conform to the requirements of Section 4.124(.04)(D) (Neighborhood Commercial Centers).
  - C. Churches; public, private and parochial schools; public libraries and public museums.
  - D. Neighborhood Commercial Centers limited to the provisions of goods and services primarily for the convenience of and supported by local residents.

Neighborhood Commercial Centers are only permitted where designated on an approved legislative master plan.

- (.05) Residential Neighborhood Zone Sub-districts:
  - A. RN Zone sub-districts may be established to provide area-specific regulations that implement legislative master plans.
    - For the Frog Pond West Neighborhood, the sub-districts are listed in Table 1 of this code and mapped on Figure 6 of the Frog Pond West Master Plan. The Frog Pond West Master Plan Sub-District Map serves as the official sub-district map for the Frog Pond West Neighborhood.
- (.06) Minimum and Maximum Residential Units:
  - A. The minimum and maximum number of residential units approved shall be consistent with this code and applicable provisions of an approved legislative master plan.
    - 1. For the Frog Pond West Neighborhood, Table 1 in this code and Frog Pond West Master Plan Table 1 establish the minimum and maximum number of residential units for the sub-districts.
    - 2. For parcels or areas that are a portion of a sub-district, the minimum and maximum number of residential units are established by determining the proportional gross acreage and applying that proportion to the minimums and maximums listed in Table 1. The maximum density on a parcel may be increased, up to a maximum of 10% of what would otherwise be permitted, based on an adjustment to an SROZ boundary that is consistent with 4.139.06.
  - B. The City may allow a reduction in the minimum density for a sub-district when it is demonstrated that the reduction is necessary due to topography, protection of trees, wetlands and other natural resources, constraints posed by existing development, infrastructure needs, provision of non-residential uses and similar physical conditions.

Table 1. Minimum and Maximum Dwelling Units by Sub-District in the Frog Pond

West Neighborhood

Area Plan Designation	Frog Pond West Sub- district	Minimum Dwelling Units in Sub-district	Maximum Dwelling Units in Sub-district		
R-10 Large	3	26	32		
Lot Single	7	24	30		
Family	8	43	53		
	2	20	25		
R-7 Medium Lot Single Family	4	86	107		
	5	27	33		
	9	10	13		
1 uning	11	46	58		
R-5 Small	1	66	82		
Lot Single	6	74	93		
Family	10	30	38		
Civic	12	0	7ª		
Public Facilities (PF)	13	0	0		

a These metrics apply to infill housing within the Community of Hope Church property, should they choose to develop housing on the site. Housing in the Civic sub-district is subject to the R-7 Medium Lot Single Family regulations.

## (.07) Development Standards Generally

A. Unless otherwise specified by this the regulations in this Residential Development Zone chapter, all development must comply with Section 4.113, Standards Applying to Residential Development in Any Zone.

## (.08) Lot Development Standards:

- A. Lot development shall be consistent with this code and applicable provisions of an approved legislative master plan.
- B. Lot Standards Generally. For the Frog Pond West Neighborhood, Table 2 establishes the lot development standards unless superseded or supplemented by other provisions of the Development Code.
- C. Lot Standards for Small Lot Sub-districts. The purpose of these standards is to ensure that development in the Small Lot Sub-districts includes varied design that avoids homogenous street frontages, creates active pedestrian street frontages and has open space that is integrated into the development pattern.

Standards. Planned developments in the Small Lot Sub-districts shall include one or more of the following elements on each block:

- 1. Alleys.
- 2. Residential main entries grouped around a common green or entry courtyard (e.g. cluster housing).
- 3. Four or more residential main entries facing a pedestrian connection allowed by an applicable legislative master plan.
- 4. Garages recessed at least 4 feet from the front façade or 6 feet from the front of a front porch.

Table 2: Neighborhood Zone Lot Development Standards

Neighborhood Zone Sub- District	Min. Lot Size (sq.ft.)	Min. Lot Depth (ft.)	Max. Lot Coverage (%)	Min. Lot Width <sup>G, H, J</sup> (ft.)	Max. Bldg. Height <sup>F</sup> (ft.)	Front Min. (ft.)	Rear Min. (ft.)	Side Min. (note)	etbacks <sup>H</sup> Garage Min Setback from Alley (ft.)	Garage Min Setback from Street <sup>K</sup> (ft.)
R-10 Large Lot Single Family	8,000 <sup>A</sup>	60'	40% <sup>B</sup>	40	35	20 <sup>C</sup>	20	I	18 <sup>D</sup>	20
R-7 Medium Lot Single Family	6,000 <sup>A</sup>	60'	45% <sup>B</sup>	35	35	15 <sup>C</sup>	15	I	18 <sup>D</sup>	20
R-5 Small Lot Single Family	4,000 <sup>A</sup>	60'	60% <sup>B</sup>	35	35	12 <sup>C</sup>	15	I	18 <sup>D</sup>	20

- Notes: A May be reduced to 80% of minimum lot size where necessary to preserve natural resources (e.g. trees, wetlands) and/or provide active open space. Cluster housing may be reduced to 80% of minimum lot size. Duplexes in the R-5 Sub-District have a 6,000 SF minimum lot size.
  - B On lots where detached accessory buildings are built, maximum lot coverage may be increased by 10%.
  - C Front porches may extend 5 feet into the front setback.
  - D The garage setback from alley shall be minimum of 18 feet to a garage door facing the alley in order to provide a parking apron. Otherwise, the rear or side setback requirements apply.
  - F Vertical encroachments are allowed up to ten additional feet, for up to 10% of the building footprint; vertical encroachments shall not be habitable space.
  - G May be reduced to 24' when the lot fronts a cul-de-sac. No street frontage is required when the lot fronts on an approved, platted private drive or a public pedestrian access in a cluster housing development.
  - H Front Setback is measured as the offset of the front lot line or a vehicular or pedestrian access easement line. On lots with alleys, Rear Setback shall be measured from the rear lot line abutting the alley.
  - I On lots greater than 10,000 SF with frontage 70 ft. or wider, the minimum combined side yard setbacks shall total 20 ft. with a minimum of 10 ft. On other lots, minimum side setback shall be 5 ft. On a corner lot, minimum side setbacks are 10 feet.
  - J For cluster housing with lots arranged on a courtyard, frontage shall be measured at the front door face of the building adjacent to a public right of way or a public pedestrian access easement linking the courtyard with the Public Way.
  - K Duplexes with front-loaded garages are limited to one shared standard-sized driveway/apron.

- D. Lot Standards Specific to the Frog Pond West Neighborhood.
  - 1. Lots adjacent to Boeckman Road and Stafford Road shall meet the following standards:
    - a. Rear or side yards adjacent to Boeckman Road and Stafford Road shall provide a wall and landscaping consistent with the standards in Figure 10 of the Frog Pond West Master Plan.
  - 2. Lots adjacent to the collector-designated portions of Willow Creek Drive and Frog Pond Lane shall not have driveways accessing lots from these streets, unless no practical alternative exists for access. Lots in Large Lot Sub-districts are exempt from this standard.

## (.09) Open Space:

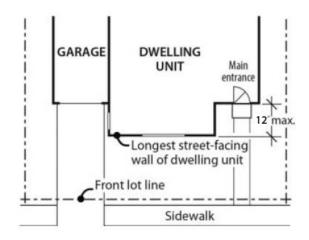
- A. Purpose. The purposes of these standards for the Residential Neighborhood Zone are to:
  - 1. Provide light, air, open space, and useable recreation facilities to occupants of each residential development.
  - 2. Retain and incorporate natural resources and trees as part of developments.
  - 3. Provide access and connections to trails and adjacent open space areas.

For Neighborhood Zones which are subject to adopted legislative master plans, the standards work in combination with, and as a supplement to, the park and open space recommendations of those legislative master plans. These standards supersede the Outdoor Recreational Area requirements in WC Section 4.113 (.01).

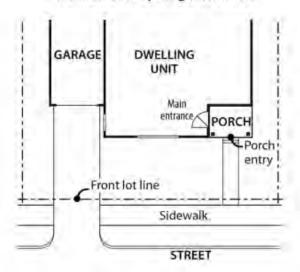
- B. Within the Frog Pond West Neighborhood, the following standards apply:
  - Properties within the R-10 Large Lot Single Family sub-districts and R-7
    Medium Lot Single Family sub-districts are exempt from the requirements
    of this section. If the Development Review Board finds, based upon
    substantial evidence in the record, that there is a need for open space, they
    may waive this exemption and require open space proportional to the
    need.
  - 2. For properties within the R-5 Small Lot Single Family sub-districts, Open Space Area shall be provided in the following manner:
    - a. Ten percent (10%) of the net developable area shall be in open space. Net developable area does not include land for non-residential uses, SROZ-regulated lands, streets and private drives, alleys and pedestrian connections. Open space must include at least 50% usable open space as defined by this Code and other like space that the Development Review Board finds will meet the purpose of this section.
    - b. Natural resource areas such as tree groves and/or wetlands, and

- unfenced low impact development storm water management facilities, may be counted toward the 10% requirement at the discretion of the Development Review Board. Fenced storm water detention facilities do not count toward the open space requirement. Pedestrian connections may also be counted toward the 10% requirement.
- c. The minimum land area for an individual open space is 2,000 square feet, unless the Development Review Board finds, based on substantial evidence in the record, that a smaller minimum area adequately fulfills the purpose of this Open Space standard.
- d. The Development Review Board may reduce or waive the usable open space requirement in accordance with Section 4.118(.03). The Board shall consider substantial evidence regarding the following factors: the walking distance to usable open space adjacent to the subject property or within 500 feet of it; the amount and type of open space available adjacent or within 500 feet of the subject property, including facilities which support creative play.
- e. The Development Review Board may specify the method of assuring the long-term protection and maintenance of open space and/or recreational areas. Where such protection or maintenance are the responsibility of a private party or homeowners' association, the City Attorney shall review any pertinent bylaws, covenants or agreements prior to recordation.
- (.10) Block, access and connectivity standards:
  - A. Purpose. These standards are intended to regulate and guide development to create: a cohesive and connected pattern of streets, pedestrian connections and bicycle routes; safe, direct and convenient routes to schools and other community destinations; and, neighborhoods that support active transportation and Safe Routes to Schools.
  - B. Blocks, access and connectivity shall comply with adopted legislative master plans.
    - 1. Within the Frog Pond West Neighborhood, streets shall be consistent with Figure 18, Street Demonstration Plan, in the Frog Pond West Master Plan. The Street Demonstration Plan is intended to be guiding, not binding. Variations from the Street Demonstration Plan may be approved by the Development Review Board, upon finding that one or more of the following justify the variation: barriers such as existing buildings and topography; designated Significant Resource Overlay Zone areas; tree groves, wetlands or other natural resources; existing or planned parks and other active open space that will serve as pedestrian connections for the public; alignment with property lines and ownerships that result in

- efficient use of land while providing substantially equivalent connectivity for the public; and/or site design that provides substantially equivalent connectivity for the public.
- 2. If a legislative master plan does not provide sufficient guidance for a specific development or situation, the Development Review Board shall use the block and access standards in Section 4.124 (.06) as the applicable standards.
- (.11) <u>Signs</u>. Per the requirements of Sections 4.156.01 through 4.156.11 and applicable provisions from adopted legislative master plans.
- (.12) <u>Parking</u>. Per the requirements of Section 4.155 and applicable provisions from adopted legislative master plans.
- (.13) Corner Vision Clearance. Per the requirements of Section 4.177.
- (.14) Main Entrance Standards
  - A. Purpose. These standards:
    - 1. Support a physical and visual connection between the living area of the residence and the street;
    - 2. Enhance public safety for residents and visitors and provide opportunities for community interaction;
    - 3. Ensure that the pedestrian entrance is visible or clearly identifiable from the street by its orientation or articulation; and
    - 4. Ensure a connection to the public realm for development on lots fronting both private and public streets by making the pedestrian entrance visible or clearly identifiable from the public street.
  - B. Location. At least one main entrance for each structure must:
    - 1. Be within 12 feet of the longest street-facing front wall of the dwelling unit; and
    - 2. Either:
      - a. Face the street
      - b. Be at an angle of up to 45 degrees from the street; or
      - c. Open onto a porch. The porch must:
        - (i) Be at least 6 feet deep
        - (ii) Have at least one entrance facing the street; and
        - (iii) Be covered with a roof or trellis



## Main Entrance Opening onto a Porch



## (.15) Garage Standards

## A. Purpose. These standards:

- 1. Ensure that there is a physical and visual connection between the living area of the residence and the street;
- 2. Ensure that the location and amount of the living area of the residence, as seen from the street, is more prominent than the garage;
- 3. Prevent garages from obscuring the main entrance from the street and ensure that the main entrance for pedestrians, rather than automobiles, is the prominent entrance;
- 4. Provide for a pleasant pedestrian environment by preventing garages and vehicle areas from dominating the views of the neighborhood from the sidewalk; and
- 5. Enhance public safety by preventing garages from blocking views of the

street from inside the residence.

## B. Street-Facing Garage Walls

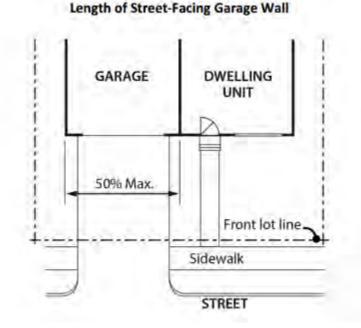
1. Where these regulations apply. Unless exempted, the regulations of this subsection apply to garages accessory to residential units.

## 2. Exemptions:

- a. Garages on flag lots.
- b. Development on lots which slope up or down from the street with an average slope of 20 percent or more.

## 3. Standards.

- a. The length of the garage wall facing the street may be up to 50 percent of the length of the street-facing building façade. For duplexes, this standard applies to the total length of the street-facing façades. For all other lots and structures, the standards apply to the street-facing façade of each unit. For corner lots, this standard applies to only one street side of the lot. For lots less that are less than 50 feet wide at the front lot line, the standard in (b) below applies.
- b. For lots less than 50 wide at the front lot line, the following standards apply:
  - (i) The width of the garage door may be up to 50 percent of the length of the street-facing façade.
  - (ii) The garage door must be recessed at least 4 feet from the front façade or 6 feet from the front of a front porch.
  - (iii) The maximum driveway width is 18 feet.
- c. Where a dwelling abuts a rear or side alley or a shared driveway, the garage shall orient to the alley or shared drive.
- d. Where three or more contiguous garage parking bays are proposed facing the same street, the garage opening closest to a side property line shall be recessed at least two feet behind the adjacent opening(s) to break up the street facing elevation and diminish the appearance of the garage from the street. Side-loaded garages, i.e., where the garage openings are turned away from the street, are exempt from this requirement.
- e. A garage entry that faces a street may be no closer to the street than the longest street facing wall of the dwelling unit. There must be at least 20 feet between the garage door and the sidewalk. This standard does not apply to garage entries that do not face the street.



## (.16) Residential Design Standards

- A. Purpose. These standards:
  - 1. Support consistent quality standards so that each home contributes to the quality and cohesion of the larger neighborhood and community.
  - 2. Support the creation of architecturally varied homes, blocks and neighborhoods, whether a neighborhood develops all at once or one lot at a time, avoiding homogeneous street frontages that detract from the community's appearance.
- B. Applicability. These standards apply to all façades facing streets, pedestrian connections, or elsewhere as required by this Code or the Development Review Board. Exemptions from these standards include: (1) Additions or alterations adding less than 50% to the existing floor area of the structure; and, (2) Additions or alterations not facing a street.
- C. Windows. The standards for minimum percentage of façade surface area in windows are below. These standard apply only to facades facing streets and pedestrian connections.
  - 1. For two-story homes:
    - a. 15% front facades
    - b. 12.5% front facades if a minimum of six (6) design elements are provided per Section 4.127 (0.15) E, Design Menu.
    - c. 10% front facades facing streets if a minimum of seven (7) design elements are provided per Section 4.127 (0.15) E, Design Menu.

- 2. For one-story homes:
  - a. 12.5% front facades
  - b. 10 % front facades if a minimum of six (6) design elements are provided per Section 4.127 (0.15) E, Design Menu.
- 3. For all homes: 5% for street-side facades.
- 4. Windows used to meet this standard must provide views from the building to the street. Glass block does not meet this standard. Windows in garage doors and other doors count toward this standard.
- D. Articulation. Plans for residential buildings shall incorporate design features such as varying rooflines, offsets, balconies, projections (e.g., overhangs, porches, or similar features), recessed or covered entrances, window reveals, or similar elements that break up otherwise long, uninterrupted elevations. Such elements shall occur at a minimum interval of 30 feet on façades facing streets, pedestrian connections, or elsewhere as required by this Code or the Development Review Board. Where a façade governed by this standard is less than 30 feet in length, at least one of the above-cited features shall be provided.
- E. Residential Design Menu. Residential structures shall provide a minimum of five (5) of the design elements listed below for front facades, unless otherwise specified by the code. For side facades facing streets or pedestrian connections, a minimum of three (3) of the design elements must be provided. Where a design features includes more than one element, it is counted as only one of the five required elements.
  - 1. Dormers at least three (3) feet wide.
  - 2. Covered porch entry minimum 48 square foot covered front porch, minimum six (6) feet deep and minimum of a six (6) foot deep cover. A covered front stoop with minimum 24 square foot area, 4 foot depth and hand rails meets this standard.
  - 3. Front porch railing around at least two (2) sides of the porch.
  - 4. Front facing second story balcony projecting from the wall of the building a minimum of four (4) feet and enclosed by a railing or parapet wall.
  - 5. Roof overhang of 16 inches or greater.
  - 6. Columns, pillars or posts at least four (4) inches wide and containing larger base materials.
  - 7. Decorative gables cross or diagonal bracing, shingles, trim, corbels, exposed rafter ends or brackets (does not include a garage gable if garage projects beyond dwelling unit portion of street façade).

- 8. Decorative molding above windows and doors.
- 9. Decorative pilaster or chimneys.
- 10. Shakes, shingles, brick, stone or other similar decorative materials occupying at least 60 square feet of the street façade.
- 11. Bay or bow windows extending a minimum of 12 inches outward from the main wall of a building and forming a bay or alcove in a room within the building.
- 12. Sidelight and/or transom windows associated with the front door or windows in the front door.
- 13. Window grids on all façade windows (excluding any windows in the garage door or front door).
- 14. Maximum nine (9) foot wide garage doors or a garage door designed to resemble two (2) smaller garage doors and/or windows in the garage door (only applicable to street facing garages).
- 15. Decorative base materials such as natural stone, cultured stone or brick extending at least 36 inches above adjacent finished grade occupying a minimum of 10 % of the overall primary street facing façade.
- 16. Entry courtyards which are visible from, and connected directly to, the street. Courtyards shall have a minimum depth of 10 feet and minimum width of 80% of the non-garage/driveway building width to be counted as a design element.
- F. House Plan Variety. No two directly adjacent or opposite dwelling units may possess the same front or street-facing elevation. This standard is met when front or street-facing elevations differ from one another due to different materials, articulation, roof type, inclusion of a porch, fenestration, and/or number of stories. Where façades repeat on the same block face, they must have at least three intervening lots between them that meet the above standard. Small Lot developments over 10 acres shall include duplexes and/or attached 2-unit single family homes comprising 10% of the homes corner locations are preferred.
- A. Prohibited Building Materials. The following construction materials may not be used as an exterior finish:
  - 1. Vinyl siding.
  - 2. Wood fiber hardboard siding.
  - 3. Oriented strand board siding.
  - 4. Corrugated or ribbed metal.
  - 5. Fiberglass panels.

## (.17) Fences

- A. Within Frog Pond West, fences shall comply with standards in 4.113 (.07) except as follows:
  - 1. Columns for the brick wall along Boeckman Road and Stafford Road shall be placed at lot corners where possible.
  - 2. A solid fence taller than 4 feet in height is not permitted within 8 feet of the brick wall along Boeckman Road and Stafford Road, except for fences placed on the side lot line that are perpendicular to the brick wall and end at a column of the brick wall.
  - 3. Height transitions for fences shall occur at fence posts.
- (.18) Homes Adjacent to Schools, Parks and Public Open Spaces
  - A. Purpose. The purpose of these standards is to ensure that development adjacent to schools and parks is designed to enhance those public spaces with quality design that emphasizes active and safe use by people and is not dominated by driveways, fences, garages, and parking.
  - B. Applicability. These standards apply to development that is adjacent to or faces schools and parks. As used here, the term adjacent includes development that is across a street or pedestrian connection from a school or park.
  - C. Development must utilize one or more of the following design elements:
    - 1. Alley loaded garage access.
    - 2. On corner lots, placement of the garage and driveway on the side street that does not face the school, park, or public open space.
    - 3. Recess of the garage a minimum of four feet from the front façade of the home. A second story above the garage, with windows, is encouraged for this option.
  - D. Development must be oriented so that the fronts or sides of homes face adjacent schools or parks. Rear yards and rear fences may generally not face the schools or parks, unless approved through the waiver process of 4.118 upon a finding that there is no practicable alternative due to the size, shape or other physical constraint of the subject property.

[4.127 Residential Neighborhood Zone Section updated by Ord. No. 806, July 2017]



# Memorandum

To: Cindy Luxhoj AICP, Associate Planner, City of Wilsonville

From: Li Alligood, AICP

**Copies:** Dan Grimberg, West Hills Land Development; Project files

Date: January 8, 2022

Subject: Otak Responses for Frog Pond Oaks Subdivision – DB21-0072 through DB21-0079,

SI21-0005 - Land Use Incompleteness Comments per letter dated December 3, 2021

**Project No.:** 020141.000

City of Wilsonville Site Development application forms submitted regarding the property described above list you as the applicant. The City received your applications on November 4, 2021, for Annexation, Zone Map Amendment, Stage I Master Plan, Stage II Final Plan, Site Design Review of Open Space, Tentative Subdivision Plat, Waivers (2), Type C Tree Removal Plan, and SROZ Map Verification for the Frog Pond Oaks subdivision.

#### **COMPLETENESS COMMENTS**

The submitted application is incomplete, based on the applicable provisions of ORS 227.178(2) and Subsection 4.035(.05) Wilsonville Code ("WC"), due to the following missing items 1-10:

1. Annexation petition and certification, legal description, exhibit and certification; zone change legal description and sketch; and proof of ownership to be provided. See Subsections 4.035 (.04), 4.410 (.07), 4.200, and 4.197 WC.

**RESPONSE:** The annexation documents are included as Appendix A.

2. Tabulation of land area devoted to various uses, minimum and average lot size, distance of subject property to any structures on adjacent properties, and location of streets, private drives, and driveways on adjacent properties to be shown on plans. See Subsections 4.035 (.04), 4.140 (.07), and 4.210 (.01) WC.

**RESPONSE:** Tabulations are included in the plan set on Sheets P2.00 and P9.00.

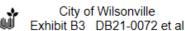
3. Traffic Report prepared consistent with City standards by DKS Associates to be provided. See Subsections 4.140 (.09) and 4.210 (.01) B. 26. WC. (Planning Staff notes that the report was provided by DKS Associates to you on December 2, 2021; however, because it was not in the application materials you submitted on November 4, 2021, it is included as an incomplete item. Please include the report in your next submittal.)

RESPONSE: A Traffic Impact Analysis, prepared by DKS Associates, is included as Appendix C.

4. General location and type/purpose of all existing and anticipated easements to be shown on Preliminary Plat. Among the various easements, include public access easements over tracts and lots with bicycle and pedestrian facilities, as well as any pipeline easements for public utilities in tracts. Show sidewalk easements on north side of SW Frog Pond Lane and east side of SW Willow Creek Drive. Provide 8-foot PUEs on all frontages of Tract A. Show Tree Protection and Preservation Easements to benefit the City of Wilsonville over Tracts D and E in their entirety, and on Lots 28-31, 33, and 40, consistent with the Arborist Report and Tree Protection and Removal Plan. Show BPA easement at NE corner of property and provide documentation of BPA permission for ROW use. See Subsection 4.210 (.01) B. 16. WC.

**RESPONSE:** Additional findings have been added to support deviation from the minimum density target in Subdistrict 10. Additional detail of the proposed LIDA facilities in the proposed streets have been added. The

1:\project\20100\20141\archivecorresp\outgoing\city of wilsonville\2022-01-07 land use submittal x2 - oaks - miller\documents\01 incompleteness response memo.docx



applicant requests that any further requested information be an approvability item rather than an incompleteness item.

5. Insufficient findings to demonstrate compliance with the minimum density target for Subdistrict 10 based on the subject site's percentage, and to substantiate the need for the requested waiver for three lots fewer than the minimum. For example, it is unclear why two large stormwater facilities are proposed in Subdistrict 10, rather than using LIDA facilities dispersed throughout the site, and why lot sizes exceed the minimum widths and depths, resulting in fewer lots being proposed. See Subsection 4.127 (.05) and (.06) WC and Appendix C of the Frog Pond West Master Plan.

**RESPONSE:** Additional findings have been added to support deviation from the minimum density target in Subdistrict 10.

6. Insufficient findings to explain deviation from the Street Demonstration Plan, particularly related to a missing north-south Local Street connection between Streets C and D. This results in a mega-block containing Lots 13-27 in Frog Pond Oaks and an additional 11 lots in the proposed subdivision to the east. See Figure 18 of the Frog Pond West Master Plan and Subsection 4.127 (.10) WC.

**RESPONSE:** Additional findings have been added to the narrative to explain deviations from the Street Demonstration Plan. Sheet P8.00 has been updated, and a new Sheet P9.00 has been added to demonstrate potential future development of adjacent properties, and the extension of proposed streets onto adjacent properties.

7. Insufficient findings to demonstrate compliance with the Public Lighting Plan throughout the site and lack of information on proposed pathway lighting in Tract E consistent with the Frog Pond West Master Plan. See Public Lighting Plan and Figure 42 of the Frog Pond West Master Plan and Subsection 4.034 (.05) WC.

**RESPONSE:** Additional findings have been provided in the responses to 4.210 WC (which is referenced by Subsection 4.034(.05) WC referenced above) to demonstrate compliance with the Public Lighting Plan and Sheets IL-1 to IL-4 have been added to demonstrate street lighting details and lighting detail for Tract E

8. Insufficient findings to demonstrate compliance with surface water drainage requirements, no street-side LIDA water quality facilities shown for Streets C, D, and E, SW Marigold Terrace, and SW Larkspur Terrace, and lack of downstream analysis/evaluation of capacity. See Subsection 4.421 (.01) D.

**RESPONSE:** The preliminary stormwater report included as Appendix B has been updated to include downstream capacity analysis. Street-side LIDA facilities are shown on Sheet P4.00 and detailed on Sheet L2.30.

9. Demonstrate the project will provide connection for future development to the east and west by extending water, sanitary sewer, and stormwater utilities to the extent of the development. Show 4-inch looping water lines through Tract C and westernmost portion of SW Marigold Terrace. Show water line on Street D connecting to water line in future subdivision to the west. Sanitary sewer and stormwater lines are shown on Street C extending to the east outside the boundary of the development. Extend sanitary sewer to eastern boundary of development on Street D. Extend public utilities and sidewalk on Street E to the northern boundary of development. See Subsection 4.210 (.01) B. 25. WC.

**RESPONSE:** Sheet P4.00 has been updated to show all three utilities extended to the property limits on all sides and in all proposed streets. Stormwater extension will have limitations due to grades and existing basins. Sewer extension will have limitations due to grades and existing basins.

10. Insufficient information provided about fencing proposed around the stormwater facility in Tracts A and B, including location on the plans, and design and material details. See Subsection 4.113 (.07) and 4.127(.17).

**RESPONSE:** Detail of a 6-ft. PVC coated chain link fence have been added to the narrative and are shown on Sheet 2.20.

#### **APPROVABILITY COMMENTS**

In addition to the incompleteness items 1-10 listed above, the following questions and comments regarding compliance came to City staff's attention while reviewing the materials for completeness. This list is not intended to be a comprehensive review of potential compliance issues, which will occur upon receipt of a completed application. Please respond and/or incorporate into updated materials as appropriate.

#### PLANNING COMMENTS

A. Mailing labels provided in the submittal are for Frog Pond Estates, not Frog Pond Oaks.

**RESPONSE:** The correct mailing labels have been submitted with this completeness submittal package.

B. Indicate water consumption categories (high, moderate, low, and interim or unique) on the Landscape Plans. See Subsections 4.176 (.09) and 4.440 (.01) WC.

**RESPONSE:** Sheets L2.30 and L2.20 now include consumption categories with the planting schedules.

C. The driveways of Lots 1-9 and 11 exceed the maximum allowed driveway width of 18 feet for lots less than 50 feet wide at the front lot line. See Subsection 4.127 (.15) B. 3. b. (iii) WC.

**RESPONSE:** Sheet P2.00 has been revised to meet the driveway width standards.

D. Clarify why no street trees are provided along the west side of Street E south of Tract E (Lots 34-38), the west side of SW Marigold Terrace (Lot 12 and Tract B), and the west end of the north side of Street D (Lots 40 and 41), and only three street trees are provided on SW Larkspur Terrace (Lots 4-10). In addition, there is a street tree shown in the driveway of the service turnaround at the north end of Street E, and some street trees may be located in or between stormwater facilities on SW Willow Creek Drive and SW Frog Pond Lane. Placement of utilities and utilization of planter strips for stormwater management must be balanced with the provision of street trees consistent with Figure 43 of the Frog Pond West Master Plan and Subsection 4.176 (.06) WC.

**RESPONSE:** Sheet L2.00 has been updated to show street trees on the west side of Street E, the west end of the north side of Street D. Trees will be installed on the west side of SW Marigold Terrace when the street is being constructed (by others) with the development of the property to the east. Only three street trees are proposed on SW Larkspur Terrace (adjacent to Lot 4) because driveways are proposed in all other locations.

E. The paperbark maple (Acer griseum) proposed as the street tree on Street D in not consistent with the accolade elm (Ulmus 'Morton' Accolade™) shown on the plans for proposed developments to the east and west.

**RESPONSE:** See Sheet L2.00; the paperbark maple has been replaced with Ulmus X 'Morton Accolade' TM/Elm.

F. The plans do not show required trees along the west side of the Pedestrian Connection in Tract C to match the trees (pyramidal European hornbeam (Carpinus betulus 'Fastigiata')) proposed along this connection in the development to the east, consistent with the section identified for Pedestrian Connections as illustrated in Figure 25 of the Frog Pond West Master Plan.

**RESPONSE:** Carpinus betulus 'Fastigiata' trees have been added to the west side of Tract C. See Sheet L2.30.

G. The plans show the proposed 10-foot-wide trail/pathway within Tract E terminating at two points on the west property boundary and one point at Street E. There is no indication of how the trail/pathway will connect with facilities in proposed development to the west, including crossing SW Willow Creek Drive, to connect with the Boeckman Creek Trail, or how the trail/pathway will continue through Tract D to connect with facilities in the development to the east. As shown in Figure 34 of the Frog Pond West Master Plan, the Boeckman Creek Trail is expected to continue east to the SW Kahle Road-SW Stafford Road intersection, connecting to the BPA Easement Trail and the South Neighborhood Trail in the Frog Pond East and South neighborhoods. Planning Staff suggests that you coordinate with the developer of the property to the west on continuity of the trail/pathway in both subdivisions.

**RESPONSE:** Sheet P2.00 has been updated to provide more detail about the Tract E trail. The trail connection to the northwest property line is proposed to line up with the future sidewalk of Kahle Road. The Southwest trail feeds into SW Willow Creek Drive right-of-way and connects to the sidewalk along proposed Street D. The trail connects at the northeast corner of Street E and future Kahle Road where it can make a connection to Tract D, and the future Boeckman Creek Trail.

H. Clarify why a 5-foot-wide walkway extends east from the trail/pathway in Tract E through the service turnaround at the north end of Street E.

**RESPONSE:** The 5-ft walkway has been removed. See Sheet P2.00.

I. Provide missing information and clean up inconsistencies between the Arborist Report in Appendix E, L1.00 and L1.10 of plan set, and findings. Provide spread and canopy, both common and botanical name of each tree, and describe heath and condition of each tree in inventory. Show grade changes proposed that may impact trees on the Tree Protection Plan. See Subsection 4.610.40 (.02).

**RESPONSE:** Sheets L1.00 and L1.20 have been updated to clean up inconsistencies, provide spread and canopy, and health and condition of each tree.

#### **BUILDING COMMENTS**

J. Example plans reference an outdated (2017) energy code standard. All building permit plans need to comply with the adopted Oregon Residential Specialty Code. Currently this is the 2021 edition.

**RESPONSE:** The example plans have been revised to remove reference to the ORSC. Compliance with the ORSC will be reviewed at the time of building permit submittal.

K. The geotechnical report is dated July 2018 and references outdated codes from 2012 and 2014. The geotechnical report needs to be updated to reflect current codes and updated seismic design standards. In addition, the Engineer's stamp needs to be current..

**RESPONSE:** The Geotech report has been updated to reflect current code and seismic design standards. See Appendix F.

#### **ENGINEERING COMMENTS**

L. The centerline of Street C is offset by  $\pm 1.59$  feet from the street in the development to the west. Coordinate with this development team to ensure these streets are aligned with no offset.

**RESPONSE:** The design team will coordinate as necessary to avoid a misalignment.

M. The street cross section for SW Marigold Terrace is not provided, and the SW Frog Pond Lane cross section does not show the 8-foot median.

**RESPONSE:** The cross section for SW Marigold Terrace has been added to Sheet P2.10, and the cross section of Frog Pond Lane has been updated to reflect an 8-ft. median.

N. A 2-foot ROW dedication is shown along the north edge of Tract E for future SW Kahle Road. The ROW dedication should be 10 feet in this location to match the proposed dedication in the subdivision to the east.

**RESPONSE:** Plans have been updated to reflect the 10-ft dedication. See Sheet P3.00.

O. Tract C should be 8 feet in width and the dimension shown on the Preliminary Plat.

**RESPONSE:** The preliminary plat shows the dimension of Tract C as 15-ft in width. No revisions to the tract width have been made, as it is unclear where this requirement originates.

P. At its intersection with SW Willow Creek Drive, Street D does not have a perpendicular section extending out of the SW Willow Creek Drive curve section. See Preliminary Plat for anticipated Street D curvature at this intersection. This intersection connection will impact the current lot layout.

**RESPONSE:** No revision made. The intersecting angle is 76 degrees, greater than the minimum required. Providing curvature to make this perpendicular would inhibit the creation of Lot 21 as it is near the minimum lot area required.

With the curve being convex and not concave to the tee intersection, sight distance is similar to a standard intersection, and it opens up visibility to the north of the intersection with the future reversing curve without a hard neck angle. While a perpendicular approach is normally a better geometric fit for most intersections, this is a situation where a skew works with the proposed and future geometry in an equivalent manner.

Q. Curb ramps are needed at the northeast corner of SW Willow Creek Drive and Street D (Lot 41), and at the intersection of SW Marigold Terrace and SW Frog Pond Lane.

**RESPONSE:** The plan was updated to add a single ramp. See Sheet P2.00.

R. Curb ramp locations should be considered at the "T" intersections of SW Larkspur Terrace and Street C, and Streets D and E.

**RESPONSE:** Sheet P2.00 was updated to show additional ramp.

S. No sidewalk is shown on SW Marigold Terrace or on the frontage of Lot 41.

**RESPONSE:** No revision made. Right-of-way dedication only proposed along this frontage as there is only 7 feet of area. Sidewalk will be designed with future development to east so it matches street grades.

T. Move street lights out of stormwater facilities on SW Frog Pond Lane.

**RESPONSE:** No revision made. Street lights shown are where tree mounds are located. This is consistent with approach on other Frog Pond developments (not within swale, but within planter strip buffer between swale cells).



## Memorandum

To: Cindy Luxhoj AICP, Associate Planner, City of Wilsonville

From: Li Alligood, AICP and Keith Buisman, PE

Copies: Dan Grimberg, West Hills Land Development; Project files

Date: February 17, 2022

Subject: Otak Responses for Frog Pond Oaks Subdivision – DB21-0072 through DB21-0079, SI21-0005 – Land Use Incompleteness Comments per letter dated February 4, 2022

**Project No.:** 020141.000

City of Wilsonville Site Development application forms submitted regarding the property described above list you as the applicant. The City received your applications on November 4, 2021, for Annexation, Zone Map Amendment, Stage I Master Plan, Stage II Final Plan, Site Design Review of Open Space, Tentative Subdivision Plat, Waivers (2), Type C Tree Removal Plan, and SROZ Map Verification for the Frog Pond Oaks subdivision. On December 3, 2021, staff conducted a completeness review within the statutorily allowed 30-day review period and found the application to be incomplete. On January 7, 2022, you submitted new materials for this application.

#### **COMPLETENESS COMMENTS**

The submitted application remains incomplete, based on the applicable provisions of ORS 227.178(2) and Subsection 4.035(.05) Wilsonville Code ("WC"), due to the following missing items 1-2:

1. Insufficient design and findings to demonstrate compliance with surface water drainage requirements. Grading from the storm facilities in Tracts A and B are shown to encroach onto the adjacent lots. This is not allowed. Additionally, the side slopes should be 3:1, not 2:1. Consider alternative locations for the facilities to accommodate the full facility, including possibly having a facility on the south side of Street D to capture drainage from Lots 21-41. The inlet and outlet structures to Tract B are too closely spaced. Consider swapping Tract B with Lots 7 and 8 to resolve this issue and remove the parallel storm mains. It is unclear from the plans where Tract B and the LIDA facilities in SW Frog Pond Lane ultimately discharge to as there is no connection shown to the existing storm line in SW Frog Pond Lane. See Subsection 4.421 (.01) D.

**RESPONSE:** The two storm facilities have been shifted such that they have 5 ft. of separation from the top of the facilities to the property lines shared with the rear yards of the adjacent residential lots. Side slopes in the pond are 3:1 per cross sections and grading plans. The 3:1 side slopes are also extended beyond the top of the facilities, generally, for 5 ft. to allow for vegetated buffer. See Sheets P4.00 and P5.00. Keynote 2 on sheet 4.00 demonstrates connection locations to the existing storm line in SW Frog Pond Lane. Sheet L2.20 includes the landscaping within the 5 ft. pond buffer. Due to (future) SW Marigold Terrace's location within the property to the east, Lots 7 and 8 cannot be relocated to the current location of Tract B. Locating the two lots there would leave them with no access to public right-of-way proposed in the Oaks subdivision. Per e-mail from Amy Pepper dated February 17, 2022, this completeness item is resolved with the revisions.

- Land Use Incompleteness Comments per letter dated February 4, 2022

2. Demonstrate the project will provide connection of water for future development to the east and west. Temporary looping of the water lines is required. Show temporary 4" water line through Tract C, located in a water line easement. If Frog Pond Crossing goes forward with construction, this temporary looping will not be necessary. To prevent a long dead end line in Street E, the water line may be required to be looped to the development to the west through Tract E, as determined during construction plan review. See Subsection 4.210 (.01) B. 25. WC.

**RESPONSE:** Sheet P4.00 has been updated to show a looped water line extending from Street D through Tract C, meeting the requirement of this incomplete item. See keynote 9. Per communication from Amy Pepper, this completeness item has been addressed but will need to be resolved for permitting.

#### **PLANNING COMMENTS**

In addition to the incompleteness items 1-2 listed above, the following questions and comments regarding compliance came to City staff's attention while reviewing the materials for completeness. This list is not intended to be a comprehensive review of potential compliance issues, which will occur upon receipt of a completed application. Please respond and/or incorporate into updated materials as appropriate.

A. Provide documentation of BPA permission for ROW use within the easement.

**RESPONSE:** See Appendix K for a copy of correspondence with Jim Clark and Darrin Smith of the BPA. The BPA states that no LUA is required for the proposed development because only groundcover landscaping is proposed within the easement.

B. Indicate water consumption categories for street trees (high, moderate, low, and interim or unique) on the L2.00.

**RESPONSE:** Water consumption categories for street tress have been added to sheet L2.00. Categories can be found under each street tree type listed.

C. Provide a street tree on the east side of SW Larkspur Terrace in front of Lots 8 and 9, since there are no trees shown in the planter strips on this side of the street and only three street trees on the west side of the street..

**RESPONSE:** A street tree has been provided at this location. See Sheet L2.00. However, the applicant notes that a street tree in this location does not meet clearance requirements for utilities or driveways.

D. Regarding the tree inventory and protection plan, provide missing information and clean up inconsistencies among L1.00 and L1.10 of plan set and findings. Provide botanical names for trees in inventory on L1.10.

**RESPONSE:** Inconsistencies have been addressed; botanical names have been added. Tree credits have been revised to show 147 credits are available (rather than 150).

Otak responses to Frog Pond Oaks Subdivision – DB21-0072 through DB21-0079, SI21-0005

Land Use Incompleteness Comments per letter dated February 4, 2022

E. Provide a copy of the proposed service plan referenced in the service provider letter from Republic Services in Appendix I.

**RESPONSE:** A copy of the proposed service plan has been added to the Republic Services Service Provider Letter and submitted with this 2<sup>nd</sup> resubmittal package as Appendix I.

F. Clean up drawing duplications on plans included with TVF&R service provider permit in Appendix J of the digital submittal (Staff notes that the hard copy submittal has been corrected).

**RESPONSE:** The TVF&R SPL plans have been clarified and resubmitted in Appendix J.

G. Provide a Word version of the narrative/findings.

**RESPONSE:** A Word version has been provided.

#### **ENGINEERING COMMENTS**

A. Extend the pedestrian path from Street E across Tract D to the property to the east. Coordinate with the designers of Frog Pond Crossing to determine the exact location of the connection.

**RESPONSE:** The applicant acknowledges this requirement and will accept it as a condition of approval. It is not yet known where the trail on Frog Pond Crossing will connect to the subject property. The applicant will extend the pedestrian path from Street E across Tract D and connect to the adjacent property's trail.

B. The cross-section of SW Marigold Terrace does not match the proposed cross-section of Frog Pond Crossing. Coordinate with the project team for Frog Pond Crossing for appropriate right-of-way improvements on Frog Pond Oaks, including street widening and sidewalk improvements: 8 feet of pavement widening, 6.5-foot planter and 5-foot sidewalk required to be constructed at Frog Pond Oaks.

**RESPONSE:** Frog Pond Crossing is showing less than the standard width of Marigold Terrace (approximately 20 ft.). The updated plans and cross-section show construction of the curb line and planter strip on the west end of Marigold Terrace (including 8 feet of pavement widening). These improvements are dependent on development of the property to the east that includes both right-of-way dedication to allow for the requested facilities to be constructed as well as construction permits for the eastern portion of Marigold Terrace that allows for a tie-in of improvements. A noted has been added to the civil sheets.

C. ADA ramps are required at the intersections of Street C and SW Marigold Terrace, SW Marigold Terrace and SW Frog Pond Lane, and Street E between Tract E and Tract D, and a second ramp is required at the intersection of Street D and SW Willow Creek Drive by Lot 41.

**RESPONSE:** ADA ramps have been added to the intersections. See Sheet P2.00 for plan locations added. Note that the eastern ramps on Marigold Terrace along the western curb line are dependent on dedication of right-of-way by the adjoining property owner. It is also worth noting that the ramp near Lot 41 along Willow Creek Drive is best constructed with the extension of Willow Creek Drive to the north in

order to account for profile grading. This is anticipated to be constructed with development of the property to the west.

D. Provide a copy of the DSL Removal/Fill Permit for the on-site wetland.

**RESPONSE:** The DSL Removal/Fill permit No. RF-63631 is in process. A copy of the permit can be provided once issued by DSL and will be provided prior to construction.

E. Revise the Geotechnical Report. Infiltration testing is required to be to a minimum depth of 5 feet below the proposed storm facility depth.

**RESPONSE:** The Geotechnical Report is being updated to show infiltration testing as required. The report will be provided prior to permitting.

F. Prior to any site work, the applicant will be required to obtain an NPDES 1200C permit from DEQ. The preliminary SWMP does not identify the need for this permit.

**RESPONSE:** The SWMP now includes a brief statement regarding the need for an NPDES 1200C permit. It is typically applied for as part of construction documents after land use entitlements and prior to grading

# Exhibit C1 Public Works Plan Submittal Requirements and Other Engineering Requirements

- 1. All construction or improvements to public works facilities shall be in conformance to the City of Wilsonville Public Works Standards 2017.
- 2. Applicant shall submit insurance requirements to the City of Wilsonville in the following amounts:

Coverage (Aggregate, accept where noted)	Limit		
Commercial General Liability:			
<ul> <li>General Aggregate (per project)</li> </ul>	\$3,000,000		
<ul> <li>General Aggregate (per occurrence)</li> </ul>	\$2,000,000		
<ul><li>Fire Damage (any one fire)</li></ul>	\$50,000		
<ul> <li>Medical Expense (any one person)</li> </ul>	\$10,000		
Business Automobile Liability Insurance:			
<ul><li>Each Occurrence</li></ul>	\$1,000,000		
<ul> <li>Aggregate</li> </ul>	\$2,000,000		
Workers Compensation Insurance	\$500,000		

- 3. No construction of, or connection to, any existing or proposed public utility/improvements will be permitted until all plans are approved by Staff, all fees have been paid, all necessary permits, right-of-way and easements have been obtained and Staff is notified a minimum of 24 hours in advance.
- 4. All public utility/improvement plans submitted for review shall be based upon a 22"x 34" format and shall be prepared in accordance with the City of Wilsonville Public Work's Standards.
- 5. Plans submitted for review shall meet the following general criteria:
  - a. Utility improvements that shall be maintained by the public and are not contained within a public right-of-way shall be provided a maintenance access acceptable to the City. The public utility improvements shall be centered in a minimum 15-ft. wide public easement for single utilities and a minimum 20-ft wide public easement for two parallel utilities and shall be conveyed to the City on its dedication forms.
  - b. Design of any public utility improvements shall be approved at the time of the issuance of a Public Works Permit. Private utility improvements are subject to review and approval by the City Building Department.
  - c. In the plan set for the PW Permit, existing utilities and features, and proposed new private utilities shall be shown in a lighter, grey print. Proposed public improvements shall be shown in bolder, black print.

- d. All elevations on design plans and record drawings shall be based on NAVD 88 Datum.
- e. All proposed on and off-site public/private utility improvements shall comply with the State of Oregon and the City of Wilsonville requirements and any other applicable codes.
- f. Design plans shall identify locations for street lighting, gas service, power lines, telephone poles, cable television, mailboxes and any other public or private utility within the general construction area.
- g. As per City of Wilsonville Ordinance No. 615, all new gas, telephone, cable, fiber-optic and electric improvements etc. shall be installed underground. Existing overhead utilities shall be undergrounded wherever reasonably possible.
- h. Any final site landscaping and signing shall not impede any proposed or existing driveway or interior maneuvering sight distance.
- i. Erosion Control Plan that conforms to City of Wilsonville Ordinance No. 482.
- j. Existing/proposed right-of-way, easements and adjacent driveways shall be identified.
- k. All engineering plans shall be printed to PDF, combined to a single file, stamped and digitally signed by a Professional Engineer registered in the State of Oregon.
- 1. All plans submitted for review shall be in sets of a digitally signed PDF and three printed sets.
- 6. Submit plans in the following general format and order for all public works construction to be maintained by the City:
  - a. Cover sheet
  - b. City of Wilsonville construction note sheet
  - c. General construction note sheet
  - d. Existing conditions plan.
  - e. Erosion control and tree protection plan.
  - f. Site plan. Include property line boundaries, water quality pond boundaries, sidewalk improvements, right-of-way (existing/proposed), easements (existing/proposed), and sidewalk and road connections to adjoining properties.
  - g. Grading plan, with 1-foot contours.
  - h. Composite utility plan; identify storm, sanitary, and water lines; identify storm and sanitary manholes.
  - i. Detailed plans; show plan view and either profile view or provide i.e.'s at all utility crossings; include laterals in profile view or provide table with i.e.'s at crossings; vertical scale 1''=5', horizontal scale 1''=20' or 1''=30'.
  - j. Street plans.
  - k. Storm sewer/drainage plans; number all lines, manholes, catch basins, and cleanouts for easier reference.
  - 1. Stormwater LIDA facilities (Low Impact Development): provide plan and profile views of all LIDA facilities.
  - m. Water and sanitary sewer plans; plan; number all lines, manholes, and cleanouts for easier reference.

- n. Where depth of water mains are designed deeper than the 3-foot minimum (to clear other pipe lines or obstructions), the design engineer shall add the required depth information to the plan sheets.
- o. Detailed plan for storm water detention facility (both plan and profile views), including water quality orifice diameter and manhole rim elevations. Provide detail of inlet structure and energy dissipation device. Provide details of drain inlets, structures, and piping for outfall structure. Note that although storm water detention facilities are typically privately maintained they will be inspected by engineering, and the plans must be part of the Public Works Permit set.
- p. Detailed plan for water quality facility (both plan and profile views). Note that although storm water quality facilities are typically privately maintained they will be inspected by Natural Resources, and the plans must be part of the Public Works Permit set.
- q. Composite franchise utility plan.
- r. City of Wilsonville detail drawings.
- s. Illumination plan.
- t. Striping and signage plan.
- u. Landscape plan.
- 7. Design engineer shall coordinate with the City in numbering the sanitary and stormwater sewer systems to reflect the City's numbering system. Video testing and sanitary manhole testing will refer to City's numbering system.
- 8. The applicant shall install, operate and maintain adequate erosion control measures in conformance with the standards adopted by the City of Wilsonville Ordinance No. 482 during the construction of any public/private utility and building improvements until such time as approved permanent vegetative materials have been installed.
- 9. Applicant shall work with City Engineering before disturbing any soil on the respective site. If 5 or more acres of the site will be disturbed applicant shall obtain a 1200-C permit from the Oregon Department of Environmental Quality. If 1 to less than 5 acres of the site will be disturbed a 1200-CN permit from the City of Wilsonville is required.
- 10. The applicant shall be in conformance with all stormwater and flow control requirements for the proposed development per the Public Works Standards.
- 11. A storm water analysis prepared by a Professional Engineer registered in the State of Oregon shall be submitted for review and approval by the City.
- 12. The applicant shall be in conformance with all water quality requirements for the proposed development per the Public Works Standards. If a mechanical water quality system is used, prior to City acceptance of the project the applicant shall provide a letter from the system manufacturer stating that the system was installed per specifications and is functioning as designed.

- 13. Storm water quality facilities shall have approved landscape planted and/or some other erosion control method installed and approved by the City of Wilsonville prior to streets and/or alleys being paved.
- 14. The applicant shall contact the Oregon Water Resources Department and inform them of any existing wells located on the subject site. Any existing well shall be limited to irrigation purposes only. Proper separation, in conformance with applicable State standards, shall be maintained between irrigation systems, public water systems, and public sanitary systems. Should the project abandon any existing wells, they shall be properly abandoned in conformance with State standards.
- 15. All survey monuments on the subject site, or that may be subject to disturbance within the construction area, or the construction of any off-site improvements shall be adequately referenced and protected prior to commencement of any construction activity. If the survey monuments are disturbed, moved, relocated or destroyed as a result of any construction, the project shall, at its cost, retain the services of a registered professional land surveyor in the State of Oregon to restore the monument to its original condition and file the necessary surveys as required by Oregon State law. A copy of any recorded survey shall be submitted to Staff.
- 16. Streetlights shall be in compliance with City dark sky, LED, and PGE Option C requirements.
- 17. Sidewalks, crosswalks and pedestrian linkages in the public right-of-way shall be in compliance with the requirements of the U.S. Access Board.
- 18. No surcharging of sanitary or storm water manholes is allowed.
- 19. The project shall connect to an existing manhole or install a manhole at each connection point to the public storm system and sanitary sewer system.
- 20. A City approved energy dissipation device shall be installed at all proposed storm system outfalls. Storm outfall facilities shall be designed and constructed in conformance with the Public Works Standards.
- 21. The applicant shall provide a 'stamped' engineering plan and supporting information that shows the proposed street light locations meet the appropriate AASHTO lighting standards for all proposed streets and pedestrian alleyways.
- 22. All required pavement markings, in conformance with the Transportation Systems Plan and the Bike and Pedestrian Master Plan, shall be completed in conjunction with any conditioned street improvements.
- 23. Street and traffic signs shall have a hi-intensity prismatic finish meeting ASTM 4956 Spec Type 4 standards.

- 24. The applicant shall provide adequate sight distance at all project driveways by driveway placement or vegetation control. Specific designs to be submitted and approved by the City Engineer. Coordinate and align proposed driveways with driveways on the opposite side of the proposed project site.
- 25. The applicant shall provide adequate sight distance at all project street intersections, alley intersections and commercial driveways by properly designing intersection alignments, establishing set-backs, driveway placement and/or vegetation control. Coordinate and align proposed streets, alleys and commercial driveways with existing streets, alleys and commercial driveways located on the opposite side of the proposed project site existing roadways. Specific designs shall be approved by a Professional Engineer registered in the State of Oregon. As part of project acceptance by the City the Applicant shall have the sight distance at all project intersections, alley intersections and commercial driveways verified and approved by a Professional Engineer registered in the State of Oregon, with the approval(s) submitted to the City (on City approved forms).
- 26. Access requirements, including sight distance, shall conform to the City's Transportation Systems Plan (TSP) or as approved by the City Engineer. Landscaping plantings shall be low enough to provide adequate sight distance at all street intersections and alley/street intersections.
- 27. Applicant shall design interior streets and alleys to meet specifications of Tualatin Valley Fire & Rescue and Allied Waste Management (United Disposal) for access and use of their vehicles.
- 28. The applicant shall provide the City with a Stormwater Maintenance and Access Easement Agreement (on City approved forms) for City inspection of those portions of the storm system to be privately maintained. Applicant shall provide City with a map exhibit showing the location of all stormwater facilities which will be maintained by the Applicant or designee. Stormwater or rainwater LID facilities may be located within the public right-of-way upon approval of the City Engineer. Applicant shall maintain all LID storm water components and private conventional storm water facilities; maintenance shall transfer to the respective homeowners association when it is formed.
- 29. The applicant shall "loop" proposed waterlines by connecting to the existing City waterlines where applicable.
- 30. Applicant shall provide a minimum 6-foot Public Utility Easement on lot frontages to all public right-of-ways. An 8-foot PUE shall be provided along Collectors. A 10-ft PUE shall be provided along Minor and Major Arterials.
- 31. For any new public easements created with the project the Applicant shall be required to produce the specific survey exhibits establishing the easement and shall provide the City with the appropriate Easement document (on City approved forms).

## 32. Mylar Record Drawings:

At the completion of the installation of any required public improvements, and before a 'punch list' inspection is scheduled, the Engineer shall perform a record survey. Said survey shall be the basis for the preparation of 'record drawings' which will serve as the physical record of those changes made to the plans and/or specifications, originally approved by Staff, that occurred during construction. Using the record survey as a guide, the appropriate changes will be made to the construction plans and/or specifications and a complete revised 'set' shall be submitted. The 'set' shall consist of drawings on 3 mil. Mylar and an electronic copy in AutoCAD, current version, and a digitally signed PDF.