Frog Pond Estates 17-Lot Subdivision Frog Pond West

DRB Panel B Public Hearing
March 28, 2022
Presented by: Cindy Luxhoj AICP, Associate Planner





Location





Background







Noticing

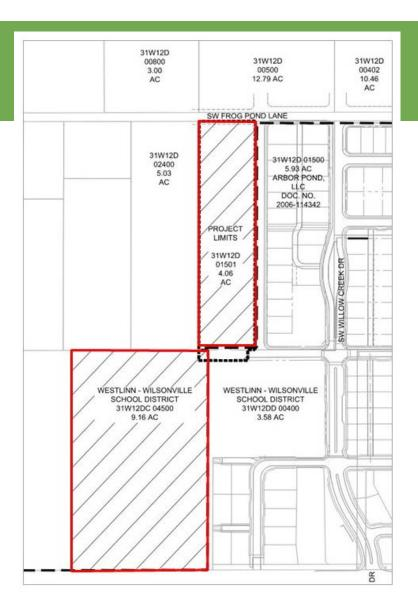




List of Applications

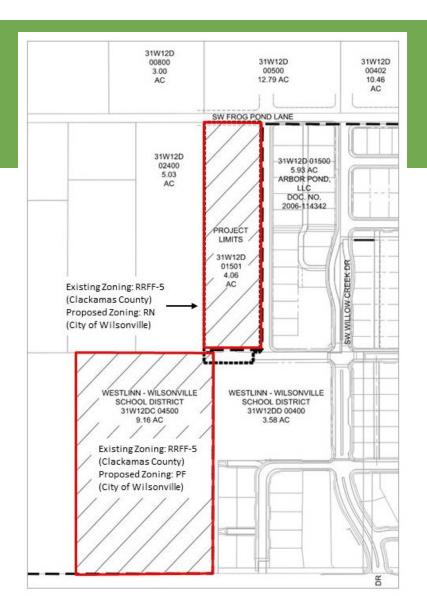
- Recommendation to City Council
 - Annexation (DB21-0065)
 - Zone Map Amendment (DB21-0066)
- Verifying Compliance with Clear & Objective Standards:
 - Stage I Preliminary Plan (DB21-0067)
 - Stage II Final Plan (DB21-0068)
 - Site Design Review of Parks and Open Space (DB21-0069)
 - Tentative Subdivision Plat (DB21-0070)
 - Type C Tree Plan (DB21-0071)

Annexation





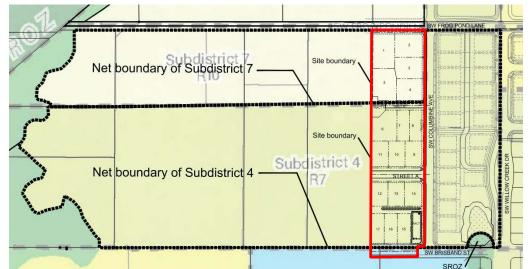
Zone Map Amendment





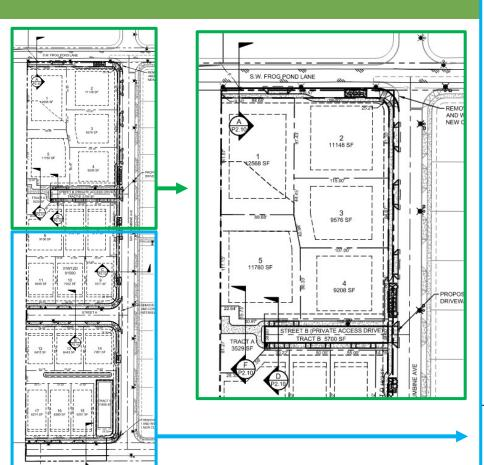
Stage I Preliminary Plan

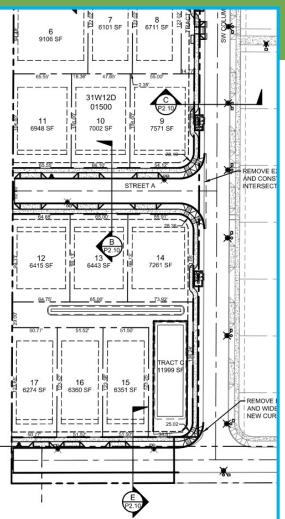
	Sub-district and Land Use Designation	Gross Site Area (ac)	Percent of Sub- district	Established lot range for Sub- district	Lot Range for Site	Proposed Lots	Total lots within Sub-district - Approved and Proposed
	4 – R-7	2.7	10.8%	86-107	9-12	12	21 Approved 12 Proposed 33 Total
	7 – R-10	1.4	13.9%	24-30	3-4	5	0 Approved 5 Proposed 5 Total
٦	Гotal	6			12-16	17	





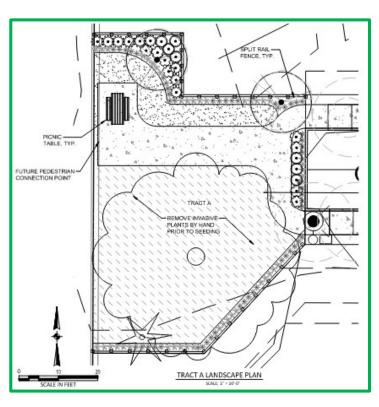
Stage II Final Plan

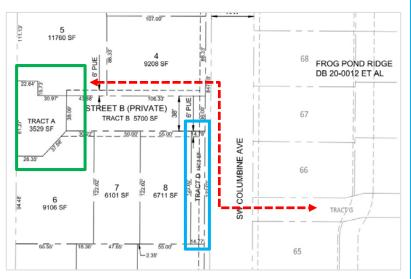


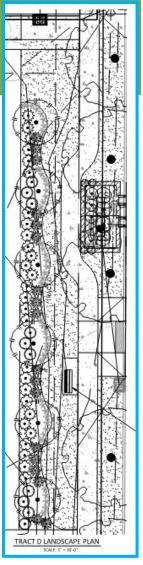




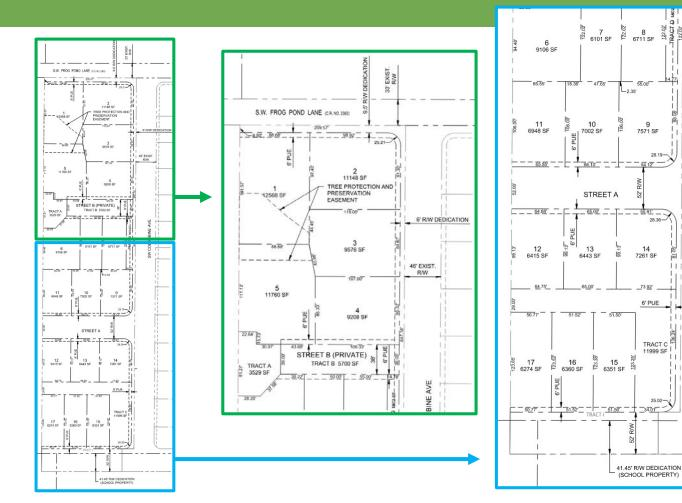
Site Design Review







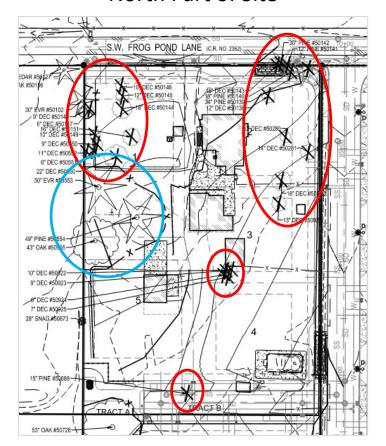
Tentative Subdivision Plat



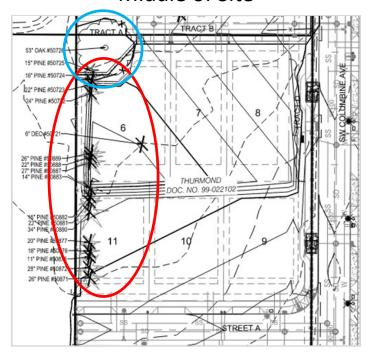
COLUMBIN

Type C Tree Removal Plan

North Part of Site

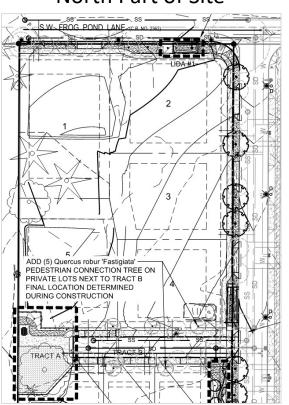


Middle of Site

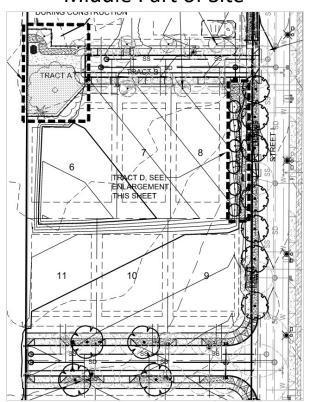


Type C Tree Removal Plan

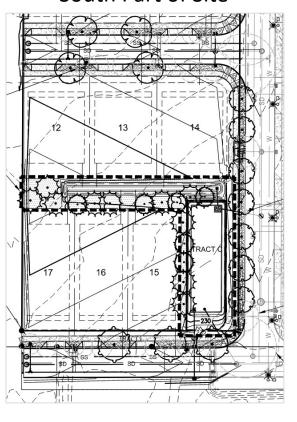
North Part of Site



Middle Part of Site



South Part of Site



Modified Conditions of Approval

PDE 9. **Prior to issuance of any Public Works permits:** The applicant/owner shall install LED street lighting in submit information demonstrating compliance with the Public Works Standards and Frog Pond West Master Plan. The street lighting shall be Westbrook style streetlights. The applicant/owner shall provide a 'stamped' engineering plan and supporting information that shows the proposed street light locations meet the appropriate AASHTO lighting standards for all proposed streets. See Finding E24.

Discussion

