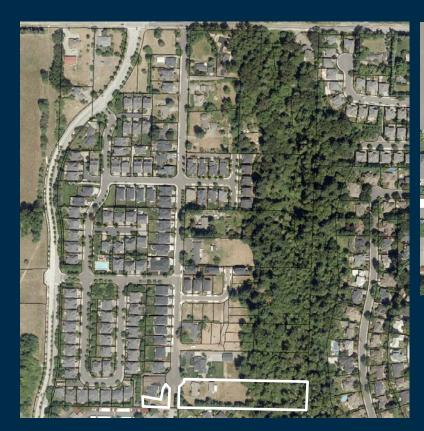


Canyon Creek Phase 3: 8 Residential Lots

DRB Panel A Public Hearing
March 8, 2021, Continued to April 12, 2021
Presented by: Philip Bradford, Associate Planner

Location








Overview of Presentation

- Background
- Summary of Applications
- Discussion Points
- Public Comments
- Conclusions based on available evidence

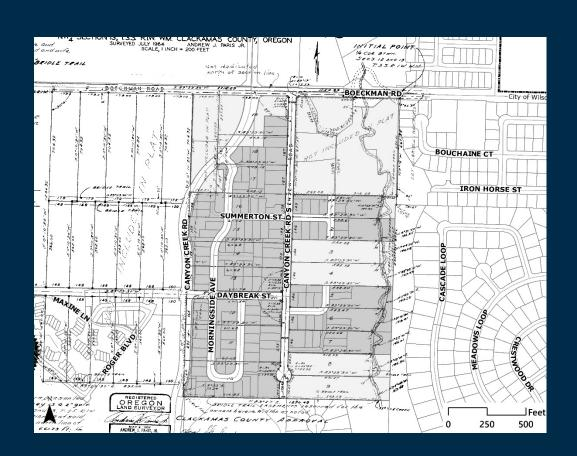


Background





Bridal Trail Ranchetts Comprehensive Plan Changes





List of Applications

- Comprehensive Plan Amendment
- Zone Map Amendment
- Stage I Preliminary Plan
- Stage II Final Plan
- Site Design Review of Parks and Open Space
- Type C Tree Plan
- Tentative Subdivision Plat
- Waiver

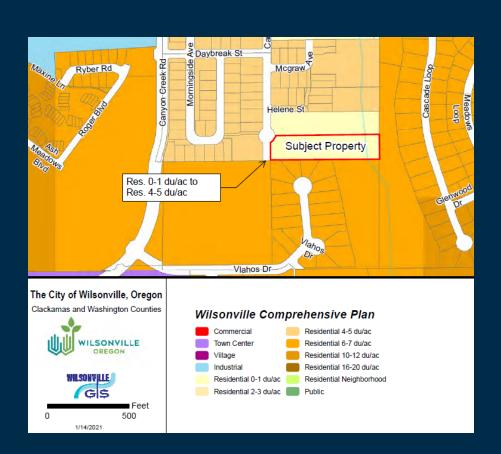


Noticing

- Standard Noticing
 - Posted at City Hall, Wilsonville Library, Printed in Newspaper
 - Notice Mailed
 - On Site Posting
- Comments Received



Comprehensive Plan Map Amendment



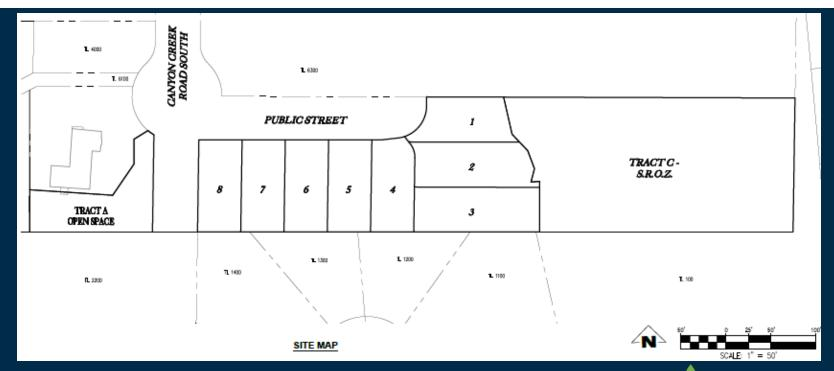


Zone Map Amendment



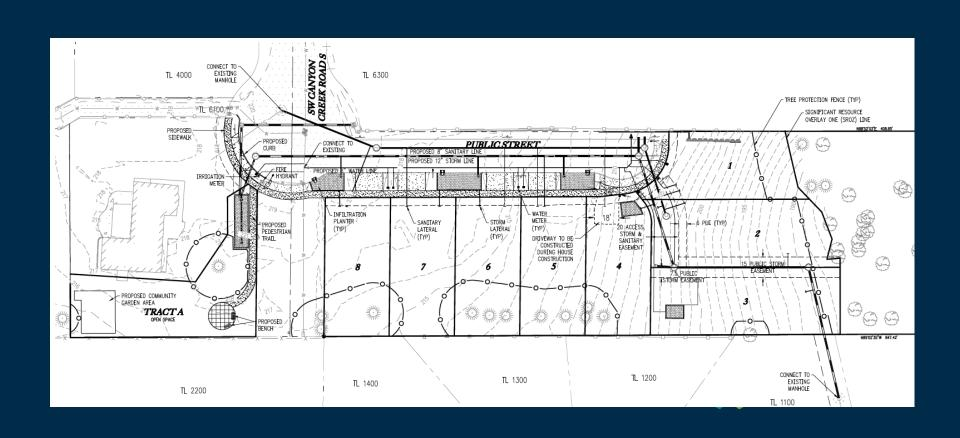


Stage I Preliminary Plan





Stage II Final Plan



Traffic Memo

- DKS Trip Generation Memo vs Transportation Impact Study
- Dwelling Units in Memo greater than current proposal

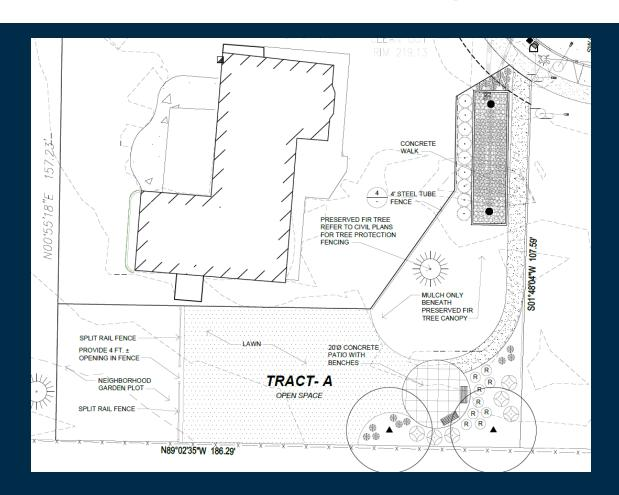
Land Use (ITE Code)	Size	Trip Rate ^b	P.M. Peak Hour Trips		
			In	Out	Total
Proposed					
Single-Family Detached Housing (210)	11 DU ^a	1.1 trips/DU	7	5	12
Existing					
Single-Family Detached Housing (210)	2 DU ^a	1.1 trips/DU	-1	-1	-2
		Net New Total Trips	6	4	10

^aDU = 1 Dwelling Unit



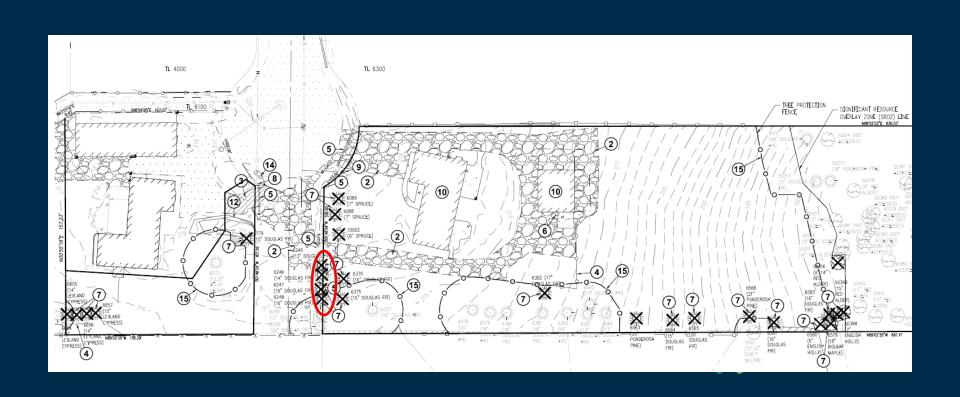
Trip rates shown were back-calculated using the ITE fitted curve equation

Site Design Review

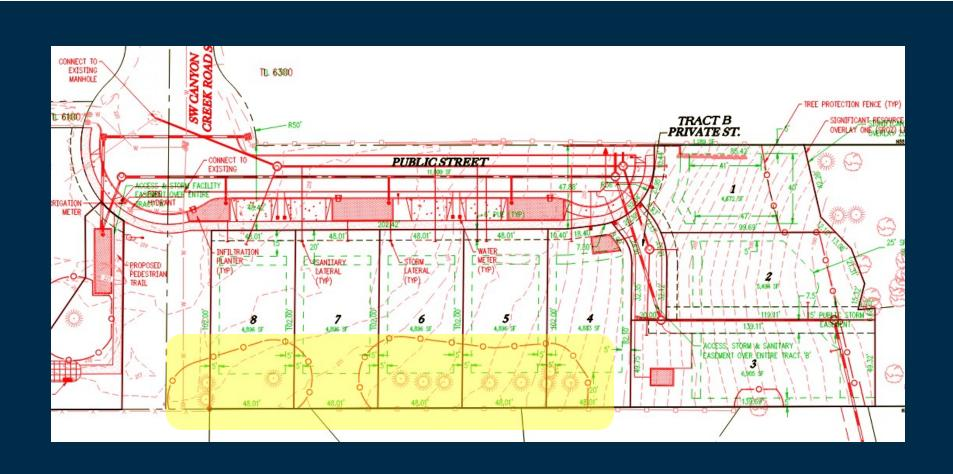




Tree Removal Plan



Buildable Area + Tree Conflicts

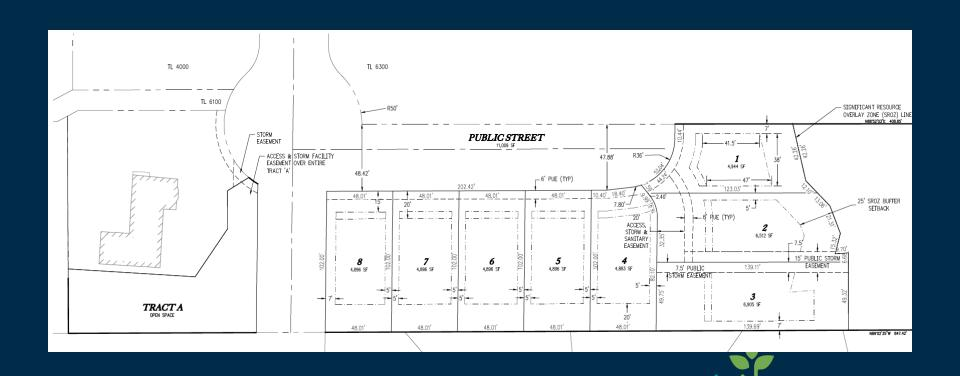


Trees as seen from SW Vlahos Drive



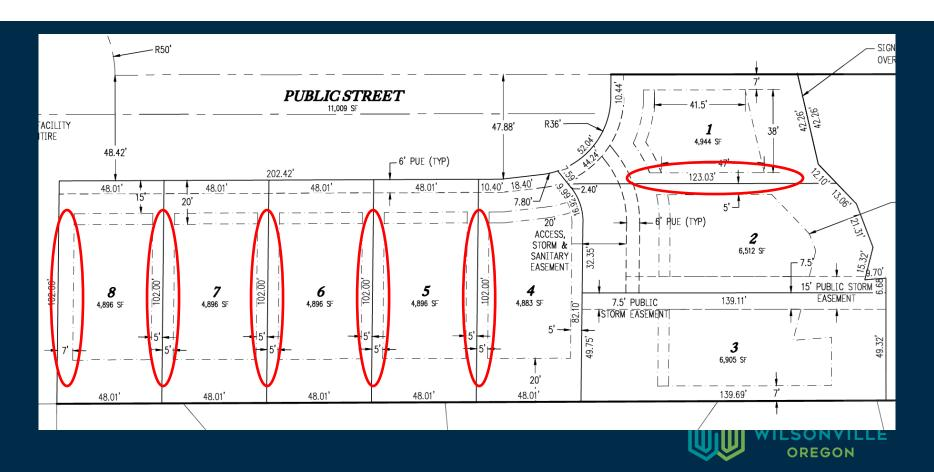


Tentative Subdivision Plat



OREGON

Waiver



Public Comments

- Traffic
- Density
- Privacy
- Reduced property values
- Lot Size
- Parking
- Fire safety
- Tree Removal
- Grading
- Architectural compatibility
- Waiver



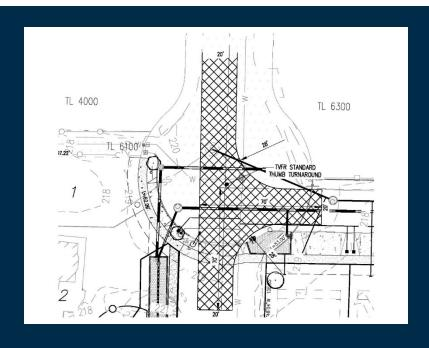
Staff Responses

- Staff responded by adding several conditions of approval to address resident concerns regarding the following:
 - Setbacks
 - Parking
 - Trees
 - Waiver



Applicant Responses

- Revised Waiver Request
- Republic Services
 Approval Letter
- TVF&R Turnaround Exhibit





Conclusions

- Based on available evidence
 - Recommend Approval to City Council:
 - Comprehensive Plan Amendment
 - Zone Map Amendment
 - Approve with Conditions, Contingent on City Council Approval of Above Requests:
 - Stage I Preliminary Plan
 - Stage II Final Plan
 - Site Design Review of Parks and Open Space
 - Type C Tree Plan
 - Tentative Subdivision Plat
 - Waiver



Questions?

