

# Southbound I-5 Boone Bridge Congestion Study

Opening the bottleneck at the Portland region's southern gateway



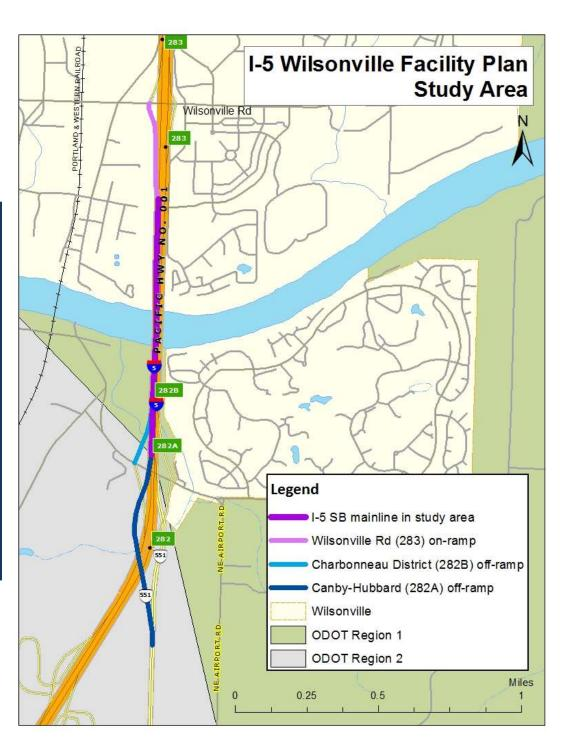
City of Wilsonville Planning Commission Work Session February 14, 2018



#### Facility plan purpose

- Manage safety and congestion on I-5 and its interchanges
- Comply with statewide plans
- Ensure the public understands and supports potential investments
- Define the project ODOT will propose for the 2018 Regional Transportation Plan





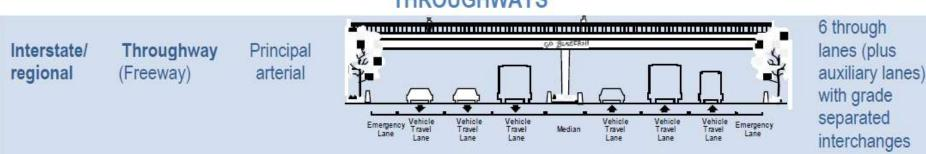
#### Agenda

- Policy context
- Existing conditions
- Future forecasts
- Options and how they perform
- Next steps
- Our questions for you:
  - Should we invest in improving I-5's operations in the project area?
  - Does the solution we've recommended seem like the right one?

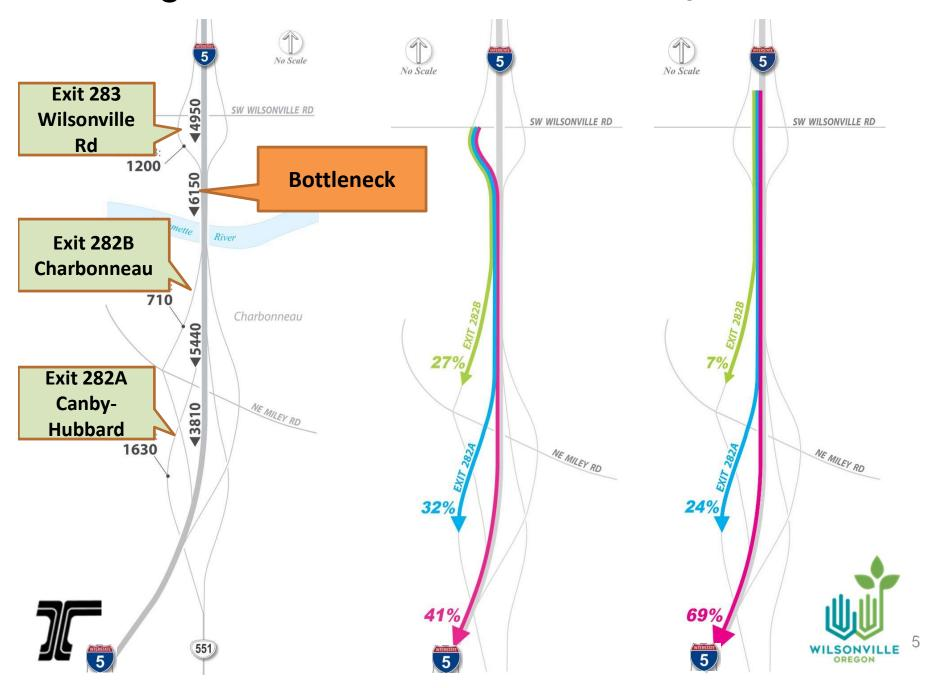
### **Policy context**

# What do federal, state, regional, and local policies direct us to do?

- Manage I-5 to provide safe, efficient, higher speed operations for longer-distance trips
- Design interstate solutions for six through-lanes, plus ramp-toramp lanes and interchanges
- Address peak period congestion
- Improve freight reliability and prioritize freight needs on the freeways



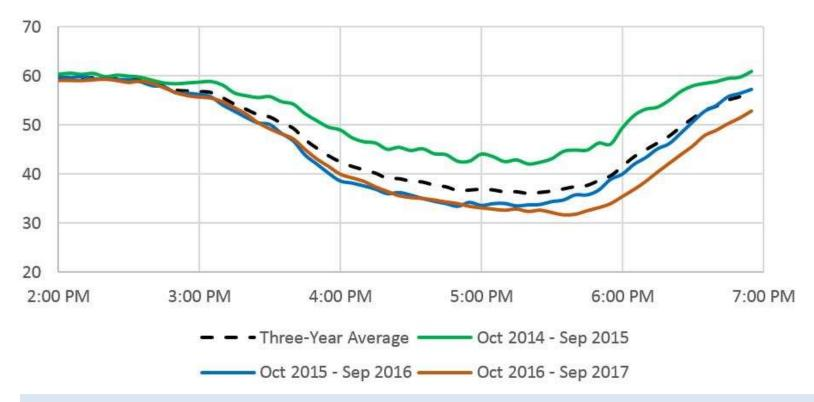
#### THROUGHWAYS



#### Existing conditions: PM peak hour volumes, origins, & destinations

### Average PM speeds have been dropping

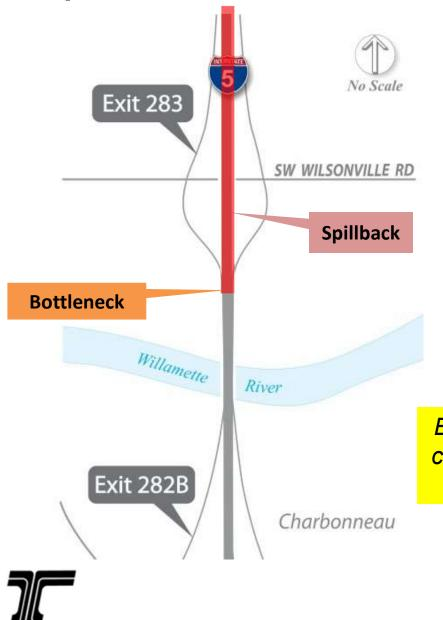
Average Speed (mph)



- 2015 the worst PM average speeds were in the low 40 mph range
- 2017 the worst were in the low 30 mph range
- Today, speeds can start dropping before 3 pm and not fully recover until after 7 pm



#### Impacts of bottlenecks: congestion, poor operations



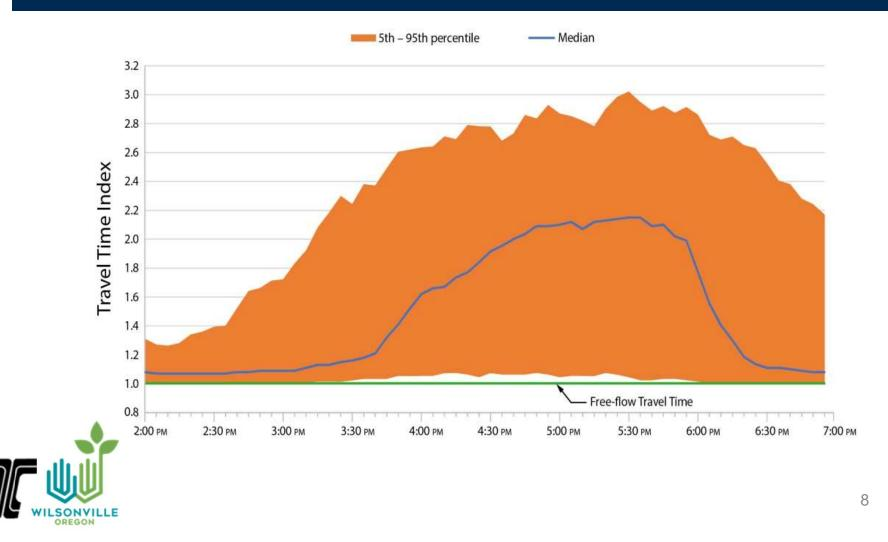
- **Spillback** in the half-mile upstream of Exit 283 bottleneck
- Bottleneck Failing to meet ODOT benchmarks
- <u>Volume-to-capacity</u> ("v/c" ratio = .98 compared to .99 target for max. acceptable congestion
- LOS E through project area

Benchmarks used to measure how congested conditions are and how efficiently vehicles can move through a road or intersection



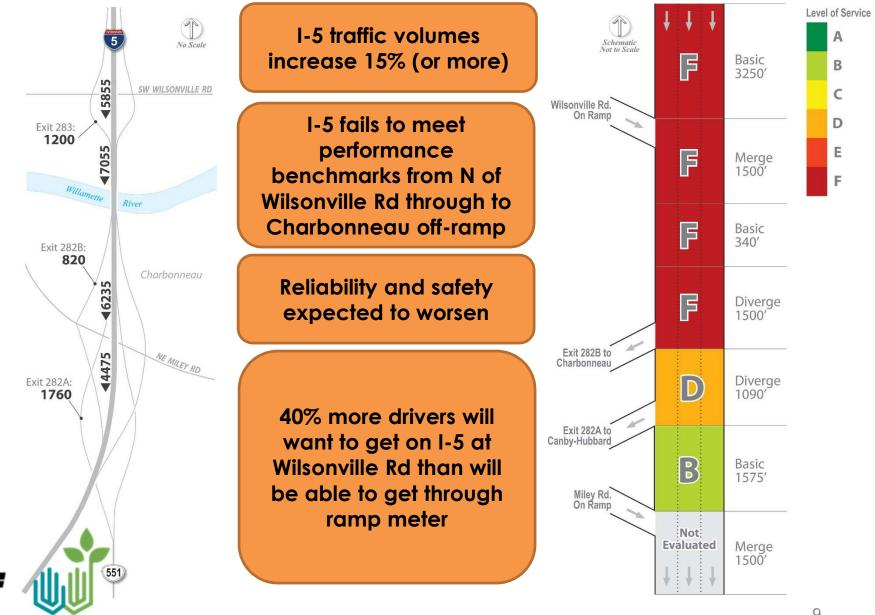
#### Impacts of bottleneck: unreliable travel times

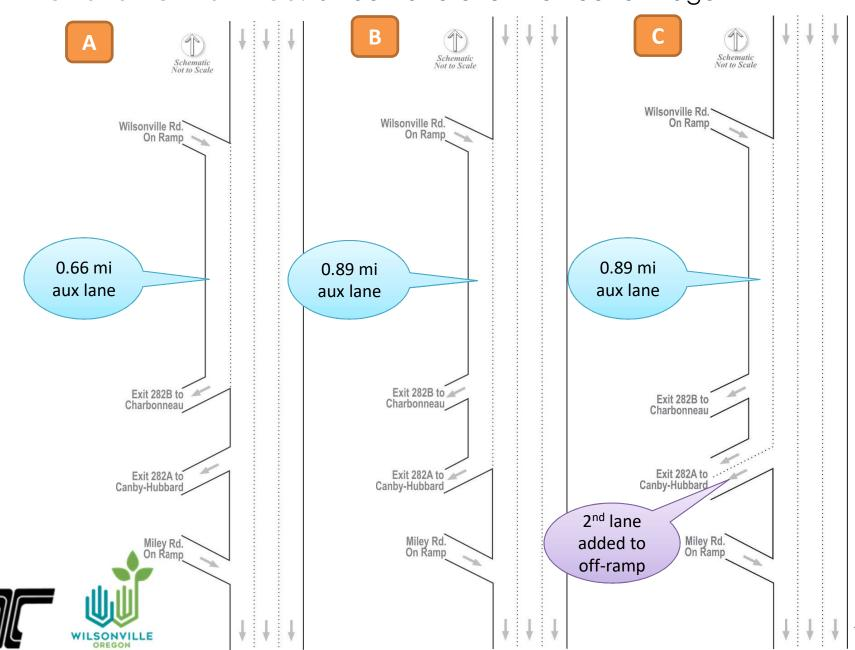
To arrive on time 95% of the time, a driver in the PM peak must plan for this segment to take three times longer than it does in free-flow conditions (when there is no traffic congestion)



#### Future conditions in 2040 (if we do nothing)

SONVILLE OREGON





#### Build alternatives: SB aux lane over the Boone Bridge

#### How do the alternatives perform?

Performance measures (2040 PM peak hour)	Baseline (No Build)	Option A	Option B	Option C
Worst speed observed	22 mph	45 mph	44 mph	52 mph
Performance compared to state benchmark (maximum v/c ratio of 0.99)	1.09	0.95	0.89	0.88
Number of vehicles per lane per mile	79.3	40.2	36.7	35.0
Worst level of service observed (A is great, F is terrible)	F	E	E	D

#### Key findings:

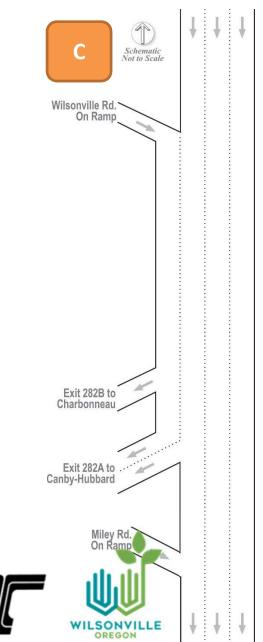
- All three options improve operations
- The longer the ramp-to-ramp lane, the greater the benefits
- The alternatives with less congestion offer greater reliability improvements
- Adding a second exit lane in Option C resolves weaving conflicts



 Project costs and potential for environmental impacts mostly come from making the Boone Bridge wider and more stable (the same in all options)



### **Recommended solution: C**



#### **Reasons for recommendation**

Offers greatest operational benefits to I-5 (speeds stay above 50)

Resolves weaving conflicts in study area

Offers greatest safety benefits

Improves reliability

Allows for uncertainty about future increases in traffic volume

Reduces I-5 congestion impacts to Wilsonville Rd & on-ramp

Minimal cost differences between options (<10%)

Environmental impacts likely to be similar for all three options

## Planning process

www.ci.Wilsonville.or.us/908/Southbound-I-5-Boone-Bridge-Auxiliary-La

October - February	January - May	April - July	
Technical analysis of planning-level benefits & impacts	Gather input & preferences from public & stakeholders	Public comment period, Wilsonville City Council resolution, & OTC	

Yet to be modeled: Can ramp meter flow be increased?





## Public & stakeholder involvement

January – May 2018

Technical advisory committee

1 in-person + 1 online open house



Image source: https://cyclotram.blogspot.com/2008/11/boone-bridge.html



News releases

5 stakeholder group visits

Public hearings at Planning Commission & City Council

Presentations to Washington & Clackamas Co coordinating committees

Presentations to TPAC & OFAC

45-day public comment

# Discussion:

Should we invest in improving I-5's operations in the project area?

Does the solution we've recommended seem like the right one?