APPENDIX G

PARKS POWERPOINT PRINT-OUT



Reflect the Community

Respect the Spirit of the Place



Villebois Parks Master Plan Philosophical Foundations



Sustainability

Reflect the Region & the Site Create a Healthy Lifestyle

Make it Remarkable

Connectivity

Know Your Neighbors

Diversity Connect to the Past

Engage the Senses

Máke it Fun!





Villebois Parks Master Plan



Reference Local Ecosystems





Capture Views

Preserve Existing Trees

Use Local Materials Through Art Forms



Villebois Parks Master Plan Reflect the Region & the Site



Villebois Parks Master Plan Create a Healthy Lifestyle



Design to Reflect the Region

Incorporate Art

Through the Preservation of Resources



Incorporating Native Plants

Performance Venues

Sculpture & Play

Villebois Parks Master Plan Make it Remarkable





Villebois Parks Master Plan Know Your Neighbors





Native American Presence/ Settler History







Building Community

Villebois Parks Master Plan Reflect Our Past





Hospital History


Natural History



Sights







Touch	Taste	Smell





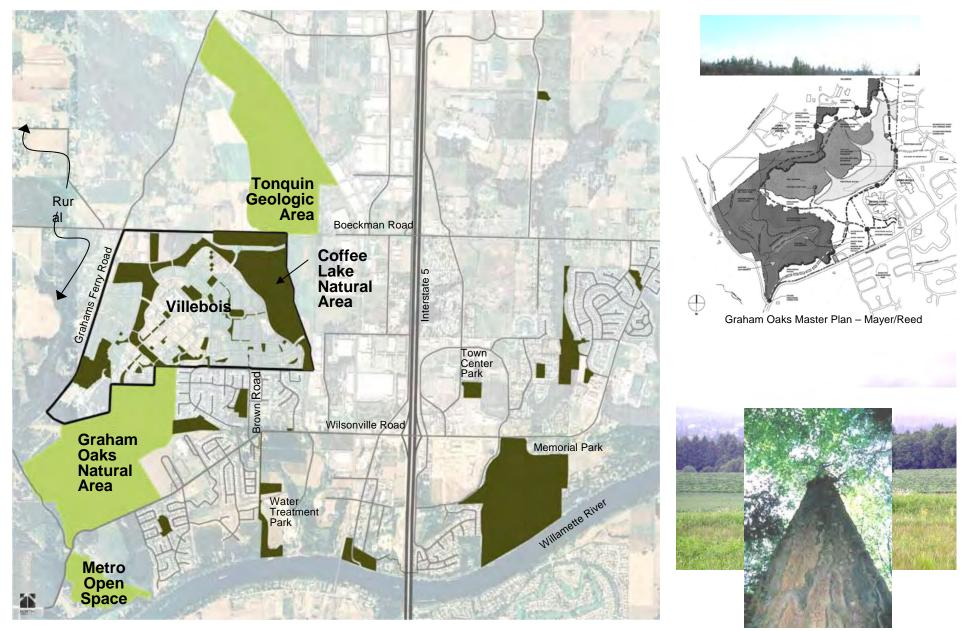






Villebois Parks Master Plan Recreational Opportunities & Experience





Villebois Parks Master Plan Regional Context

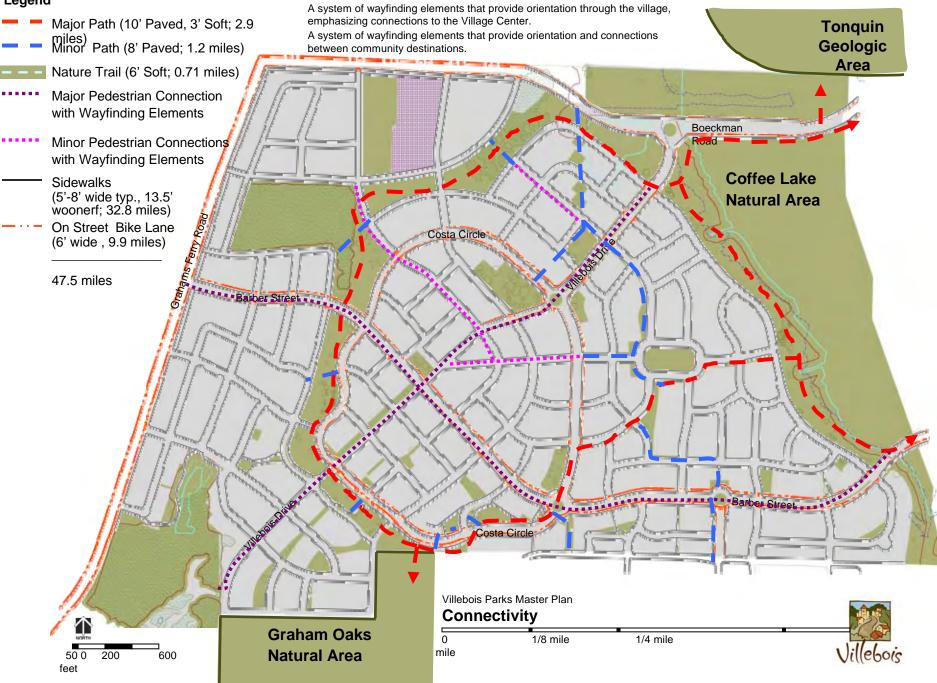
Villebois- compact urban development surrounded by a sea of green.



Parks and Open Space:



Legend







Neighborhood Commons



Lawn Play



Sports Field





Child Play-Structure/Creative



Water Element













Overloo k

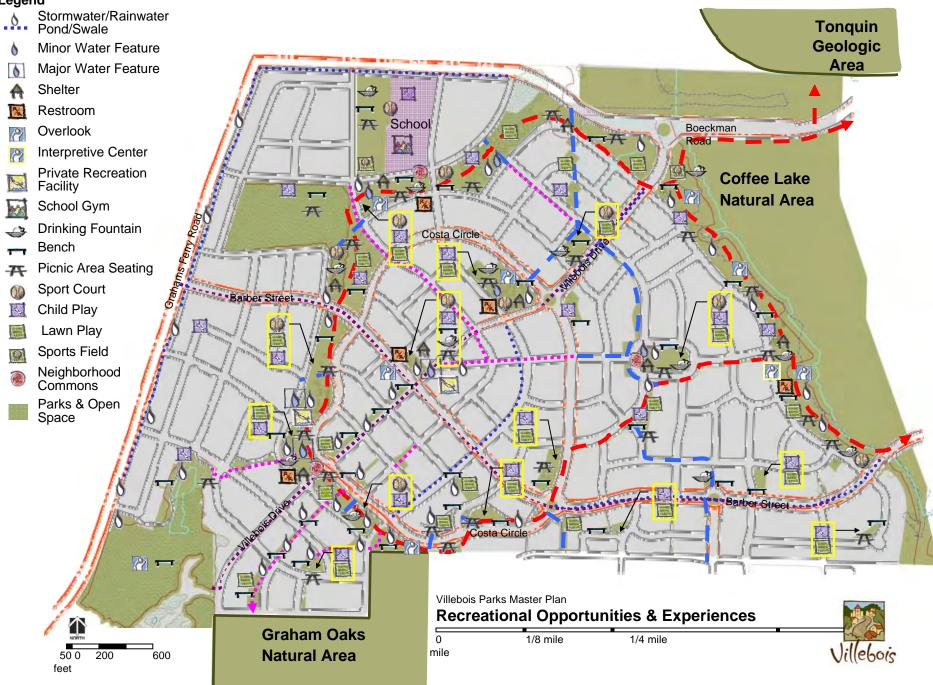
Villebois Parks Master Plan **Recreational Opportunities & Experiences**


Private Recreation Facility - School

Gym –Interpretive Center



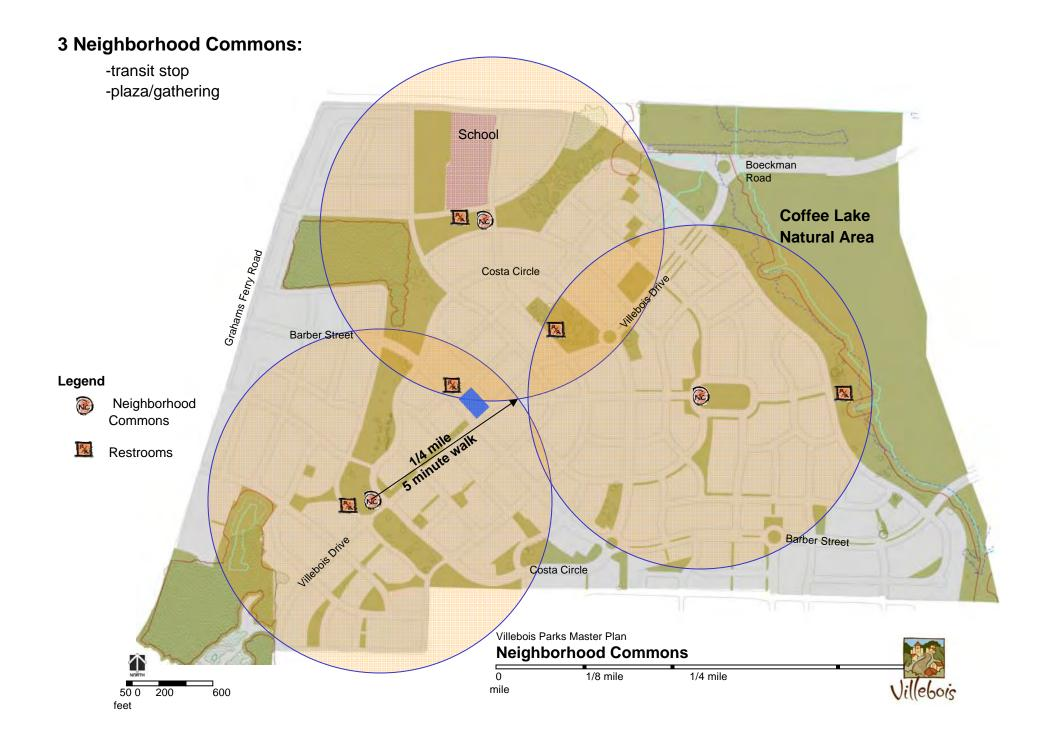
Legend





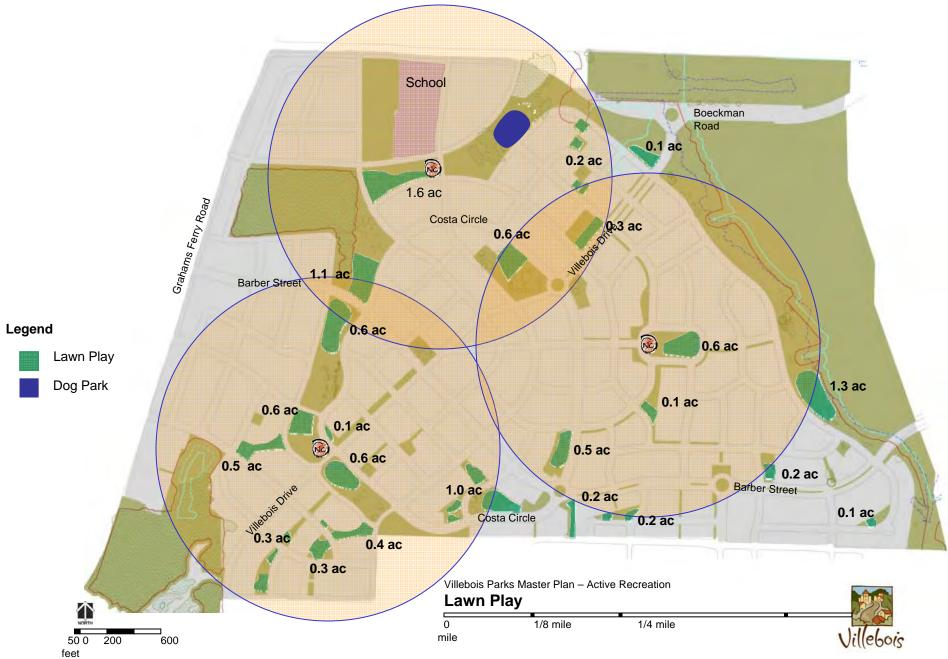








Lawn Play Totals: 10.85 acres











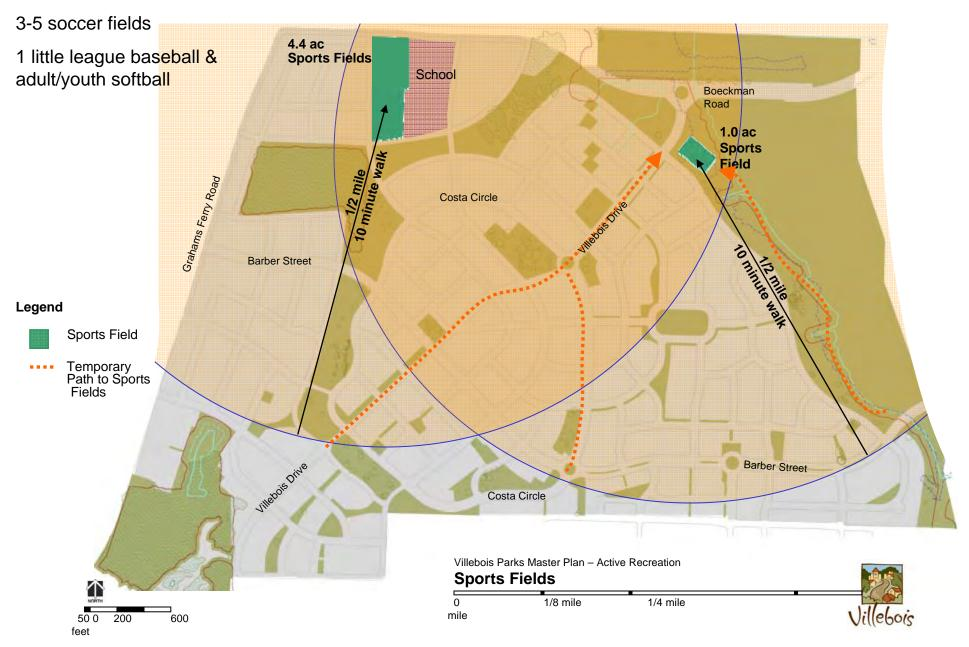
Sports Fields

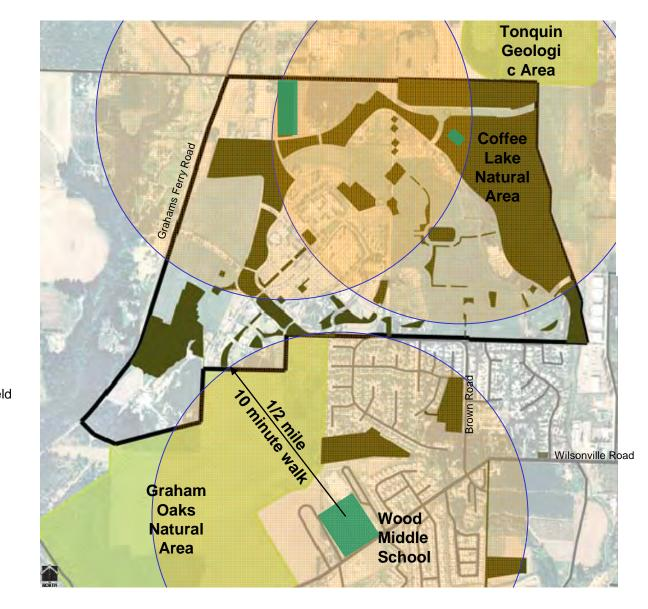


ks Master Plan – Active Sports Fields



Sports Fields Totals: 5.4 acres



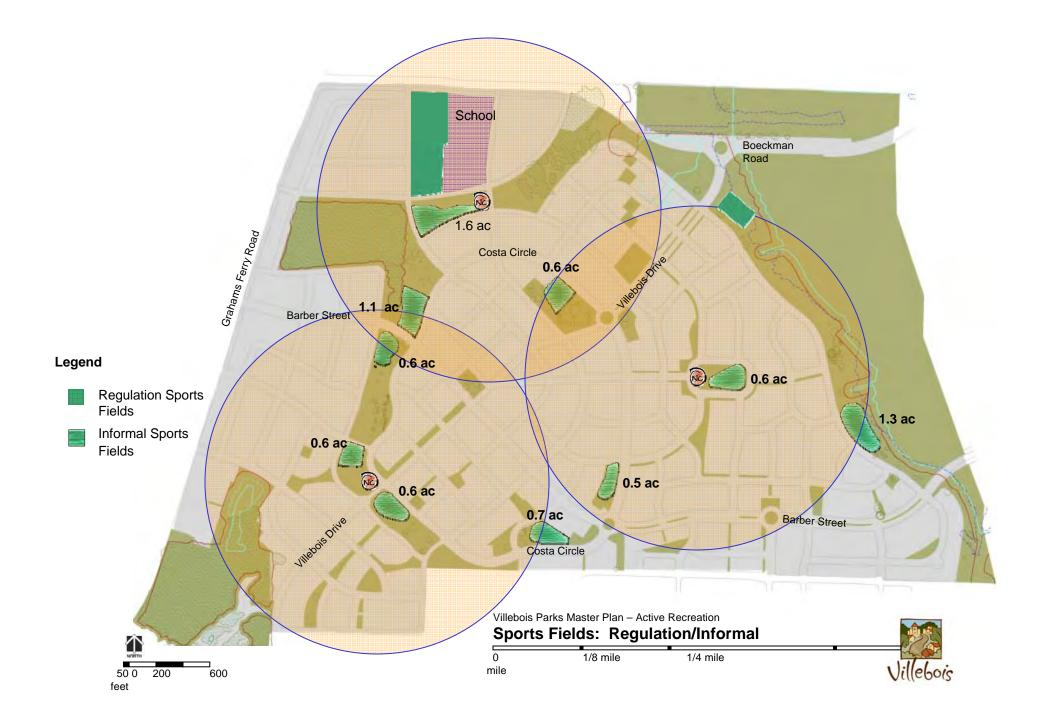


Villebois Parks Master Plan – Active Recreation **Sports Fields**



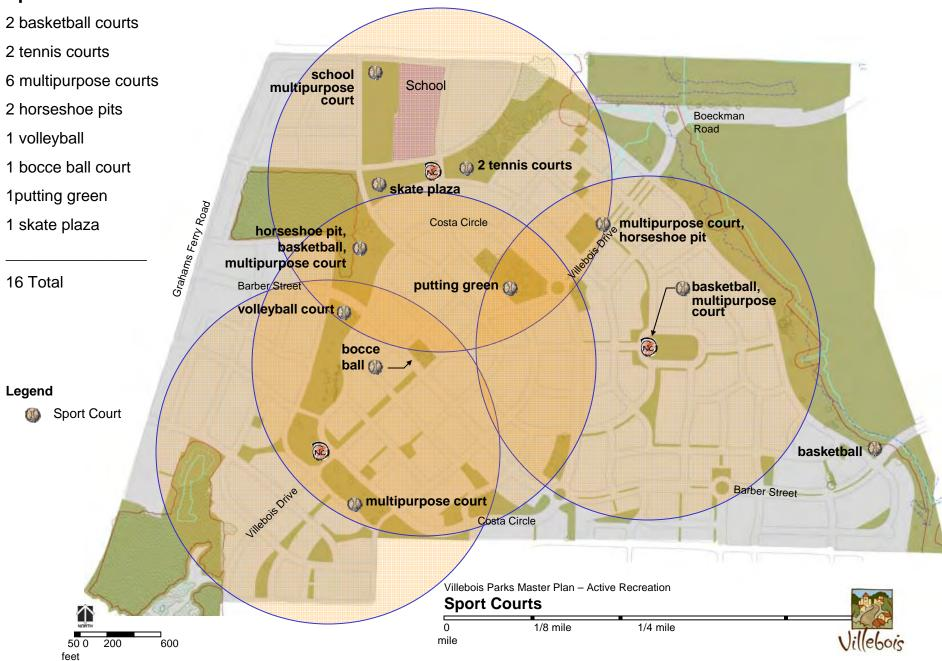
Legend







Sport Courts:





Villebois Parks Master Plan – Active Recreation Child Play

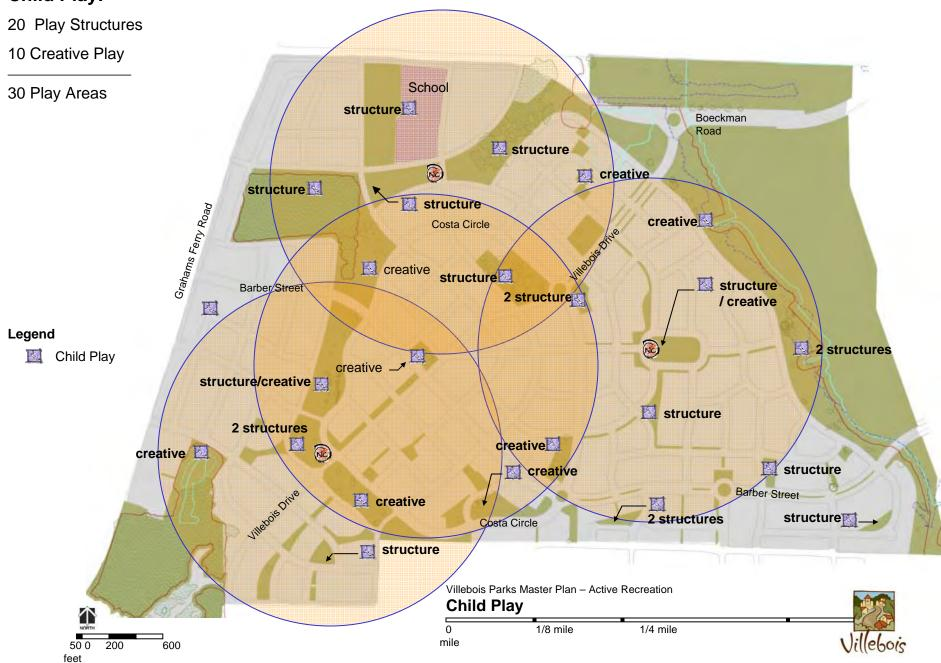




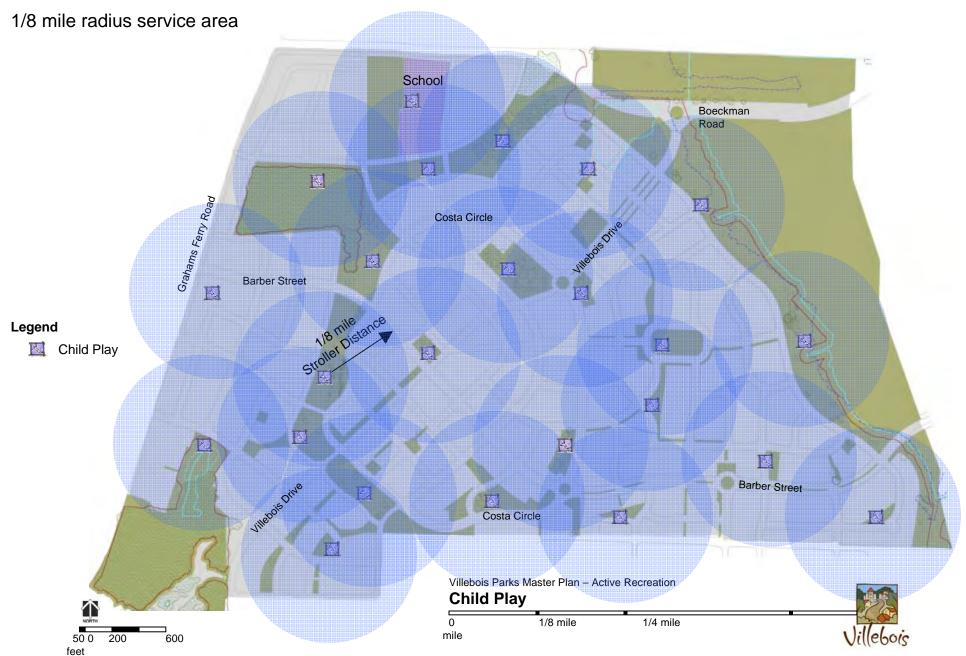





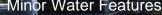
Child Play:



Child Play:













Major Water Featu

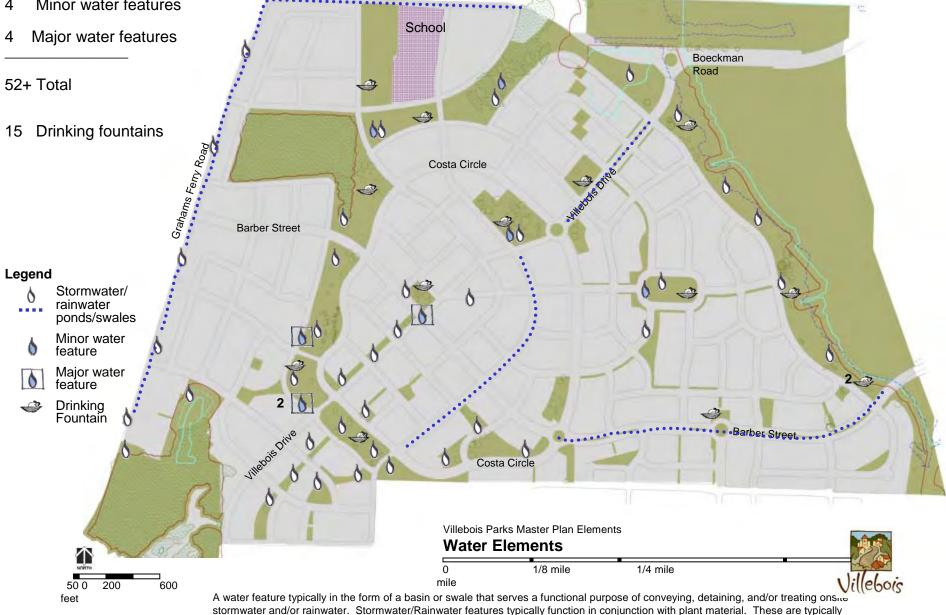
Water Element Totals:

44+ Stormwater/rainwater ponds/swales

Minor water features 4

A water feature in the form of a fountain and/or basin (naturalistic or artificial) with similar qualities to a minor feature. Major water features differ by their larger scale and have water present year-round.

A water feature in the form of a small fountain or sculpted element functioning in an aesthetic and/or interactive form of water play. Minor water features may range from a continuous trickling of water to an intermittent/user generated flow evoking curiosity.



naturalistic water features that blend into the designed landscape and may function as an educational element on water quality.







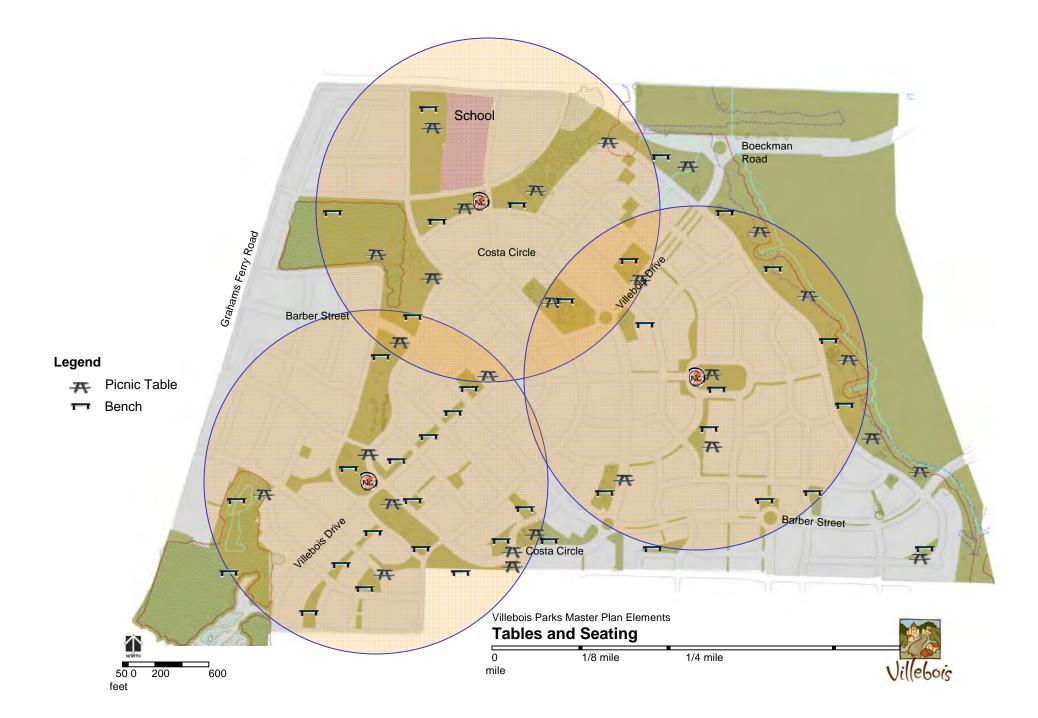
Private Recreation Facility / School Gym / Interpretive Center





2 Private Recreation Facilities -swimming pool -weight room -meeting room School **Indoor School Recreation** -gym Boeckman -meeting room Road **Interpretive Center** ng fountain المريمي -office, kitchen المريمي -observation deck Costa Circle VIIIebois Drive **Barber Street** Legend Interpretive Association N M Center^{*} Recreation Approximately Facility 5,000 s.f. in size 6 School Gym Interpretive Center 2 VIIIebois Drive Barber Street Costa Circle Villebois Parks Master Plan Elements **Private Recreation Facilities** \wedge 0 1/8 mile 1/4 mile 50 0 Villebois mile 200 600 feet











Shelters

Villebois Parks Master Plan Elements Shelters



12 Shelters



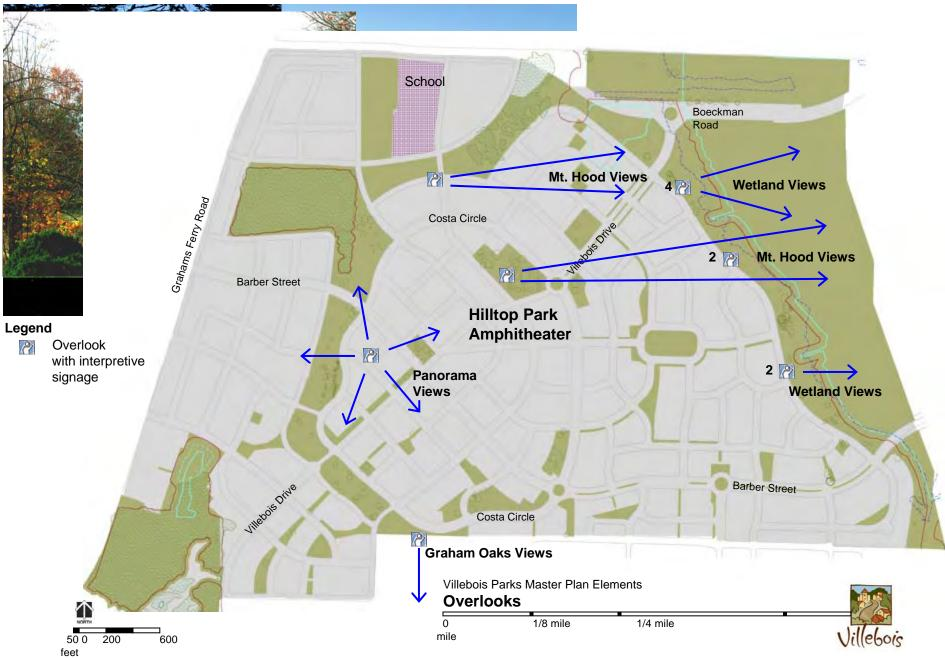




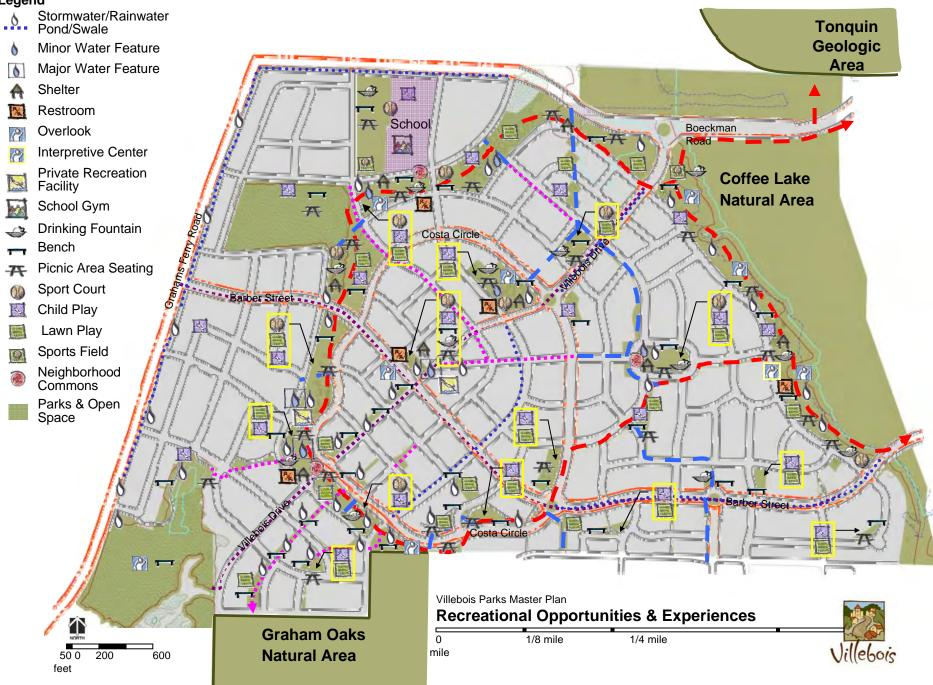
Villebois Parks Master Plan Elements Overlooks



12 Overlook Areas



Legend



Villebois Parks Master Plan Recreational Opportunities and Experiences

